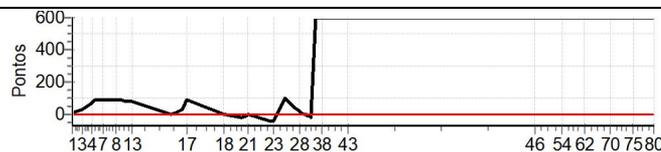




SALVADOR - BA - Mitsubishi MotorSports 2023

Performance Individual

PC	Tp	Trc	DistPC	Ideal	Passagem	Pen	Erro	Pontos	NoPC	AtePC	PC	Tp	Trc	DistPC	Ideal	Passagem	Pen	Erro	Pontos	NoPC	AtePC										
N u m	31	31 / Umberto Romanella / Luciene Brito Santos																													
		Cat / NL / Largada		LIGHT / 31 / 09:01:00																											
		Salvador-BA									L200 TRITON 3.2 DIESEL MT/GL																				
PC	Tp	Trc	DistPC	Ideal	Passagem	Pen	Erro	Pontos	NoPC	AtePC	PC	Tp	Trc	DistPC	Ideal	Passagem	Pen	Erro	Pontos	NoPC	AtePC										
1	Tmp	2	0.217	09:41:28.9	09:41:36.9	0	8s	+8	44 °	37 °	53	Tmp	142	4.786	12:09:23.4	--:--:--	0		+600	72 °	67 °										
2	Tmp	5	0.963	09:43:02.2	09:43:18.1	0	16s	+16	48 °	45 °	54	Tmp	142	5.053	12:09:55.4	--:--:--	0		+600	72 °	67 °										
3	Tmp	7	1.734	09:44:31.6	09:45:04.1	0	33s	+33	54 °	48 °	55	Tmp	143	5.309	12:10:28.0	--:--:--	0		+600	72 °	67 °										
4	Tmp	12	2.764	09:47:10.8	09:48:23.8	0	1m13s	+73	51 °	52 °	56	Tmp	143	5.545	12:10:59.5	--:--:--	0		+600	72 °	67 °										
5	Tmp	14	3.244	09:48:20.3	09:49:46.7	0	1m26s	[+86]	54 °	51 °	57	Tmp	146	0.116	12:12:33.9	--:--:--	0		+600	72 °	67 °										
6	Tmp	16	3.966	09:50:05.0	09:51:33.1	0	1m28s	[+88]	53 °	51 °	58	Tmp	147	0.619	12:13:35.6	--:--:--	0		+600	72 °	67 °										
7	Tmp	18	4.281	09:50:53.5	09:52:21.7	0	1m28s	[+88]	52 °	52 °	59	Tmp	150	0.854	12:14:02.6	--:--:--	0		+600	72 °	67 °										
8	Tmp	21	0.235	09:54:43.1	09:56:14.2	0	1m31s	[+91]	59 °	53 °	60	Tmp	155	1.579	12:15:30.2	--:--:--	0		+600	72 °	67 °										
9	Tmp	21	0.582	09:55:17.8	09:56:42.4	0	1m25s	[+85]	58 °	53 °	61	Tmp	157	1.766	12:15:51.8	--:--:--	0		+600	72 °	67 °										
10	Tmp	25	1.107	09:56:12.7	09:57:37.0	0	1m24s	+84	58 °	54 °	62	Tmp	159	2.216	12:16:54.8	--:--:--	0		+600	72 °	67 °										
11	Tmp	28	1.842	09:57:43.1	09:59:03.5	0	1m20s	+80	55 °	56 °	63	Tmp	161	2.906	12:18:17.5	--:--:--	0		+600	72 °	67 °										
12	Tmp	30	2.073	09:58:14.6	09:59:36.6	0	1m22s	+82	55 °	56 °	64	Tmp	163	3.209	12:18:54.6	--:--:--	0		+600	72 °	67 °										
13	Tmp	34	2.567	09:59:24.4	10:00:38.8	0	1m14s	+74	54 °	56 °	65	Tmp	165	3.658	12:19:45.0	--:--:--	0		+600	72 °	67 °										
14	Tmp	38	0.156	10:11:23.0	10:11:25.0	0	2s	+2	23 °	55 °	66	Tmp	165	4.098	12:20:25.7	--:--:--	0		+600	72 °	67 °										
15	Tmp	38	0.786	10:12:38.6	10:12:47.9	0	9s	+9	36 °	54 °	67	Tmp	169	4.753	12:21:43.2	--:--:--	0		+600	72 °	67 °										
16	Tmp	41	1.717	10:14:39.1	10:15:03.8	0	25s	+25	53 °	53 °	68	Tmp	170	4.982	12:22:04.4	--:--:--	0		+600	72 °	67 °										
17	Tmp	43	2.587	10:16:25.2	10:17:53.0	0	1m28s	[+88]	59 °	53 °	69	Tmp	175	6.038	12:24:01.2	--:--:--	0		+600	72 °	67 °										
18	Tmp	45	0.304	10:27:32.8	10:27:35.1	0	2s	+2	23 °	52 °	70	Tmp	175	6.412	12:24:42.0	--:--:--	0		+600	72 °	68 °										
19	Tmp	50	1.496	10:32:45.2	10:32:22.0	0	23s	-23	48 °	52 °	71	Tmp	182	0.487	12:28:19.5	--:--:--	0		+600	72 °	68 °										
20	Tmp	52	1.919	10:34:15.3	10:34:08.3	0	7s	-7	28 °	52 °	72	Tmp	185	0.853	12:29:17.9	--:--:--	0		+600	72 °	68 °										
21	Tmp	53	2.144	10:34:47.0	10:34:49.9	0	3s	+3	25 °	52 °	73	Tmp	187	1.242	12:30:13.6	--:--:--	0		+600	72 °	68 °										
22	Tmp	57	0.541	10:41:20.1	10:40:39.3	0	41s	-41	58 °	51 °	74	Tmp	189	1.515	12:30:55.8	--:--:--	0		+600	72 °	68 °										
23	Tmp	59	1.174	10:42:39.3	10:41:57.1	0	42s	-42	55 °	52 °	75	Tmp	190	1.841	12:31:41.2	--:--:--	0		+600	72 °	68 °										
24	Tmp	65	2.453	10:45:53.2	10:47:33.5	0	1m40s	[+100]	60 °	52 °	76	Tmp	192	2.080	12:32:19.1	--:--:--	0		+600	72 °	68 °										
25	Tmp	66	2.685	10:46:31.0	10:48:04.1	0	1m33s	[+93]	60 °	54 °	77	Tmp	196	2.663	12:33:55.8	--:--:--	0		+600	72 °	68 °										
26	Tmp	69	3.056	10:47:37.6	10:48:47.2	0	1m10s	+70	59 °	53 °	78	Tmp	199	3.567	12:35:38.9	--:--:--	0		+600	72 °	68 °										
27	Tmp	71	3.495	10:49:06.8	10:49:49.5	0	43s	+43	52 °	53 °	79	Tmp	200	4.453	12:37:00.1	--:--:--	0		+600	72 °	68 °										
28	Tmp	73	3.987	10:50:23.3	10:50:42.7	0	19s	+19	46 °	52 °	80	Tmp	203	4.998	12:38:01.1	--:--:--	0		+600	72 °	68 °										
29	Tmp	74	4.168	10:50:45.1	10:50:56.5	0	11s	+11	39 °	52 °	<table border="1"> <tr> <td>Num</td><td>31</td><td>Pen</td><td>0</td><td>PCZ</td><td>1</td><td>Total PP</td><td>28392</td><td>Col. Final</td><td>68°</td> </tr> </table>											Num	31	Pen	0	PCZ	1	Total PP	28392	Col. Final	68°
Num	31	Pen	0	PCZ	1	Total PP	28392	Col. Final	68°																						
30	Tmp	77	4.548	10:51:58.7	10:51:58.7	0	0s	0	3 °	52 °																					
31	Tmp	79	4.708	10:52:18.9	10:52:20.3	0	1s	+1	7 °	52 °																					
32	Tmp	81	4.896	10:52:56.4	10:52:49.0	0	7s	-7	18 °	51 °																					
33	Tmp	83	5.053	10:53:29.0	10:53:13.0	0	16s	-16	30 °	50 °																					
34	Tmp	83	5.190	10:53:49.5	10:53:28.6	0	21s	-21	30 °	50 °																					
35	Tmp	84	5.702	10:55:15.1	--:--:--	0		+600	72 °	51 °																					
36	Tmp	85	5.858	10:55:43.8	--:--:--	0		+600	72 °	52 °																					
37	Tmp	88	6.144	10:56:36.7	--:--:--	0		+600	72 °	55 °																					
38	Tmp	91	6.398	10:57:25.0	--:--:--	0		+600	72 °	56 °																					
39	Tmp	93	7.064	10:58:46.1	--:--:--	0		+600	72 °	57 °																					
40	Tmp	96	7.692	11:00:19.5	--:--:--	0		+600	72 °	57 °																					
41	Tmp	103	8.434	11:02:19.7	--:--:--	0		+600	72 °	60 °																					
42	Tmp	111	9.126	11:04:54.3	--:--:--	0		+600	72 °	60 °																					
43	Tmp	112	9.264	11:05:13.9	--:--:--	0		+600	72 °	60 °																					
44	Tmp	118	0.839	11:59:52.0	--:--:--	0		+600	72 °	61 °																					
45	Tmp	120	1.694	12:01:29.9	--:--:--	0		+600	72 °	63 °																					
46	Tmp	122	1.963	12:02:02.9	--:--:--	0		+600	72 °	64 °																					
47	Tmp	128	2.652	12:04:35.2	--:--:--	0		+600	72 °	64 °																					
48	Tmp	129	2.965	12:05:09.5	--:--:--	0		+600	72 °	64 °																					
49	Tmp	132	3.477	12:06:12.5	--:--:--	0		+600	72 °	64 °																					
50	Tmp	134	3.736	12:06:43.8	--:--:--	0		+600	72 °	66 °																					
51	Tmp	136	3.965	12:07:17.3	--:--:--	0		+600	72 °	67 °																					
52	Tmp	137	4.163	12:07:44.9	--:--:--	0		+600	72 °	67 °																					





SALVADOR - BA - Mitsubishi MotorSports 2023

Performance Individual

PC	Tp	Trc	DistPC	Ideal	Passagem	Pen	Erro	Pontos	NoPC	AtePC
N u m	32	32 / Marcos Cohen Rodrigues / Antonio Alves Franco Junior								
		Cat / NL / Largada		LIGHT / 32 / 09:02:00						
		Salvador-BA				L200 TRITON SPORT GLX 2.4 D 4X4				
PC	Tp	Trc	DistPC	Ideal	Passagem	Pen	Erro	Pontos	NoPC	AtePC
1	Tmp	2	0.217	09:42:28.9	09:43:43.2	0	1m14s	+74	68°	58°
2	Tmp	5	0.963	09:44:02.2	09:45:06.4	0	1m04s	+64	62°	68°
3	Tmp	7	1.734	09:45:31.6	09:46:33.0	0	1m01s	+61	60°	64°
4	Tmp	12	2.764	09:48:10.8	09:49:29.1	0	1m18s	+78	53°	63°
5	Tmp	14	3.244	09:49:20.3	09:50:33.5	0	1m13s	+73	50°	61°
6	Tmp	16	3.966	09:51:05.0	09:52:18.1	0	1m13s	+73	50°	59°
7	Tmp	18	4.281	09:51:53.5	09:53:07.8	0	1m14s	+74	48°	58°
8	Tmp	21	0.235	09:55:43.1	09:57:19.4	0	1m36s	+96	60°	58°
9	Tmp	21	0.582	09:56:17.8	09:58:01.0	0	1m43s	+103	60°	59°
10	Tmp	25	1.107	09:57:12.7	09:59:16.9	0	2m04s	+124	61°	60°
11	Tmp	28	1.842	09:58:43.1	10:00:47.2	0	2m04s	+124	59°	59°
12	Tmp	30	2.073	09:59:14.6	10:01:20.0	0	2m05s	+125	58°	59°
13	Tmp	34	2.567	10:00:24.4	10:02:26.3	0	2m02s	+122	57°	59°
14	Tmp	38	0.156	10:12:23.0	10:13:30.2	0	1m07s	+67	58°	58°
15	Tmp	38	0.786	10:13:38.6	10:14:41.6	0	1m03s	+63	58°	58°
16	Tmp	41	1.717	10:15:39.1	10:16:48.9	0	1m10s	+70	57°	58°
17	Tmp	43	2.587	10:17:25.2	10:18:51.3	0	1m26s	+86	58°	58°
18	Tmp	45	0.304	10:28:32.8	10:27:53.2	0	40s	-40	57°	58°
19	Tmp	50	1.496	10:33:45.2	10:32:37.5	0	1m08s	-68	60°	57°
20	Tmp	52	1.919	10:35:15.3	10:34:20.7	0	55s	-55	59°	56°
21	Tmp	53	2.144	10:35:47.0	10:34:57.2	0	50s	-50	58°	57°
22	Tmp	57	0.541	10:42:20.1	10:40:59.9	0	1m20s	-80	59°	58°
23	Tmp	59	1.174	10:43:39.3	10:42:26.1	0	1m13s	-73	58°	57°
24	Tmp	65	2.453	10:46:53.2	10:45:34.3	0	1m19s	-79	59°	57°
25	Tmp	66	2.685	10:47:31.0	10:46:10.9	0	1m20s	-80	59°	57°
26	Tmp	69	3.056	10:48:37.6	10:47:22.1	0	1m16s	-76	60°	57°
27	Tmp	71	3.495	10:50:06.8	10:48:52.9	0	1m14s	-74	56°	56°
28	Tmp	73	3.987	10:51:23.3	10:50:14.5	0	1m09s	-69	55°	55°
29	Tmp	74	4.168	10:51:45.1	10:50:38.6	0	1m07s	-67	54°	55°
30	Tmp	77	4.548	10:52:58.7	10:51:57.3	0	1m01s	-61	56°	56°
31	Tmp	79	4.708	10:53:18.9	10:52:23.9	0	55s	-55	52°	55°
32	Tmp	81	4.896	10:53:56.4	10:53:05.7	0	51s	-51	44°	55°
33	Tmp	83	5.053	10:54:29.0	10:53:30.0	0	59s	-59	44°	55°
34	Tmp	83	5.190	10:54:49.5	10:53:49.5	0	1m00s	-60	44°	52°
35	Tmp	84	5.702	10:56:15.1	10:55:08.1	0	1m07s	-67	42°	52°
36	Tmp	85	5.858	10:56:43.8	10:55:33.4	0	1m10s	-70	41°	51°
37	Tmp	88	6.144	10:57:36.7	10:56:24.3	0	1m12s	-72	43°	51°
38	Tmp	91	6.398	10:58:25.0	10:57:05.4	0	1m20s	-80	47°	51°
39	Tmp	93	7.064	10:59:46.1	10:58:42.3	0	1m04s	-64	46°	51°
40	Tmp	96	7.692	11:01:19.5	11:00:24.3	0	55s	-55	45°	49°
41	Tmp	103	8.434	11:03:19.7	11:02:20.2	0	1m00s	-60	45°	50°
42	Tmp	111	9.126	11:05:54.3	11:05:42.5	0	12s	-12	29°	50°
43	Tmp	112	9.264	11:06:13.9	11:06:12.2	0	2s	-2	13°	50°
44	Tmp	118	0.839	12:00:52.0	11:56:52.2	0	4m00s	-240	63°	50°
45	Tmp	120	1.694	12:02:29.9	11:58:54.3	0	3m36s	-216	62°	50°
46	Tmp	122	1.963	12:03:02.9	11:59:32.5	0	3m30s	-210	61°	50°
47	Tmp	128	2.652	12:05:35.2	--:--:--	0		+600	71°	53°
48	Tmp	129	2.965	12:06:09.5	--:--:--	0		+600	71°	54°
49	Tmp	132	3.477	12:07:12.5	--:--:--	0		+600	71°	55°
50	Tmp	134	3.736	12:07:43.8	12:09:00.4	0	1m17s	+77	55°	55°
51	Tmp	136	3.965	12:08:17.3	12:09:34.6	0	1m17s	+77	52°	56°
52	Tmp	137	4.163	12:08:44.9	12:10:02.6	0	1m18s	+78	53°	56°

PC	Tp	Trc	DistPC	Ideal	Passagem	Pen	Erro	Pontos	NoPC	AtePC
53	Tmp	142	4.786	12:10:23.4	12:12:53.8	0	2m30s	+150	58°	55°
54	Tmp	142	5.053	12:10:55.4	12:13:22.5	0	2m27s	+147	58°	55°
55	Tmp	143	5.309	12:11:28.0	12:13:51.9	0	2m24s	+144	58°	55°
56	Tmp	143	5.545	12:11:59.5	12:14:21.7	0	2m22s	+142	58°	55°
57	Tmp	146	0.116	12:13:33.9	--:--:--	0		+600	71°	55°
58	Tmp	147	0.619	12:14:35.6	12:26:09.0	0	11m33s	[+600]	71°	54°
59	Tmp	150	0.854	12:15:02.6	12:26:47.8	0	11m45s	[+600]	71°	53°
60	Tmp	155	1.579	12:16:30.2	12:28:00.7	0	11m31s	[+600]	71°	54°
61	Tmp	157	1.766	12:16:51.8	12:28:21.0	0	11m29s	[+600]	71°	56°
62	Tmp	159	2.216	12:17:54.8	12:29:19.0	0	11m24s	[+600]	71°	56°
63	Tmp	161	2.906	12:19:17.5	12:30:47.8	0	11m30s	[+600]	71°	56°
64	Tmp	163	3.209	12:19:54.6	12:31:20.1	0	11m26s	[+600]	71°	56°
65	Tmp	165	3.658	12:20:45.0	12:32:10.9	0	11m26s	[+600]	71°	56°
66	Tmp	165	4.098	12:21:25.7	12:32:54.4	0	11m29s	+600	71°	58°
67	Tmp	169	4.753	12:22:43.2	12:34:10.9	0	11m28s	+600	71°	58°
68	Tmp	170	4.982	12:23:04.4	12:34:36.8	0	11m32s	+600	71°	60°
69	Tmp	175	6.038	12:25:01.2	12:37:24.8	0	12m24s	+600	71°	60°
70	Tmp	175	6.412	12:25:42.0	12:38:04.7	0	12m23s	+600	71°	61°
71	Tmp	182	0.487	12:29:19.5	12:40:39.6	0	11m20s	+600	71°	61°
72	Tmp	185	0.853	12:30:17.9	12:41:39.2	0	11m21s	+600	71°	62°
73	Tmp	187	1.242	12:31:13.6	12:42:54.1	0	11m41s	+600	71°	62°
74	Tmp	189	1.515	12:31:55.8	12:43:39.5	0	11m44s	+600	71°	62°
75	Tmp	190	1.841	12:32:41.2	12:44:22.3	0	11m41s	+600	71°	62°
76	Tmp	192	2.080	12:33:19.1	12:44:58.2	0	11m39s	+600	71°	63°
77	Tmp	196	2.663	12:34:55.8	12:46:30.8	0	11m35s	+600	71°	63°
78	Tmp	199	3.567	12:36:38.9	12:48:40.0	0	12m01s	+600	71°	63°
79	Tmp	200	4.453	12:38:00.1	12:50:13.5	0	12m13s	+600	71°	64°
80	Tmp	203	4.998	12:39:01.1	12:51:14.6	0	12m14s	+600	71°	64°

Num 32 Pen 0 PCZ 0 Total PP 15937 Col. Final 64°





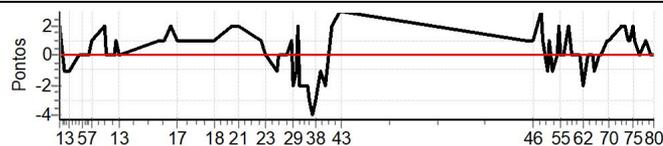
SALVADOR - BA - Mitsubishi MotorSports 2023

Performance Individual

PC	Tp	Trc	DistPC	Ideal	Passagem	Pen	Erro	Pontos	NoPC	AtePC
N u m	33	33 / Lucas Cunha Andrade / Yann Haynner Almeida de Jesus								
		Cat / NL / Largada		LIGHT / 33 / 09:03:00						
		Salvador-BA				PAJERO TR4 FLEX 2.0 4X4 AT				
PC	Tp	Trc	DistPC	Ideal	Passagem	Pen	Erro	Pontos	NoPC	AtePC
1	Tmp	2	0.217	09:43:28.9	09:43:31.0	0	2s	[+2]	14 °	11 °
2	Tmp	5	0.963	09:45:02.2	09:45:01.7	0	1s	-1	17 °	13 °
3	Tmp	7	1.734	09:46:31.6	09:46:30.6	0	1s	-1	20 °	14 °
4	Tmp	12	2.764	09:49:10.8	09:49:11.0	0	0s	0	5 °	6 °
5	Tmp	14	3.244	09:50:20.3	09:50:20.5	0	0s	0	9 °	4 °
6	Tmp	16	3.966	09:52:05.0	09:52:05.2	0	0s	0	5 °	4 °
7	Tmp	18	4.281	09:52:53.5	09:52:54.3	0	1s	+1	14 °	4 °
8	Tmp	21	0.235	09:56:43.1	09:56:44.8	0	2s	[+2]	17 °	5 °
9	Tmp	21	0.582	09:57:17.8	09:57:18.2	0	0s	0	14 °	4 °
10	Tmp	25	1.107	09:58:12.7	09:58:13.1	0	0s	0	10 °	4 °
11	Tmp	28	1.842	09:59:43.1	09:59:43.4	0	0s	0	6 °	1 °
12	Tmp	30	2.073	10:00:14.6	10:00:15.8	0	1s	+1	12 °	1 °
13	Tmp	34	2.567	10:01:24.4	10:01:24.2	0	0s	0	4 °	1 °
14	Tmp	38	0.156	10:13:23.0	10:13:24.1	0	1s	+1	18 °	1 °
15	Tmp	38	0.786	10:14:38.6	10:14:39.8	0	1s	+1	16 °	2 °
16	Tmp	41	1.717	10:16:39.1	10:16:40.9	0	2s	[+2]	24 °	2 °
17	Tmp	43	2.587	10:18:25.2	10:18:26.4	0	1s	+1	17 °	2 °
18	Tmp	45	0.304	10:29:32.8	10:29:33.8	0	1s	+1	17 °	2 °
19	Tmp	50	1.496	10:34:45.2	10:34:47.3	0	2s	[+2]	13 °	3 °
20	Tmp	52	1.919	10:36:15.3	10:36:17.7	0	2s	[+2]	19 °	3 °
21	Tmp	53	2.144	10:36:47.0	10:36:48.8	0	2s	+2	17 °	3 °
22	Tmp	57	0.541	10:43:20.1	10:43:21.4	0	1s	+1	21 °	3 °
23	Tmp	59	1.174	10:44:39.3	10:44:39.7	0	0s	0	12 °	1 °
24	Tmp	65	2.453	10:47:53.2	10:47:51.8	0	1s	-1	12 °	1 °
25	Tmp	66	2.685	10:48:31.0	10:48:31.1	0	0s	0	6 °	1 °
26	Tmp	69	3.056	10:49:37.6	10:49:38.0	0	0s	0	7 °	1 °
27	Tmp	71	3.495	10:51:06.8	10:51:06.6	0	0s	0	5 °	1 °
28	Tmp	73	3.987	10:52:23.3	10:52:23.8	0	1s	+1	10 °	1 °
29	Tmp	74	4.168	10:52:45.1	10:52:43.1	0	2s	-2	19 °	1 °
30	Tmp	77	4.548	10:53:58.7	10:53:58.1	0	1s	-1	7 °	1 °
31	Tmp	79	4.708	10:54:18.9	10:54:21.1	0	2s	+2	12 °	1 °
32	Tmp	81	4.896	10:54:56.4	10:54:54.7	0	2s	-2	11 °	1 °
33	Tmp	83	5.053	10:55:29.0	10:55:26.8	0	2s	-2	13 °	1 °
34	Tmp	83	5.190	10:55:49.5	10:55:47.9	0	2s	-2	13 °	2 °
35	Tmp	84	5.702	10:57:15.1	10:57:12.8	0	2s	-2	12 °	2 °
36	Tmp	85	5.858	10:57:43.8	10:57:41.0	0	3s	-3	19 °	2 °
37	Tmp	88	6.144	10:58:36.7	10:58:33.0	0	4s	-4	24 °	2 °
38	Tmp	91	6.398	10:59:25.0	10:59:22.4	0	3s	-3	18 °	3 °
39	Tmp	93	7.064	11:00:46.1	11:00:45.3	0	1s	-1	19 °	3 °
40	Tmp	96	7.692	11:02:19.5	11:02:17.7	0	2s	-2	22 °	3 °
41	Tmp	103	8.434	11:04:19.7	11:04:22.1	0	2s	+2	18 °	3 °
42	Tmp	111	9.126	11:06:54.3	11:06:57.1	0	3s	[+3]	15 °	3 °
43	Tmp	112	9.264	11:07:13.9	11:07:16.5	0	3s	[+3]	16 °	4 °
44	Tmp	118	0.839	12:01:52.0	12:01:53.2	0	1s	+1	9 °	4 °
45	Tmp	120	1.694	12:03:29.9	12:03:31.1	0	1s	+1	11 °	3 °
46	Tmp	122	1.963	12:04:02.9	12:04:03.6	0	1s	+1	12 °	3 °
47	Tmp	128	2.652	12:06:35.2	12:06:37.8	0	3s	[+3]	16 °	3 °
48	Tmp	129	2.965	12:07:09.5	12:07:10.3	0	1s	+1	12 °	3 °
49	Tmp	132	3.477	12:08:12.5	12:08:11.8	0	1s	-1	7 °	3 °
50	Tmp	134	3.736	12:08:43.8	12:08:45.1	0	1s	+1	10 °	3 °
51	Tmp	136	3.965	12:09:17.3	12:09:17.6	0	0s	0	5 °	3 °
52	Tmp	137	4.163	12:09:44.9	12:09:43.7	0	1s	-1	6 °	2 °

PC	Tp	Trc	DistPC	Ideal	Passagem	Pen	Erro	Pontos	NoPC	AtePC
53	Tmp	142	4.786	12:11:23.4	12:11:23.4	0	0s	0	5 °	2 °
54	Tmp	142	5.053	12:11:55.4	12:11:57.2	0	2s	+2	19 °	2 °
55	Tmp	143	5.309	12:12:28.0	12:12:28.0	0	0s	0	5 °	2 °
56	Tmp	143	5.545	12:12:59.5	12:12:59.3	0	0s	0	4 °	2 °
57	Tmp	146	0.116	12:14:33.9	12:14:35.8	0	2s	+2	12 °	2 °
58	Tmp	147	0.619	12:15:35.6	12:15:36.0	0	0s	0	7 °	2 °
59	Tmp	150	0.854	12:16:02.6	12:16:03.0	0	0s	0	9 °	2 °
60	Tmp	155	1.579	12:17:30.2	12:17:30.0	0	0s	0	9 °	2 °
61	Tmp	157	1.766	12:17:51.8	12:17:51.8	0	0s	0	6 °	2 °
62	Tmp	159	2.216	12:18:54.8	12:18:53.3	0	2s	-2	20 °	2 °
63	Tmp	161	2.906	12:20:17.5	12:20:17.2	0	0s	0	11 °	2 °
64	Tmp	163	3.209	12:20:54.6	12:20:54.8	0	0s	0	7 °	2 °
65	Tmp	165	3.658	12:21:45.0	12:21:45.1	0	0s	0	6 °	2 °
66	Tmp	165	4.098	12:22:25.7	12:22:25.2	0	1s	-1	20 °	2 °
67	Tmp	169	4.753	12:23:43.2	12:23:43.6	0	0s	0	6 °	2 °
68	Tmp	170	4.982	12:24:04.4	12:24:04.7	0	0s	0	6 °	2 °
69	Tmp	175	6.038	12:26:01.2	12:26:02.5	0	1s	+1	22 °	2 °
70	Tmp	175	6.412	12:26:42.0	12:26:42.8	0	1s	+1	14 °	2 °
71	Tmp	182	0.487	12:30:19.5	12:30:21.1	0	2s	+2	11 °	2 °
72	Tmp	185	0.853	12:31:17.9	12:31:20.3	0	2s	+2	13 °	2 °
73	Tmp	187	1.242	12:32:13.6	12:32:14.9	0	1s	+1	6 °	2 °
74	Tmp	189	1.515	12:32:55.8	12:32:57.2	0	1s	+1	18 °	2 °
75	Tmp	190	1.841	12:33:41.2	12:33:42.9	0	2s	+2	23 °	2 °
76	Tmp	192	2.080	12:34:19.1	12:34:20.3	0	1s	+1	13 °	2 °
77	Tmp	196	2.663	12:35:55.8	12:35:56.0	0	0s	0	2 °	2 °
78	Tmp	199	3.567	12:37:38.9	12:37:39.7	0	1s	+1	7 °	2 °
79	Tmp	200	4.453	12:39:00.1	12:39:00.2	0	0s	0	5 °	2 °
80	Tmp	203	4.998	12:40:01.1	12:40:01.2	0	0s	0	6 °	2 °

Num	33	Pen	0	PCZ	27	Total PP	67	Col. Final	2°
-----	----	-----	---	-----	----	----------	----	------------	----





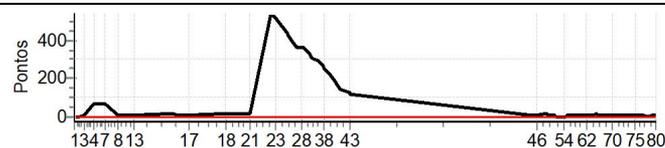
SALVADOR - BA - Mitsubishi MotorSports 2023

Performance Individual

PC	Tp	Trc	DistPC	Ideal	Passagem	Pen	Erro	Pontos	NoPC	AtePC
N u m	34	34 / Fabio Borges Pertile / Fernanda Satyro Santos								
		Cat / NL / Largada		LIGHT / 34 / 09:04:00						
		Salvador-BA				PAJERO TR4 FLEX 2.0 4X4 MT 5P				
PC	Tp	Trc	DistPC	Ideal	Passagem	Pen	Erro	Pontos	NoPC	AtePC
1	Tmp	2	0.217	09:44:28.9	09:44:29.0	0	0s	0	5°	5°
2	Tmp	5	0.963	09:46:02.2	09:46:00.6	0	2s	-2	25°	19°
3	Tmp	7	1.734	09:47:31.6	09:47:36.4	0	5s	+5	33°	15°
4	Tmp	12	2.764	09:50:10.8	09:51:13.5	0	1m03s	+63	49°	22°
5	Tmp	14	3.244	09:51:20.3	09:52:23.7	0	1m03s	+63	49°	44°
6	Tmp	16	3.966	09:53:05.0	09:54:08.7	0	1m04s	+64	49°	47°
7	Tmp	18	4.281	09:53:53.5	09:54:57.1	0	1m04s	+64	47°	47°
8	Tmp	21	0.235	09:57:43.1	09:57:46.7	0	4s	+4	23°	46°
9	Tmp	21	0.582	09:58:17.8	09:58:21.2	0	3s	+3	30°	41°
10	Tmp	25	1.107	09:59:12.7	09:59:19.1	0	6s	+6	36°	40°
11	Tmp	28	1.842	10:00:43.1	10:00:48.4	0	5s	+5	35°	38°
12	Tmp	30	2.073	10:01:14.6	10:01:21.8	0	7s	+7	37°	36°
13	Tmp	34	2.567	10:02:24.4	10:02:30.8	0	6s	+6	36°	36°
14	Tmp	38	0.156	10:14:23.0	10:14:36.7	0	14s	+14	40°	37°
15	Tmp	38	0.786	10:15:38.6	10:15:44.9	0	6s	+6	34°	37°
16	Tmp	41	1.717	10:17:39.1	10:17:44.8	0	6s	+6	36°	38°
17	Tmp	43	2.587	10:19:25.2	10:19:32.0	0	7s	+7	36°	38°
18	Tmp	45	0.304	10:30:32.8	10:30:48.1	0	15s	+15	46°	38°
19	Tmp	50	1.496	10:35:45.2	10:36:01.8	0	17s	+17	43°	38°
20	Tmp	52	1.919	10:37:15.3	10:37:28.7	0	13s	+13	37°	38°
21	Tmp	53	2.144	10:37:47.0	10:37:59.3	0	12s	+12	38°	36°
22	Tmp	57	0.541	10:44:20.1	10:53:29.4	0	9m09s	[+549]	69°	39°
23	Tmp	59	1.174	10:45:39.3	10:54:19.9	0	8m41s	[+521]	68°	39°
24	Tmp	65	2.453	10:48:53.2	10:56:20.3	0	7m27s	[+447]	68°	43°
25	Tmp	66	2.685	10:49:31.0	10:56:42.3	0	7m11s	[+431]	68°	49°
26	Tmp	69	3.056	10:50:37.6	10:57:21.0	0	6m43s	[+403]	67°	54°
27	Tmp	71	3.495	10:52:06.8	10:58:15.0	0	6m08s	[+368]	64°	54°
28	Tmp	73	3.987	10:53:23.3	10:59:34.3	0	6m11s	[+371]	64°	57°
29	Tmp	74	4.168	10:53:45.1	10:59:49.1	0	6m04s	[+364]	64°	57°
30	Tmp	77	4.548	10:54:58.7	11:00:49.1	0	5m50s	+350	63°	57°
31	Tmp	79	4.708	10:55:18.9	11:01:00.7	0	5m42s	+342	63°	57°
32	Tmp	81	4.896	10:55:56.4	11:01:27.0	0	5m31s	+331	62°	59°
33	Tmp	83	5.053	10:56:29.0	11:01:44.7	0	5m16s	+316	62°	60°
34	Tmp	83	5.190	10:56:49.5	11:01:59.8	0	5m10s	+310	62°	60°
35	Tmp	84	5.702	10:58:15.1	11:03:17.4	0	5m02s	+302	59°	60°
36	Tmp	85	5.858	10:58:43.8	11:03:36.2	0	4m52s	+292	57°	61°
37	Tmp	88	6.144	10:59:36.7	11:04:08.7	0	4m32s	+272	58°	61°
38	Tmp	91	6.398	11:00:25.0	11:04:39.6	0	4m15s	+255	57°	60°
39	Tmp	93	7.064	11:01:46.1	11:05:34.6	0	3m49s	+229	57°	59°
40	Tmp	96	7.692	11:03:19.5	11:06:32.3	0	3m13s	+193	57°	59°
41	Tmp	103	8.434	11:05:19.7	11:07:47.0	0	2m27s	+147	56°	58°
42	Tmp	111	9.126	11:07:54.3	11:09:57.0	0	2m03s	+123	55°	58°
43	Tmp	112	9.264	11:08:13.9	11:10:10.1	0	1m56s	+116	55°	58°
44	Tmp	118	0.839	12:02:52.0	12:02:55.7	0	4s	+4	29°	58°
45	Tmp	120	1.694	12:04:29.9	12:04:35.7	0	6s	+6	35°	57°
46	Tmp	122	1.963	12:05:02.9	12:05:05.9	0	3s	+3	26°	56°
47	Tmp	128	2.652	12:07:35.2	12:07:47.5	0	12s	+12	36°	56°
48	Tmp	129	2.965	12:08:09.5	12:08:16.4	0	7s	+7	29°	56°
49	Tmp	132	3.477	12:09:12.5	12:09:19.3	0	7s	+7	31°	56°
50	Tmp	134	3.736	12:09:43.8	12:09:50.9	0	7s	+7	31°	56°
51	Tmp	136	3.965	12:10:17.3	12:10:18.1	0	1s	+1	15°	54°
52	Tmp	137	4.163	12:10:44.9	12:10:40.9	0	4s	-4	19°	54°

PC	Tp	Trc	DistPC	Ideal	Passagem	Pen	Erro	Pontos	NoPC	AtePC
53	Tmp	142	4.786	12:12:23.4	12:12:23.8	0	0s	0	4°	54°
54	Tmp	142	5.053	12:12:55.4	12:12:55.2	0	0s	0	3°	54°
55	Tmp	143	5.309	12:13:28.0	12:13:26.0	0	2s	-2	20°	53°
56	Tmp	143	5.545	12:13:59.5	12:14:00.6	0	1s	+1	11°	52°
57	Tmp	146	0.116	12:15:33.9	12:15:36.6	0	3s	+3	17°	52°
58	Tmp	147	0.619	12:16:35.6	12:16:36.7	0	1s	+1	21°	52°
59	Tmp	150	0.854	12:17:02.6	12:17:04.8	0	2s	+2	22°	52°
60	Tmp	155	1.579	12:18:30.2	12:18:36.8	0	7s	+7	35°	52°
61	Tmp	157	1.766	12:18:51.8	12:18:55.5	0	4s	+4	31°	50°
62	Tmp	159	2.216	12:19:54.8	12:19:57.2	0	2s	+2	19°	50°
63	Tmp	161	2.906	12:21:17.5	12:21:20.9	0	3s	+3	30°	50°
64	Tmp	163	3.209	12:21:54.6	12:22:00.9	0	6s	+6	39°	50°
65	Tmp	165	3.658	12:22:45.0	12:22:54.4	0	9s	+9	41°	50°
66	Tmp	165	4.098	12:23:25.7	12:23:30.1	0	4s	+4	32°	50°
67	Tmp	169	4.753	12:24:43.2	12:24:45.5	0	2s	+2	26°	50°
68	Tmp	170	4.982	12:25:04.4	12:25:06.3	0	2s	+2	21°	50°
69	Tmp	175	6.038	12:27:01.2	12:27:06.5	0	5s	+5	34°	50°
70	Tmp	175	6.412	12:27:42.0	12:27:44.7	0	3s	+3	30°	50°
71	Tmp	182	0.487	12:31:19.5	12:31:22.5	0	3s	+3	19°	49°
72	Tmp	185	0.853	12:32:17.9	12:32:22.1	0	4s	+4	26°	49°
73	Tmp	187	1.242	12:33:13.6	12:33:16.5	0	3s	+3	16°	49°
74	Tmp	189	1.515	12:33:55.8	12:33:57.1	0	1s	+1	17°	48°
75	Tmp	190	1.841	12:34:41.2	12:34:43.5	0	2s	+2	22°	48°
76	Tmp	192	2.080	12:35:19.1	12:35:23.7	0	5s	+5	35°	48°
77	Tmp	196	2.663	12:36:55.8	12:36:56.4	0	1s	+1	8°	48°
78	Tmp	199	3.567	12:38:38.9	12:38:39.1	0	0s	0	4°	48°
79	Tmp	200	4.453	12:40:00.1	12:40:01.1	0	1s	+1	12°	48°
80	Tmp	203	4.998	12:41:01.1	12:41:02.5	0	1s	+1	17°	48°

Num 34 Pen 0 PCZ 4 Total PP 4088 Col. Final 48°





SALVADOR - BA - Mitsubishi MotorSports 2023

Performance Individual

PC	Tp	Trc	DistPC	Ideal	Passagem	Pen	Erro	Pontos	NoPC	AtePC
N u m	35	35 / Augusto Cesar Quintela Souza / Renata Oliveira Melo								
		Cat / NL / Largada		LIGHT / 35 / 09:05:00						
		Salvador-BA				L200 TRITON SPORT HPE 2.4 D 4X4				
PC	Tp	Trc	DistPC	Ideal	Passagem	Pen	Erro	Pontos	NoPC	AtePC
1	Tmp	2	0.217	09:45:28.9	09:45:29.2	0	0s	0	4°	4°
2	Tmp	5	0.963	09:47:02.2	09:47:01.4	0	1s	-1	16°	10°
3	Tmp	7	1.734	09:48:31.6	09:48:32.7	0	1s	+1	19°	5°
4	Tmp	12	2.764	09:51:10.8	09:51:11.7	0	1s	+1	16°	5°
5	Tmp	14	3.244	09:52:20.3	09:52:22.1	0	2s	+2	17°	6°
6	Tmp	16	3.966	09:54:05.0	09:54:07.1	0	2s	+2	20°	6°
7	Tmp	18	4.281	09:54:53.5	09:54:57.9	0	4s	+4	26°	7°
8	Tmp	21	0.235	09:58:43.1	09:58:42.9	0	0s	0	4°	6°
9	Tmp	21	0.582	09:59:17.8	09:59:16.8	0	1s	-1	23°	6°
10	Tmp	25	1.107	10:00:12.7	10:00:12.5	0	0s	0	9°	5°
11	Tmp	28	1.842	10:01:43.1	10:01:43.5	0	0s	0	5°	6°
12	Tmp	30	2.073	10:02:14.6	10:02:14.9	0	0s	0	7°	4°
13	Tmp	34	2.567	10:03:24.4	10:03:28.4	0	4s	+4	33°	5°
14	Tmp	38	0.156	10:15:23.0	10:15:22.0	0	1s	-1	17°	4°
15	Tmp	38	0.786	10:16:38.6	10:16:38.7	0	0s	0	6°	3°
16	Tmp	41	1.717	10:18:39.1	10:18:39.3	0	0s	0	13°	3°
17	Tmp	43	2.587	10:20:25.2	10:20:27.4	0	2s	+2	23°	4°
18	Tmp	45	0.304	10:31:32.8	10:31:33.4	0	1s	+1	16°	4°
19	Tmp	50	1.496	10:36:45.2	10:36:48.6	0	3s	+3	19°	4°
20	Tmp	52	1.919	10:38:15.3	10:38:33.9	0	19s	[+19]	44°	7°
21	Tmp	53	2.144	10:38:47.0	10:39:01.4	0	14s	+14	41°	7°
22	Tmp	57	0.541	10:45:20.1	10:45:20.5	0	0s	0	11°	7°
23	Tmp	59	1.174	10:46:39.3	10:46:39.6	0	0s	0	11°	7°
24	Tmp	65	2.453	10:49:53.2	10:49:52.3	0	1s	-1	11°	5°
25	Tmp	66	2.685	10:50:31.0	10:50:33.3	0	2s	+2	25°	5°
26	Tmp	69	3.056	10:51:37.6	10:51:38.8	0	1s	+1	12°	5°
27	Tmp	71	3.495	10:53:06.8	10:53:10.2	0	3s	+3	25°	5°
28	Tmp	73	3.987	10:54:23.3	10:54:24.5	0	1s	+1	9°	5°
29	Tmp	74	4.168	10:54:45.1	10:54:49.3	0	4s	+4	29°	5°
30	Tmp	77	4.548	10:55:58.7	10:56:03.8	0	5s	+5	27°	5°
31	Tmp	79	4.708	10:56:18.9	10:56:24.6	0	6s	+6	26°	5°
32	Tmp	81	4.896	10:56:56.4	10:56:55.3	0	1s	-1	8°	5°
33	Tmp	83	5.053	10:57:29.0	10:57:27.5	0	2s	-2	12°	5°
34	Tmp	83	5.190	10:57:49.5	10:57:47.9	0	2s	-2	12°	5°
35	Tmp	84	5.702	10:59:15.1	10:59:14.9	0	0s	0	5°	5°
36	Tmp	85	5.858	10:59:43.8	10:59:43.4	0	0s	0	3°	5°
37	Tmp	88	6.144	11:00:36.7	11:00:37.7	0	1s	+1	8°	5°
38	Tmp	91	6.398	11:01:25.0	11:01:25.8	0	1s	+1	13°	5°
39	Tmp	93	7.064	11:02:46.1	11:02:48.4	0	2s	+2	24°	5°
40	Tmp	96	7.692	11:04:19.5	11:04:19.7	0	0s	0	9°	5°
41	Tmp	103	8.434	11:06:19.7	11:06:21.8	0	2s	+2	17°	5°
42	Tmp	111	9.126	11:08:54.3	11:08:55.6	0	1s	+1	10°	4°
43	Tmp	112	9.264	11:09:13.9	11:09:14.2	0	0s	0	2°	3°
44	Tmp	118	0.839	12:03:52.0	12:03:53.5	0	2s	+2	15°	3°
45	Tmp	120	1.694	12:05:29.9	12:05:31.5	0	2s	+2	18°	4°
46	Tmp	122	1.963	12:06:02.9	12:06:04.6	0	2s	+2	18°	4°
47	Tmp	128	2.652	12:08:35.2	12:08:40.4	0	5s	+5	20°	4°
48	Tmp	129	2.965	12:09:09.5	12:09:13.4	0	4s	+4	23°	5°
49	Tmp	132	3.477	12:10:12.5	12:10:18.2	0	6s	+6	25°	5°
50	Tmp	134	3.736	12:10:43.8	12:10:50.5	0	7s	+7	30°	5°
51	Tmp	136	3.965	12:11:17.3	12:11:23.1	0	6s	+6	25°	6°
52	Tmp	137	4.163	12:11:44.9	12:11:46.7	0	2s	+2	10°	6°

PC	Tp	Trc	DistPC	Ideal	Passagem	Pen	Erro	Pontos	NoPC	AtePC
53	Tmp	142	4.786	12:13:23.4	12:14:03.1	0	40s	[+40]	44°	6°
54	Tmp	142	5.053	12:13:55.4	12:15:04.0	0	1m09s	[+69]	51°	6°
55	Tmp	143	5.309	12:14:28.0	12:15:34.4	0	1m06s	[+66]	50°	6°
56	Tmp	143	5.545	12:14:59.5	12:16:42.8	0	1m43s	[+103]	55°	7°
57	Tmp	146	0.116	12:16:33.9	12:17:23.8	0	50s	[+50]	47°	11°
58	Tmp	147	0.619	12:17:35.6	12:17:57.7	0	22s	[+22]	46°	11°
59	Tmp	150	0.854	12:18:02.6	12:18:22.4	0	20s	[+20]	47°	13°
60	Tmp	155	1.579	12:19:30.2	12:19:30.5	0	0s	0	8°	13°
61	Tmp	157	1.766	12:19:51.8	12:19:53.0	0	1s	+1	16°	11°
62	Tmp	159	2.216	12:20:54.8	12:20:56.1	0	1s	+1	16°	11°
63	Tmp	161	2.906	12:22:17.5	12:22:19.8	0	2s	+2	27°	11°
64	Tmp	163	3.209	12:22:54.6	12:22:57.0	0	2s	+2	28°	11°
65	Tmp	165	3.658	12:23:45.0	12:23:48.0	0	3s	+3	25°	11°
66	Tmp	165	4.098	12:24:25.7	12:24:28.5	0	3s	+3	27°	11°
67	Tmp	169	4.753	12:25:43.2	12:25:47.4	0	4s	+4	33°	12°
68	Tmp	170	4.982	12:26:04.4	12:26:08.3	0	4s	+4	30°	12°
69	Tmp	175	6.038	12:28:01.2	12:28:07.9	0	7s	+7	39°	13°
70	Tmp	175	6.412	12:28:42.0	12:28:52.3	0	10s	+10	43°	13°
71	Tmp	182	0.487	12:32:19.5	12:32:20.8	0	1s	+1	7°	11°
72	Tmp	185	0.853	12:33:17.9	12:33:19.7	0	2s	+2	12°	11°
73	Tmp	187	1.242	12:34:13.6	12:34:17.4	0	4s	+4	24°	12°
74	Tmp	189	1.515	12:34:55.8	12:35:00.4	0	5s	+5	39°	12°
75	Tmp	190	1.841	12:35:41.2	12:35:46.1	0	5s	+5	40°	12°
76	Tmp	192	2.080	12:36:19.1	12:36:22.4	0	3s	+3	27°	13°
77	Tmp	196	2.663	12:37:55.8	12:37:58.1	0	2s	+2	14°	13°
78	Tmp	199	3.567	12:39:38.9	12:39:42.8	0	4s	+4	20°	13°
79	Tmp	200	4.453	12:41:00.1	12:41:05.9	0	6s	+6	35°	13°
80	Tmp	203	4.998	12:42:01.1	12:42:06.1	0	5s	+5	33°	13°

Num 35 Pen 0 PCZ 14 Total PP 182 Col. Final 13°





SALVADOR - BA - Mitsubishi MotorSports 2023

Performance Individual

PC	Tp	Trc	DistPC	Ideal	Passagem	Pen	Erro	Pontos	NoPC	AtePC
N u m	36	36 / Gabriel Barretto Praxedes / Thalita Carvalho de Andrade								
		Cat / NL / Largada		LIGHT / 36 / 09:06:00						
		Salvador-BA				L200 TRITON SPORT 4X4				
PC	Tp	Trc	DistPC	Ideal	Passagem	Pen	Erro	Pontos	NoPC	AtePC
1	Tmp	2	0.217	09:46:28.9	09:45:46.4	0	43s	-43	63°	70°
2	Tmp	5	0.963	09:48:02.2	09:56:14.0	0	8m12s	[+492]	69°	63°
3	Tmp	7	1.734	09:49:31.6	09:57:22.3	0	7m51s	[+471]	69°	69°
4	Tmp	12	2.764	09:52:10.8	09:59:38.0	0	7m27s	[+447]	67°	69°
5	Tmp	14	3.244	09:53:20.3	10:00:27.0	0	7m07s	[+427]	67°	69°
6	Tmp	16	3.966	09:55:05.0	10:01:45.9	0	6m41s	[+401]	67°	67°
7	Tmp	18	4.281	09:55:53.5	10:02:16.6	0	6m23s	[+383]	67°	67°
8	Tmp	21	0.235	09:59:43.1	10:04:00.6	0	4m18s	[+258]	65°	67°
9	Tmp	21	0.582	10:00:17.8	10:04:22.7	0	4m05s	+245	65°	67°
10	Tmp	25	1.107	10:01:12.7	10:05:02.4	0	3m50s	+230	65°	67°
11	Tmp	28	1.842	10:02:43.1	10:06:20.4	0	3m37s	+217	63°	67°
12	Tmp	30	2.073	10:03:14.6	10:07:02.8	0	3m48s	+228	65°	67°
13	Tmp	34	2.567	10:04:24.4	10:08:32.2	0	4m08s	[+248]	65°	66°
14	Tmp	38	0.156	10:16:23.0	10:16:43.0	0	20s	+20	45°	66°
15	Tmp	38	0.786	10:17:38.6	10:17:38.7	0	0s	0	5°	65°
16	Tmp	41	1.717	10:19:39.1	10:19:50.3	0	11s	+11	43°	65°
17	Tmp	43	2.587	10:21:25.2	10:21:28.6	0	3s	+3	29°	65°
18	Tmp	45	0.304	10:32:32.8	10:32:41.1	0	8s	+8	40°	65°
19	Tmp	50	1.496	10:37:45.2	10:37:49.9	0	5s	+5	29°	65°
20	Tmp	52	1.919	10:39:15.3	10:39:26.7	0	11s	+11	35°	65°
21	Tmp	53	2.144	10:39:47.0	10:39:59.8	0	13s	+13	40°	62°
22	Tmp	57	0.541	10:46:20.1	10:46:33.8	0	14s	+14	43°	62°
23	Tmp	59	1.174	10:47:39.3	10:48:06.0	0	27s	+27	51°	62°
24	Tmp	65	2.453	10:50:53.2	10:51:15.9	0	23s	+23	52°	62°
25	Tmp	66	2.685	10:51:31.0	10:51:53.0	0	22s	+22	52°	60°
26	Tmp	69	3.056	10:52:37.6	10:53:01.5	0	24s	+24	49°	60°
27	Tmp	71	3.495	10:54:06.8	10:54:38.0	0	31s	+31	50°	60°
28	Tmp	73	3.987	10:55:23.3	10:55:57.7	0	34s	+34	49°	60°
29	Tmp	74	4.168	10:55:45.1	10:56:23.2	0	38s	+38	50°	59°
30	Tmp	77	4.548	10:56:58.7	10:57:33.7	0	35s	+35	50°	59°
31	Tmp	79	4.708	10:57:18.9	10:57:49.6	0	31s	+31	50°	58°
32	Tmp	81	4.896	10:57:56.4	10:58:11.7	0	15s	+15	24°	57°
33	Tmp	83	5.053	10:58:29.0	10:58:33.1	0	4s	+4	15°	57°
34	Tmp	83	5.190	10:58:49.5	10:58:58.1	0	9s	+9	23°	57°
35	Tmp	84	5.702	11:00:15.1	11:00:32.2	0	17s	+17	30°	55°
36	Tmp	85	5.858	11:00:43.8	11:00:59.8	0	16s	+16	30°	55°
37	Tmp	88	6.144	11:01:36.7	11:01:52.3	0	16s	+16	34°	53°
38	Tmp	91	6.398	11:02:25.0	11:02:30.2	0	5s	+5	22°	52°
39	Tmp	93	7.064	11:03:46.1	11:03:58.9	0	13s	+13	36°	52°
40	Tmp	96	7.692	11:05:19.5	11:05:39.7	0	20s	+20	37°	50°
41	Tmp	103	8.434	11:07:19.7	11:07:40.0	0	20s	+20	37°	49°
42	Tmp	111	9.126	11:09:54.3	11:10:31.9	0	38s	+38	44°	49°
43	Tmp	112	9.264	11:10:13.9	11:10:50.9	0	37s	+37	43°	49°
44	Tmp	118	0.839	12:04:52.0	12:04:55.4	0	3s	+3	24°	49°
45	Tmp	120	1.694	12:06:29.9	12:06:43.7	0	14s	+14	42°	49°
46	Tmp	122	1.963	12:07:02.9	12:07:28.3	0	25s	+25	46°	48°
47	Tmp	128	2.652	12:09:35.2	12:09:52.4	0	17s	+17	42°	48°
48	Tmp	129	2.965	12:10:09.5	12:10:27.3	0	18s	+18	40°	48°
49	Tmp	132	3.477	12:11:12.5	12:11:38.6	0	26s	+26	44°	48°
50	Tmp	134	3.736	12:11:43.8	12:12:12.1	0	28s	+28	44°	48°
51	Tmp	136	3.965	12:12:17.3	12:12:51.6	0	34s	+34	45°	47°
52	Tmp	137	4.163	12:12:44.9	12:13:20.2	0	35s	+35	45°	46°

PC	Tp	Trc	DistPC	Ideal	Passagem	Pen	Erro	Pontos	NoPC	AtePC
53	Tmp	142	4.786	12:14:23.4	12:15:03.8	0	40s	+40	43°	46°
54	Tmp	142	5.053	12:14:55.4	12:15:34.7	0	39s	+39	44°	46°
55	Tmp	143	5.309	12:15:28.0	12:16:04.9	0	37s	+37	42°	45°
56	Tmp	143	5.545	12:15:59.5	12:16:46.9	0	47s	+47	46°	45°
57	Tmp	146	0.116	12:17:33.9	12:17:20.1	0	14s	-14	39°	44°
58	Tmp	147	0.619	12:18:35.6	12:18:36.7	0	1s	+1	20°	43°
59	Tmp	150	0.854	12:19:02.6	12:19:07.9	0	5s	+5	34°	43°
60	Tmp	155	1.579	12:20:30.2	12:20:46.1	0	16s	+16	44°	43°
61	Tmp	157	1.766	12:20:51.8	12:21:06.4	0	15s	+15	43°	43°
62	Tmp	159	2.216	12:21:54.8	12:22:07.4	0	13s	+13	42°	43°
63	Tmp	161	2.906	12:23:17.5	12:23:33.3	0	16s	+16	45°	43°
64	Tmp	163	3.209	12:23:54.6	12:24:11.3	0	17s	+17	46°	43°
65	Tmp	165	3.658	12:24:45.0	12:24:59.1	0	14s	+14	42°	43°
66	Tmp	165	4.098	12:25:25.7	12:25:32.1	0	6s	+6	36°	42°
67	Tmp	169	4.753	12:26:43.2	12:26:57.4	0	14s	+14	46°	41°
68	Tmp	170	4.982	12:27:04.4	12:27:17.3	0	13s	+13	47°	40°
69	Tmp	175	6.038	12:29:01.2	12:29:13.9	0	13s	+13	44°	40°
70	Tmp	175	6.412	12:29:42.0	12:29:55.2	0	13s	+13	46°	40°
71	Tmp	182	0.487	12:33:19.5	12:33:16.9	0	3s	-3	18°	40°
72	Tmp	185	0.853	12:34:17.9	12:34:20.6	0	3s	+3	20°	40°
73	Tmp	187	1.242	12:35:13.6	12:35:22.7	0	9s	+9	38°	40°
74	Tmp	189	1.515	12:35:55.8	12:36:04.1	0	8s	+8	44°	40°
75	Tmp	190	1.841	12:36:41.2	12:36:42.0	0	1s	+1	10°	40°
76	Tmp	192	2.080	12:37:19.1	12:37:21.4	0	2s	+2	18°	40°
77	Tmp	196	2.663	12:38:55.8	12:39:30.1	0	34s	+34	45°	40°
78	Tmp	199	3.567	12:40:38.9	12:41:31.4	0	53s	+53	50°	40°
79	Tmp	200	4.453	12:42:00.1	12:42:33.5	0	33s	+33	44°	40°
80	Tmp	203	4.998	12:43:01.1	12:43:22.2	0	21s	+21	43°	40°

Num	36	Pen	0	PCZ	1	Total PP	2223	Col. Final	40°
-----	----	-----	---	-----	---	----------	------	------------	-----





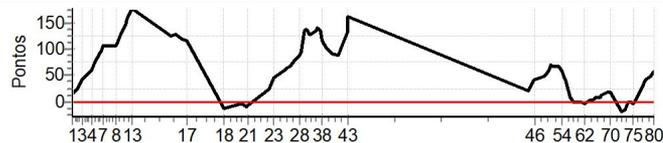
SALVADOR - BA - Mitsubishi MotorSports 2023

Performance Individual

PC	Tp	Trc	DistPC	Ideal	Passagem	Pen	Erro	Pontos	NoPC	AtePC
N u m	37	37 / Gutemberg da Silva / Vanessa Araujo								
		Cat / NL / Largada		LIGHT / 37 / 09:07:00						
		Salvador-BA				L200 TRITON SPORT HPE				
PC	Tp	Trc	DistPC	Ideal	Passagem	Pen	Erro	Pontos	NoPC	AtePC
1	Tmp	2	0.217	09:47:28.9	09:47:41.7	0	13s	+13	54°	47°
2	Tmp	5	0.963	09:49:02.2	09:49:24.9	0	23s	+23	54°	53°
3	Tmp	7	1.734	09:50:31.6	09:51:14.7	0	43s	+43	57°	53°
4	Tmp	12	2.764	09:53:10.8	09:54:11.8	0	1m01s	+61	48°	56°
5	Tmp	14	3.244	09:54:20.3	09:55:37.5	0	1m17s	+77	51°	53°
6	Tmp	16	3.966	09:56:05.0	09:57:42.1	0	1m37s	+97	56°	52°
7	Tmp	18	4.281	09:56:53.5	09:58:40.7	0	1m47s	+107	58°	54°
8	Tmp	21	0.235	10:00:43.1	10:02:29.9	0	1m47s	+107	62°	55°
9	Tmp	21	0.582	10:01:17.8	10:03:11.0	0	1m53s	+113	62°	56°
10	Tmp	25	1.107	10:02:12.7	10:04:22.9	0	2m10s	+130	62°	57°
11	Tmp	28	1.842	10:03:43.1	10:06:11.8	0	2m29s	[+149]	61°	58°
12	Tmp	30	2.073	10:04:14.6	10:06:53.7	0	2m39s	[+159]	61°	58°
13	Tmp	34	2.567	10:05:24.4	10:08:23.8	0	2m59s	[+179]	61°	58°
14	Tmp	38	0.156	10:17:23.0	10:19:29.9	0	2m07s	+127	63°	59°
15	Tmp	38	0.786	10:18:38.6	10:20:46.6	0	2m08s	+128	63°	59°
16	Tmp	41	1.717	10:20:39.1	10:22:40.4	0	2m01s	+121	60°	60°
17	Tmp	43	2.587	10:22:25.2	10:24:22.4	0	1m57s	+117	60°	60°
18	Tmp	45	0.304	10:33:32.8	10:33:18.4	0	14s	-14	45°	60°
19	Tmp	50	1.496	10:38:45.2	10:38:40.6	0	5s	-5	28°	58°
20	Tmp	52	1.919	10:40:15.3	10:40:05.6	0	10s	-10	34°	57°
21	Tmp	53	2.144	10:40:47.0	10:40:38.8	0	8s	-8	34°	56°
22	Tmp	57	0.541	10:47:20.1	10:47:42.2	0	22s	+22	51°	56°
23	Tmp	59	1.174	10:48:39.3	10:49:23.4	0	44s	+44	56°	56°
24	Tmp	65	2.453	10:51:53.2	10:52:53.1	0	1m00s	+60	56°	56°
25	Tmp	66	2.685	10:52:31.0	10:53:35.3	0	1m04s	+64	57°	56°
26	Tmp	69	3.056	10:53:37.6	10:54:44.6	0	1m07s	+67	56°	55°
27	Tmp	71	3.495	10:55:06.8	10:56:28.0	0	1m21s	+81	57°	55°
28	Tmp	73	3.987	10:56:23.3	10:57:50.9	0	1m28s	+88	57°	54°
29	Tmp	74	4.168	10:56:45.1	10:58:21.2	0	1m36s	+96	58°	54°
30	Tmp	77	4.548	10:57:58.7	11:00:13.5	0	2m15s	+135	58°	54°
31	Tmp	79	4.708	10:58:18.9	11:00:39.3	0	2m20s	[+140]	58°	56°
32	Tmp	81	4.896	10:58:56.4	11:01:12.0	0	2m16s	[+136]	56°	56°
33	Tmp	83	5.053	10:59:29.0	11:01:37.9	0	2m09s	+129	55°	56°
34	Tmp	83	5.190	10:59:49.5	11:01:57.5	0	2m08s	+128	55°	55°
35	Tmp	84	5.702	11:01:15.1	11:03:31.5	0	2m16s	+136	51°	54°
36	Tmp	85	5.858	11:01:43.8	11:04:05.8	0	2m22s	[+142]	50°	54°
37	Tmp	88	6.144	11:02:36.7	11:04:53.5	0	2m17s	[+137]	51°	54°
38	Tmp	91	6.398	11:03:25.0	11:05:22.2	0	1m57s	+117	50°	54°
39	Tmp	93	7.064	11:04:46.1	11:06:25.9	0	1m40s	+100	51°	53°
40	Tmp	96	7.692	11:06:19.5	11:07:52.6	0	1m33s	+93	53°	53°
41	Tmp	103	8.434	11:08:19.7	11:09:50.1	0	1m30s	+90	53°	53°
42	Tmp	111	9.126	11:10:54.3	11:13:09.7	0	2m15s	+135	57°	51°
43	Tmp	112	9.264	11:11:13.9	11:13:57.0	0	2m43s	[+163]	57°	51°
44	Tmp	118	0.839	12:05:52.0	12:06:12.7	0	21s	+21	47°	51°
45	Tmp	120	1.694	12:07:29.9	12:08:08.2	0	38s	+38	50°	51°
46	Tmp	122	1.963	12:08:02.9	12:08:45.3	0	42s	+42	50°	51°
47	Tmp	128	2.652	12:10:35.2	12:11:23.4	0	48s	+48	46°	49°
48	Tmp	129	2.965	12:11:09.5	12:12:01.6	0	52s	+52	46°	49°
49	Tmp	132	3.477	12:12:12.5	12:13:14.9	0	1m02s	+62	51°	49°
50	Tmp	134	3.736	12:12:43.8	12:13:53.4	0	1m10s	+70	52°	49°
51	Tmp	136	3.965	12:13:17.3	12:14:24.4	0	1m07s	+67	49°	50°
52	Tmp	137	4.163	12:13:44.9	12:14:51.2	0	1m06s	+66	49°	50°

PC	Tp	Trc	DistPC	Ideal	Passagem	Pen	Erro	Pontos	NoPC	AtePC
53	Tmp	142	4.786	12:15:23.4	12:16:30.7	0	1m07s	+67	51°	50°
54	Tmp	142	5.053	12:15:55.4	12:16:53.3	0	58s	+58	49°	49°
55	Tmp	143	5.309	12:16:28.0	12:17:17.0	0	49s	+49	47°	48°
56	Tmp	143	5.545	12:16:59.5	12:17:40.6	0	41s	+41	43°	48°
57	Tmp	146	0.116	12:18:33.9	12:18:41.7	0	8s	+8	34°	48°
58	Tmp	147	0.619	12:19:35.6	12:19:35.0	0	1s	-1	19°	48°
59	Tmp	150	0.854	12:20:02.6	12:20:00.2	0	2s	-2	21°	47°
60	Tmp	155	1.579	12:21:30.2	12:21:29.9	0	0s	0	7°	47°
61	Tmp	157	1.766	12:21:51.8	12:21:49.9	0	2s	-2	20°	47°
62	Tmp	159	2.216	12:22:54.8	12:22:50.3	0	5s	-5	35°	47°
63	Tmp	161	2.906	12:24:17.5	12:24:20.2	0	3s	+3	29°	47°
64	Tmp	163	3.209	12:24:54.6	12:24:55.4	0	1s	+1	20°	47°
65	Tmp	165	3.658	12:25:45.0	12:25:49.7	0	5s	+5	33°	47°
66	Tmp	165	4.098	12:26:25.7	12:26:35.1	0	9s	+9	41°	47°
67	Tmp	169	4.753	12:27:43.2	12:27:50.2	0	7s	+7	41°	47°
68	Tmp	170	4.982	12:28:04.4	12:28:14.7	0	10s	+10	42°	47°
69	Tmp	175	6.038	12:30:01.2	12:30:17.3	0	16s	+16	47°	47°
70	Tmp	175	6.412	12:30:42.0	12:30:58.3	0	16s	+16	48°	48°
71	Tmp	182	0.487	12:34:19.5	12:33:59.1	0	20s	-20	44°	48°
72	Tmp	185	0.853	12:35:17.9	12:35:01.0	0	17s	-17	46°	48°
73	Tmp	187	1.242	12:36:13.6	12:36:11.8	0	2s	-2	10°	48°
74	Tmp	189	1.515	12:36:55.8	12:36:55.8	0	0s	0	6°	47°
75	Tmp	190	1.841	12:37:41.2	12:37:36.6	0	5s	-5	39°	47°
76	Tmp	192	2.080	12:38:19.1	12:38:18.8	0	0s	0	7°	47°
77	Tmp	196	2.663	12:39:55.8	12:40:20.5	0	25s	+25	43°	47°
78	Tmp	199	3.567	12:41:38.9	12:42:20.0	0	41s	+41	46°	47°
79	Tmp	200	4.453	12:43:00.1	12:43:49.4	0	49s	+49	49°	47°
80	Tmp	203	4.998	12:44:01.1	12:44:58.9	0	58s	+58	53°	47°

Num	37	Pen	0	PCZ	3	Total PP	3869	Col. Final	47°
-----	----	-----	---	-----	---	----------	------	------------	-----



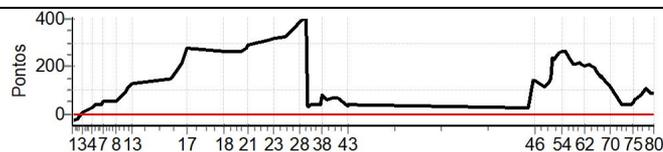


SALVADOR - BA - Mitsubishi MotorSports 2023

Performance Individual

PC	Tp	Trc	DistPC	Ideal	Passagem	Pen	Erro	Pontos	NoPC	AtePC	PC	Tp	Trc	DistPC	Ideal	Passagem	Pen	Erro	Pontos	NoPC	AtePC	
N u m	38	38 / Silvia Simplicio dos Santos / Isak Gomes Santos Barreto																				
		Cat / NL / Largada			LIGHT / 38 / 09:08:00																	
		Salvador-BA									ECLIPSE CROSS HPE-S S-AWC											
1	Tmp	2	0.217	09:48:28.9	09:47:58.9	0	30s	-30	60°	69°	53	Tmp	142	4.786	12:16:23.4	12:20:41.5	0	4m18s	+258	59°	58°	
2	Tmp	5	0.963	09:50:02.2	09:49:38.1	0	24s	-24	55°	66°	54	Tmp	142	5.053	12:16:55.4	12:21:18.6	0	4m23s	+263	59°	58°	
3	Tmp	7	1.734	09:51:31.6	09:51:33.5	0	2s	+2	25°	57°	55	Tmp	143	5.309	12:17:28.0	12:21:54.6	0	4m27s	+267	59°	60°	
4	Tmp	12	2.764	09:54:10.8	09:54:37.6	0	27s	+27	43°	50°	56	Tmp	143	5.545	12:17:59.5	12:22:27.6	0	4m28s	+268	59°	60°	
5	Tmp	14	3.244	09:55:20.3	09:55:56.5	0	36s	+36	44°	46°	57	Tmp	146	0.116	12:19:33.9	12:23:27.8	0	3m54s	+234	58°	60°	
6	Tmp	16	3.966	09:57:05.0	09:57:45.2	0	40s	+40	43°	46°	58	Tmp	147	0.619	12:20:35.6	12:24:08.8	0	3m33s	+213	59°	60°	
7	Tmp	18	4.281	09:57:53.5	09:58:46.3	0	53s	+53	44°	44°	59	Tmp	150	0.854	12:21:02.6	12:24:34.6	0	3m32s	+212	59°	60°	
8	Tmp	21	0.235	10:01:43.1	10:02:38.2	0	55s	+55	52°	47°	60	Tmp	155	1.579	12:22:30.2	12:26:05.8	0	3m36s	+216	59°	59°	
9	Tmp	21	0.582	10:02:17.8	10:03:17.2	0	59s	+59	55°	48°	61	Tmp	157	1.766	12:22:51.8	12:26:24.0	0	3m32s	+212	59°	60°	
10	Tmp	25	1.107	10:03:12.7	10:04:26.7	0	1m14s	+74	56°	50°	62	Tmp	159	2.216	12:23:54.8	12:27:20.2	0	3m25s	+205	59°	60°	
11	Tmp	28	1.842	10:04:43.1	10:06:18.5	0	1m35s	+95	57°	50°	63	Tmp	161	2.906	12:25:17.5	12:28:48.7	0	3m31s	+211	58°	61°	
12	Tmp	30	2.073	10:05:14.6	10:07:01.0	0	1m46s	+106	57°	51°	64	Tmp	163	3.209	12:25:54.6	12:29:16.0	0	3m21s	+201	58°	60°	
13	Tmp	34	2.567	10:06:24.4	10:08:30.5	0	2m06s	+126	58°	51°	65	Tmp	165	3.658	12:26:45.0	12:29:59.8	0	3m15s	+195	57°	60°	
14	Tmp	38	0.156	10:18:23.0	10:20:52.0	0	2m29s	+149	64°	51°	66	Tmp	165	4.098	12:27:25.7	12:30:29.1	0	3m03s	+183	57°	59°	
15	Tmp	38	0.786	10:19:38.6	10:22:31.8	0	2m53s	+173	64°	55°	67	Tmp	169	4.753	12:28:43.2	12:31:19.3	0	2m36s	+156	56°	59°	
16	Tmp	41	1.717	10:21:39.1	10:25:15.5	0	3m36s	+216	65°	56°	68	Tmp	170	4.982	12:29:04.4	12:31:44.2	0	2m40s	+160	57°	58°	
17	Tmp	43	2.587	10:23:25.2	10:28:02.8	0	4m38s	+278	67°	57°	69	Tmp	175	6.038	12:31:01.2	12:33:09.9	0	2m09s	+129	56°	57°	
18	Tmp	45	0.304	10:34:32.8	10:38:56.9	0	4m24s	+264	67°	57°	70	Tmp	175	6.412	12:31:42.0	12:33:39.3	0	1m57s	+117	56°	57°	
19	Tmp	50	1.496	10:39:45.2	10:44:10.5	0	4m25s	+265	67°	60°	71	Tmp	182	0.487	12:35:19.5	12:35:59.8	0	40s	+40	53°	57°	
20	Tmp	52	1.919	10:41:15.3	10:45:56.6	0	4m41s	+281	67°	60°	72	Tmp	185	0.853	12:36:17.9	12:36:53.5	0	36s	+36	51°	57°	
21	Tmp	53	2.144	10:41:47.0	10:46:41.2	0	4m54s	+294	67°	60°	73	Tmp	187	1.242	12:37:13.6	12:37:50.9	0	37s	+37	52°	57°	
22	Tmp	57	0.541	10:48:20.1	10:53:35.1	0	5m15s	+315	67°	61°	74	Tmp	189	1.515	12:37:55.8	12:38:34.9	0	39s	+39	51°	57°	
23	Tmp	59	1.174	10:49:39.3	10:54:59.4	0	5m20s	+320	66°	61°	75	Tmp	190	1.841	12:38:41.2	12:39:29.3	0	48s	+48	52°	57°	
24	Tmp	65	2.453	10:52:53.2	10:58:21.4	0	5m28s	[+328]	66°	60°	76	Tmp	192	2.080	12:39:19.1	12:40:14.8	0	56s	+56	55°	57°	
25	Tmp	66	2.685	10:53:31.0	10:59:04.8	0	5m34s	[+334]	66°	61°	77	Tmp	196	2.663	12:40:55.8	12:42:17.2	0	1m21s	+81	57°	57°	
26	Tmp	69	3.056	10:54:37.6	11:00:24.0	0	5m46s	[+346]	66°	62°	78	Tmp	199	3.567	12:42:38.9	12:44:22.7	0	1m44s	+104	57°	57°	
27	Tmp	71	3.495	10:56:06.8	11:02:18.1	0	6m11s	[+371]	65°	62°	79	Tmp	200	4.453	12:44:00.1	12:45:26.0	0	1m26s	+86	56°	57°	
28	Tmp	73	3.987	10:57:23.3	11:03:53.0	0	6m30s	[+390]	65°	62°	80	Tmp	203	4.998	12:45:01.1	12:46:29.1	0	1m28s	+88	56°	57°	
29	Tmp	74	4.168	10:57:45.1	11:04:20.4	0	6m35s	[+395]	65°	62°												
30	Tmp	77	4.548	10:58:58.7	11:05:43.4	0	6m45s	[+405]	65°	63°												
31	Tmp	79	4.708	10:59:18.9	11:06:07.6	0	6m49s	[+409]	65°	63°												
32	Tmp	81	4.896	10:59:56.4	11:00:29.0	0	33s	+33	36°	63°												
33	Tmp	83	5.053	11:00:29.0	11:01:03.4	0	34s	+34	38°	63°												
34	Tmp	83	5.190	11:00:49.5	11:01:27.5	0	38s	+38	40°	62°												
35	Tmp	84	5.702	11:02:15.1	11:02:55.8	0	41s	+41	37°	62°												
36	Tmp	85	5.858	11:02:43.8	11:03:24.7	0	41s	+41	36°	62°												
37	Tmp	88	6.144	11:03:36.7	11:04:12.7	0	36s	+36	36°	62°												
38	Tmp	91	6.398	11:04:25.0	11:05:46.9	0	1m22s	+82	48°	62°												
39	Tmp	93	7.064	11:05:46.1	11:06:47.4	0	1m01s	+61	44°	60°												
40	Tmp	96	7.692	11:07:19.5	11:08:28.3	0	1m09s	+69	50°	60°												
41	Tmp	103	8.434	11:09:19.7	11:10:28.7	0	1m09s	+69	49°	57°												
42	Tmp	111	9.126	11:11:54.3	11:12:27.6	0	33s	+33	43°	57°												
43	Tmp	112	9.264	11:12:13.9	11:12:49.9	0	36s	+36	42°	57°												
44	Tmp	118	0.839	12:06:52.0	12:07:16.2	0	24s	+24	49°	57°												
45	Tmp	120	1.694	12:08:29.9	12:10:52.9	0	2m23s	+143	56°	56°												
46	Tmp	122	1.963	12:09:02.9	12:11:26.2	0	2m23s	+143	56°	57°												
47	Tmp	128	2.652	12:11:35.2	12:13:30.1	0	1m55s	+115	54°	57°												
48	Tmp	129	2.965	12:12:09.5	12:14:08.3	0	1m59s	+119	54°	57°												
49	Tmp	132	3.477	12:13:12.5	12:15:28.4	0	2m16s	+136	56°	57°												
50	Tmp	134	3.736	12:13:43.8	12:16:10.1	0	2m26s	+146	58°	57°												
51	Tmp	136	3.965	12:14:17.3	12:18:14.2	0	3m57s	+237	61°	57°												
52	Tmp	137	4.163	12:14:44.9	12:18:39.2	0	3m54s	+234	61°	57°												

Num 38 Pen 0 PCZ 0 Total PP 9467 Col. Final 57°





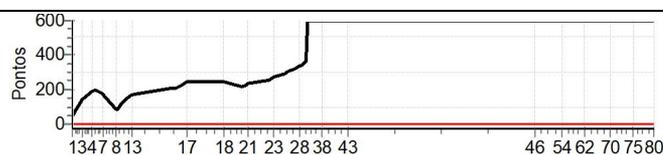
SALVADOR - BA - Mitsubishi MotorSports 2023

Performance Individual

PC	Tp	Trc	DistPC	Ideal	Passagem	Pen	Erro	Pontos	NoPC	AtePC
N u m	39	39 / Jocerval de Jesus Liberato / Livia de Farias								
		Cat / NL / Largada		LIGHT / 39 / 09:09:00						
		Salvador-BA				ECLIPSE CROSS HPEs				
PC	Tp	Trc	DistPC	Ideal	Passagem	Pen	Erro	Pontos	NoPC	AtePC
1	Tmp	2	0.217	09:49:28.9	09:50:19.3	0	50s	+50	64°	54°
2	Tmp	5	0.963	09:51:02.2	09:52:38.3	0	1m36s	+96	68°	65°
3	Tmp	7	1.734	09:52:31.6	09:54:52.7	0	2m21s	+141	68°	67°
4	Tmp	12	2.764	09:55:10.8	09:58:20.2	0	3m09s	+189	63°	66°
5	Tmp	14	3.244	09:56:20.3	09:59:33.1	0	3m13s	+193	64°	66°
6	Tmp	16	3.966	09:58:05.0	10:01:02.2	0	2m57s	+177	64°	64°
7	Tmp	18	4.281	09:58:53.5	10:01:40.9	0	2m47s	+167	64°	64°
8	Tmp	21	0.235	10:02:43.1	10:04:06.2	0	1m23s	+83	58°	64°
9	Tmp	21	0.582	10:03:17.8	10:04:47.2	0	1m29s	+89	59°	63°
10	Tmp	25	1.107	10:04:12.7	10:06:04.6	0	1m52s	+112	59°	62°
11	Tmp	28	1.842	10:05:43.1	10:08:05.3	0	2m22s	+142	60°	61°
12	Tmp	30	2.073	10:06:14.6	10:08:45.9	0	2m31s	+151	60°	61°
13	Tmp	34	2.567	10:07:24.4	10:10:14.2	0	2m50s	+170	60°	61°
14	Tmp	38	0.156	10:19:23.0	10:22:45.9	0	3m23s	+203	65°	61°
15	Tmp	38	0.786	10:20:38.6	10:24:06.3	0	3m28s	+208	65°	61°
16	Tmp	41	1.717	10:22:39.1	10:26:27.3	0	3m48s	+228	67°	62°
17	Tmp	43	2.587	10:24:25.2	10:28:31.6	0	4m06s	+246	66°	63°
18	Tmp	45	0.304	10:35:32.8	10:39:34.1	0	4m01s	+241	66°	63°
19	Tmp	50	1.496	10:40:45.2	10:44:22.6	0	3m37s	+217	66°	63°
20	Tmp	52	1.919	10:42:15.3	10:46:00.5	0	3m45s	+225	66°	63°
21	Tmp	53	2.144	10:42:47.0	10:46:45.4	0	3m58s	+238	66°	64°
22	Tmp	57	0.541	10:49:20.1	10:53:33.8	0	4m14s	+254	63°	64°
23	Tmp	59	1.174	10:50:39.3	10:55:14.7	0	4m35s	+275	63°	64°
24	Tmp	65	2.453	10:53:53.2	10:58:45.5	0	4m52s	+292	65°	64°
25	Tmp	66	2.685	10:54:31.0	10:59:28.2	0	4m57s	+297	65°	64°
26	Tmp	69	3.056	10:55:37.6	11:00:45.7	0	5m08s	+308	65°	64°
27	Tmp	71	3.495	10:57:06.8	11:02:27.6	0	5m21s	+321	63°	64°
28	Tmp	73	3.987	10:58:23.3	11:04:02.6	0	5m39s	+339	63°	65°
29	Tmp	74	4.168	10:58:45.1	11:04:26.5	0	5m41s	+341	63°	65°
30	Tmp	77	4.548	10:59:58.7	11:05:52.7	0	5m54s	+354	64°	65°
31	Tmp	79	4.708	11:00:18.9	11:06:22.1	0	6m03s	+363	64°	66°
32	Tmp	81	4.896	11:00:56.4	12:07:18.7	0	01h06m	[+600]	72°	65°
33	Tmp	83	5.053	11:01:29.0	12:07:52.9	0	01h06m	[+600]	72°	65°
34	Tmp	83	5.190	11:01:49.5	12:08:16.1	0	01h06m	[+600]	72°	65°
35	Tmp	84	5.702	11:03:15.1	12:09:37.9	0	01h06m	[+600]	71°	65°
36	Tmp	85	5.858	11:03:43.8	12:10:11.7	0	01h06m	[+600]	71°	66°
37	Tmp	88	6.144	11:04:36.7	12:11:10.8	0	01h06m	[+600]	71°	66°
38	Tmp	91	6.398	11:05:25.0	12:12:00.4	0	01h06m	[+600]	71°	67°
39	Tmp	93	7.064	11:06:46.1	12:13:25.5	0	01h06m	[+600]	71°	68°
40	Tmp	96	7.692	11:08:19.5	12:15:07.5	0	01h06m	+600	71°	68°
41	Tmp	103	8.434	11:10:19.7	12:17:10.2	0	01h06m	+600	71°	68°
42	Tmp	111	9.126	11:12:54.3	12:19:55.0	0	01h07m	+600	71°	68°
43	Tmp	112	9.264	11:13:13.9	12:20:18.7	0	01h07m	+600	71°	68°
44	Tmp	118	0.839	12:07:52.0	12:44:30.1	0	36m38s	+600	71°	68°
45	Tmp	120	1.694	12:09:29.9	12:46:16.6	0	36m47s	+600	71°	68°
46	Tmp	122	1.963	12:10:02.9	12:46:57.2	0	36m54s	+600	71°	68°
47	Tmp	128	2.652	12:12:35.2	12:49:52.7	0	37m18s	+600	70°	68°
48	Tmp	129	2.965	12:13:09.5	12:50:35.8	0	37m26s	+600	70°	68°
49	Tmp	132	3.477	12:14:12.5	12:54:54.4	0	40m42s	+600	70°	68°
50	Tmp	134	3.736	12:14:43.8	12:55:43.6	0	41m00s	+600	71°	68°
51	Tmp	136	3.965	12:15:17.3	12:56:31.1	0	41m14s	+600	71°	68°
52	Tmp	137	4.163	12:15:44.9	12:57:13.4	0	41m29s	+600	71°	68°

PC	Tp	Trc	DistPC	Ideal	Passagem	Pen	Erro	Pontos	NoPC	AtePC
53	Tmp	142	4.786	12:17:23.4	12:59:26.5	0	42m03s	+600	71°	68°
54	Tmp	142	5.053	12:17:55.4	13:00:03.8	0	42m08s	+600	71°	68°
55	Tmp	143	5.309	12:18:28.0	13:00:41.4	0	42m13s	+600	71°	68°
56	Tmp	143	5.545	12:18:59.5	13:01:11.7	0	42m12s	+600	71°	68°
57	Tmp	146	0.116	12:20:33.9	13:01:57.3	0	41m23s	+600	70°	68°
58	Tmp	147	0.619	12:21:35.6	13:02:49.4	0	41m14s	+600	70°	68°
59	Tmp	150	0.854	12:22:02.6	13:04:12.8	0	42m10s	+600	70°	68°
60	Tmp	155	1.579	12:23:30.2	13:05:47.8	0	42m18s	+600	70°	68°
61	Tmp	157	1.766	12:23:51.8	13:06:08.3	0	42m17s	+600	70°	68°
62	Tmp	159	2.216	12:24:54.8	13:06:58.0	0	42m03s	+600	70°	69°
63	Tmp	161	2.906	12:26:17.5	13:08:27.8	0	42m10s	+600	70°	69°
64	Tmp	163	3.209	12:26:54.6	13:08:59.8	0	42m05s	+600	70°	69°
65	Tmp	165	3.658	12:27:45.0	13:09:55.2	0	42m10s	+600	70°	69°
66	Tmp	165	4.098	12:28:25.7	13:10:38.2	0	42m13s	+600	70°	69°
67	Tmp	169	4.753	12:29:43.2	13:11:53.4	0	42m10s	+600	70°	69°
68	Tmp	170	4.982	12:30:04.4	13:12:20.4	0	42m16s	+600	70°	69°
69	Tmp	175	6.038	12:32:01.2	13:13:59.6	0	41m58s	+600	70°	69°
70	Tmp	175	6.412	12:32:42.0	13:14:40.3	0	41m58s	+600	70°	69°
71	Tmp	182	0.487	12:36:19.5	13:17:58.6	0	41m39s	+600	70°	69°
72	Tmp	185	0.853	12:37:17.9	13:19:05.9	0	41m48s	+600	70°	69°
73	Tmp	187	1.242	12:38:13.6	13:20:22.0	0	42m08s	+600	70°	69°
74	Tmp	189	1.515	12:38:55.8	13:21:06.7	0	42m11s	+600	70°	69°
75	Tmp	190	1.841	12:39:41.2	13:21:52.1	0	42m11s	+600	70°	69°
76	Tmp	192	2.080	12:40:19.1	13:22:29.3	0	42m10s	+600	70°	69°
77	Tmp	196	2.663	12:41:55.8	13:24:19.5	0	42m24s	+600	70°	69°
78	Tmp	199	3.567	12:43:38.9	13:26:04.4	0	42m26s	+600	70°	69°
79	Tmp	200	4.453	12:45:00.1	13:27:17.6	0	42m18s	+600	70°	69°
80	Tmp	203	4.998	12:46:01.1	13:28:14.3	0	42m13s	+600	70°	69°

Num	39	Pen	0	PCZ	0	Total PP	31310	Col. Final	69°
-----	----	-----	---	-----	---	----------	-------	------------	-----





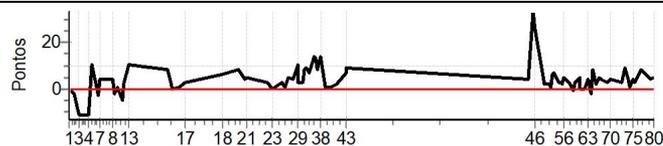
SALVADOR - BA - Mitsubishi MotorSports 2023

Performance Individual

PC	Tp	Trc	DistPC	Ideal	Passagem	Pen	Erro	Pontos	NoPC	AtePC
N u m	40	40 / Bruno Reis Vieira / Nathan Vieira dos Santos								
		Cat / NL / Largada LIGHT / 40 / 09:10:00								
		Salvador-BA				Triton Sport HPEs				
PC	Tp	Trc	DistPC	Ideal	Passagem	Pen	Erro	Pontos	NoPC	AtePC
1	Tmp	2	0.217	09:50:28.9	09:50:29.1	0	0s	0	3°	3°
2	Tmp	5	0.963	09:52:02.2	09:52:00.6	0	2s	-2	24°	18°
3	Tmp	7	1.734	09:53:31.6	09:53:20.9	0	11s	-11	40°	38°
4	Tmp	12	2.764	09:56:10.8	09:56:00.0	0	11s	-11	36°	37°
5	Tmp	14	3.244	09:57:20.3	09:57:30.6	0	10s	[+10]	32°	32°
6	Tmp	16	3.966	09:59:05.0	09:59:02.0	0	3s	-3	22°	28°
7	Tmp	18	4.281	09:59:53.5	09:59:57.3	0	4s	+4	25°	27°
8	Tmp	21	0.235	10:03:43.1	10:03:47.1	0	4s	+4	22°	25°
9	Tmp	21	0.582	10:04:17.8	10:04:16.1	0	2s	-2	29°	23°
10	Tmp	25	1.107	10:05:12.7	10:05:13.3	0	1s	+1	17°	23°
11	Tmp	28	1.842	10:06:43.1	10:06:38.3	0	5s	-5	34°	23°
12	Tmp	30	2.073	10:07:14.6	10:07:17.6	0	3s	+3	25°	23°
13	Tmp	34	2.567	10:08:24.4	10:08:34.5	0	10s	[+10]	41°	23°
14	Tmp	38	0.156	10:20:23.0	10:20:30.8	0	8s	+8	34°	25°
15	Tmp	38	0.786	10:21:38.6	10:21:39.0	0	0s	0	4°	22°
16	Tmp	41	1.717	10:23:39.1	10:23:40.2	0	1s	+1	19°	22°
17	Tmp	43	2.587	10:25:25.2	10:25:28.4	0	3s	+3	28°	24°
18	Tmp	45	0.304	10:36:32.8	10:36:38.8	0	6s	+6	39°	24°
19	Tmp	50	1.496	10:41:45.2	10:41:53.4	0	8s	+8	36°	22°
20	Tmp	52	1.919	10:43:15.3	10:43:19.3	0	4s	+4	23°	21°
21	Tmp	53	2.144	10:43:47.0	10:43:52.0	0	5s	+5	28°	22°
22	Tmp	57	0.541	10:50:20.1	10:50:23.4	0	3s	+3	26°	21°
23	Tmp	59	1.174	10:51:39.3	10:51:39.3	0	0s	0	10°	21°
24	Tmp	65	2.453	10:54:53.2	10:54:56.1	0	3s	+3	26°	21°
25	Tmp	66	2.685	10:55:31.0	10:55:32.2	0	1s	+1	16°	21°
26	Tmp	69	3.056	10:56:37.6	10:56:42.6	0	5s	+5	36°	21°
27	Tmp	71	3.495	10:58:06.8	10:58:10.7	0	4s	+4	28°	22°
28	Tmp	73	3.987	10:59:23.3	10:59:33.0	0	10s	[+10]	35°	22°
29	Tmp	74	4.168	10:59:45.1	10:59:47.8	0	3s	+3	26°	21°
30	Tmp	77	4.548	11:00:58.7	11:01:01.9	0	3s	+3	22°	19°
31	Tmp	79	4.708	11:01:18.9	11:01:26.7	0	8s	+8	31°	20°
32	Tmp	81	4.896	11:01:56.4	11:02:05.8	0	9s	+9	19°	20°
33	Tmp	83	5.053	11:02:29.0	11:02:37.0	0	8s	+8	21°	20°
34	Tmp	83	5.190	11:02:49.5	11:02:56.8	0	7s	+7	20°	20°
35	Tmp	84	5.702	11:04:15.1	11:04:29.2	0	14s	[+14]	27°	20°
36	Tmp	85	5.858	11:04:43.8	11:04:57.2	0	13s	[+13]	27°	17°
37	Tmp	88	6.144	11:05:36.7	11:05:44.9	0	8s	+8	29°	18°
38	Tmp	91	6.398	11:06:25.0	11:06:39.4	0	14s	[+14]	34°	18°
39	Tmp	93	7.064	11:07:46.1	11:07:47.5	0	1s	+1	18°	18°
40	Tmp	96	7.692	11:09:19.5	11:09:20.5	0	1s	+1	16°	18°
41	Tmp	103	8.434	11:11:19.7	11:11:22.0	0	2s	+2	16°	18°
42	Tmp	111	9.126	11:13:54.3	11:14:01.1	0	7s	+7	21°	18°
43	Tmp	112	9.264	11:14:13.9	11:14:23.1	0	9s	+9	30°	18°
44	Tmp	118	0.839	12:08:52.0	12:08:55.8	0	4s	+4	28°	18°
45	Tmp	120	1.694	12:10:29.9	12:11:03.1	0	33s	[+33]	47°	18°
46	Tmp	122	1.963	12:11:02.9	12:11:29.3	0	26s	[+26]	47°	18°
47	Tmp	128	2.652	12:13:35.2	12:13:41.6	0	6s	+6	22°	18°
48	Tmp	129	2.965	12:14:09.5	12:14:11.6	0	2s	+2	17°	18°
49	Tmp	132	3.477	12:15:12.5	12:15:14.9	0	2s	+2	16°	17°
50	Tmp	134	3.736	12:15:43.8	12:15:45.1	0	1s	+1	9°	16°
51	Tmp	136	3.965	12:16:17.3	12:16:23.7	0	6s	+6	24°	16°
52	Tmp	137	4.163	12:16:44.9	12:16:52.2	0	7s	+7	25°	16°

PC	Tp	Trc	DistPC	Ideal	Passagem	Pen	Erro	Pontos	NoPC	AtePC
53	Tmp	142	4.786	12:18:23.4	12:18:26.6	0	3s	+3	18°	16°
54	Tmp	142	5.053	12:18:55.4	12:18:58.4	0	3s	+3	23°	16°
55	Tmp	143	5.309	12:19:28.0	12:19:30.2	0	2s	+2	19°	16°
56	Tmp	143	5.545	12:19:59.5	12:20:04.9	0	5s	+5	24°	16°
57	Tmp	146	0.116	12:21:33.9	12:21:35.6	0	2s	+2	11°	15°
58	Tmp	147	0.619	12:22:35.6	12:22:34.9	0	1s	-1	18°	15°
59	Tmp	150	0.854	12:23:02.6	12:23:05.8	0	3s	+3	28°	15°
60	Tmp	155	1.579	12:24:30.2	12:24:35.0	0	5s	+5	33°	15°
61	Tmp	157	1.766	12:24:51.8	12:24:51.4	0	0s	0	5°	16°
62	Tmp	159	2.216	12:25:54.8	12:25:54.6	0	0s	0	6°	16°
63	Tmp	161	2.906	12:27:17.5	12:27:21.5	0	4s	+4	32°	16°
64	Tmp	163	3.209	12:27:54.6	12:27:52.7	0	2s	-2	27°	16°
65	Tmp	165	3.658	12:28:45.0	12:28:52.7	0	8s	+8	40°	16°
66	Tmp	165	4.098	12:29:25.7	12:29:27.5	0	2s	+2	22°	16°
67	Tmp	169	4.753	12:30:43.2	12:30:47.8	0	5s	+5	34°	16°
68	Tmp	170	4.982	12:31:04.4	12:31:08.3	0	4s	+4	29°	16°
69	Tmp	175	6.038	12:33:01.2	12:33:04.6	0	3s	+3	30°	16°
70	Tmp	175	6.412	12:33:42.0	12:33:45.8	0	4s	+4	34°	16°
71	Tmp	182	0.487	12:37:19.5	12:37:22.8	0	3s	+3	17°	16°
72	Tmp	185	0.853	12:38:17.9	12:38:26.6	0	9s	+9	38°	16°
73	Tmp	187	1.242	12:39:13.6	12:39:17.9	0	4s	+4	23°	16°
74	Tmp	189	1.515	12:39:55.8	12:39:56.6	0	1s	+1	16°	16°
75	Tmp	190	1.841	12:40:41.2	12:40:45.1	0	4s	+4	37°	16°
76	Tmp	192	2.080	12:41:19.1	12:41:21.8	0	3s	+3	26°	16°
77	Tmp	196	2.663	12:42:55.8	12:43:03.6	0	8s	+8	28°	16°
78	Tmp	199	3.567	12:44:38.9	12:44:45.3	0	6s	+6	29°	16°
79	Tmp	200	4.453	12:46:00.1	12:46:04.4	0	4s	+4	31°	16°
80	Tmp	203	4.998	12:47:01.1	12:47:05.9	0	5s	+5	32°	16°

Num 40 Pen 0 PCZ 5 Total PP 294 Col. Final 16°





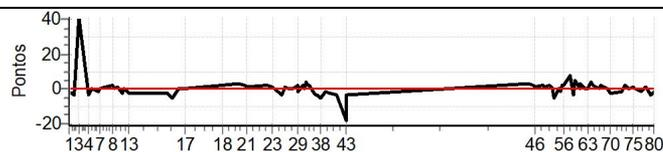
SALVADOR - BA - Mitsubishi MotorSports 2023

Performance Individual

PC	Tp	Trc	DistPC	Ideal	Passagem	Pen	Erro	Pontos	NoPC	AtePC
N u m	41	41 / Joao Oliveira Luna / Pricila Leal Lima								
		Cat / NL / Largada		LIGHT / 110 / 10:20:00						
		Salvador-BA				PAJERO TR4 FLEX 2.0 4X4 MT 5P				
PC	Tp	Trc	DistPC	Ideal	Passagem	Pen	Erro	Pontos	NoPC	AtePC
1	Tmp	2	0.217	11:00:28.9	11:00:27.5	0	1s	-1	6°	61°
2	Tmp	5	0.963	11:02:02.2	11:01:59.7	0	3s	-3	27°	31°
3	Tmp	7	1.734	11:03:31.6	11:04:13.0	0	41s	[+41]	56°	22°
4	Tmp	12	2.764	11:06:10.8	11:06:07.6	0	3s	-3	20°	21°
5	Tmp	14	3.244	11:07:20.3	11:07:20.2	0	0s	0	2°	15°
6	Tmp	16	3.966	11:09:05.0	11:09:03.8	0	1s	-1	6°	13°
7	Tmp	18	4.281	11:09:53.5	11:09:53.2	0	0s	0	1°	11°
8	Tmp	21	0.235	11:13:43.1	11:13:45.3	0	2s	+2	10°	9°
9	Tmp	21	0.582	11:14:17.8	11:14:18.0	0	0s	0	4°	8°
10	Tmp	25	1.107	11:15:12.7	11:15:13.9	0	1s	+1	12°	8°
11	Tmp	28	1.842	11:16:43.1	11:16:41.6	0	2s	-2	19°	8°
12	Tmp	30	2.073	11:17:14.6	11:17:14.3	0	0s	0	3°	8°
13	Tmp	34	2.567	11:18:24.4	11:18:22.6	0	2s	-2	18°	8°
14	Tmp	38	0.156	11:30:23.0	11:30:21.1	0	2s	-2	19°	8°
15	Tmp	38	0.786	11:31:38.6	11:31:33.9	0	5s	-5	29°	10°
16	Tmp	41	1.717	11:33:39.1	11:33:39.4	0	0s	0	2°	9°
17	Tmp	43	2.587	11:35:25.2	11:35:25.2	0	0s	0	2°	9°
18	Tmp	45	0.304	11:46:32.8	11:46:35.1	0	2s	+2	18°	9°
19	Tmp	50	1.496	11:51:45.2	11:51:48.6	0	3s	[+3]	14°	9°
20	Tmp	52	1.919	11:53:15.3	11:53:17.6	0	2s	+2	14°	8°
21	Tmp	53	2.144	11:53:47.0	11:53:48.4	0	1s	+1	5°	8°
22	Tmp	57	0.541	12:00:20.1	12:00:22.3	0	2s	+2	23°	8°
23	Tmp	59	1.174	12:01:39.3	12:01:40.5	0	1s	+1	14°	8°
24	Tmp	65	2.453	12:04:53.2	12:04:50.7	0	3s	-3	22°	9°
25	Tmp	66	2.685	12:05:31.0	12:05:32.3	0	1s	+1	7°	9°
26	Tmp	69	3.056	12:06:37.6	12:06:37.9	0	0s	0	1°	8°
27	Tmp	71	3.495	12:08:06.8	12:08:07.0	0	0s	0	1°	7°
28	Tmp	73	3.987	12:09:23.3	12:09:25.7	0	2s	+2	11°	7°
29	Tmp	74	4.168	12:09:45.1	12:09:44.6	0	1s	-1	7°	7°
30	Tmp	77	4.548	12:10:58.7	12:11:00.4	0	2s	+2	8°	6°
31	Tmp	79	4.708	12:11:18.9	12:11:18.8	0	0s	0	1°	6°
32	Tmp	81	4.896	12:11:56.4	12:12:00.8	0	4s	[+4]	12°	6°
33	Tmp	83	5.053	12:12:29.0	12:12:30.9	0	2s	+2	8°	6°
34	Tmp	83	5.190	12:12:49.5	12:12:51.2	0	2s	+2	9°	6°
35	Tmp	84	5.702	12:14:15.1	12:14:13.3	0	2s	-2	10°	6°
36	Tmp	85	5.858	12:14:43.8	12:14:41.3	0	3s	-3	17°	6°
37	Tmp	88	6.144	12:15:36.7	12:15:33.5	0	3s	-3	18°	6°
38	Tmp	91	6.398	12:16:25.0	12:16:20.3	0	5s	-5	21°	7°
39	Tmp	93	7.064	12:17:46.1	12:17:45.6	0	1s	-1	9°	7°
40	Tmp	96	7.692	12:19:19.5	12:19:17.9	0	2s	-2	18°	7°
41	Tmp	103	8.434	12:21:19.7	12:21:16.8	0	3s	-3	19°	7°
42	Tmp	111	9.126	12:23:54.3	12:23:36.0	0	18s	-18	35°	10°
43	Tmp	112	9.264	12:24:13.9	12:24:10.7	0	3s	-3	14°	11°
44	Tmp	118	0.839	13:18:52.0	13:18:55.4	0	3s	[+3]	16°	10°
45	Tmp	120	1.694	13:20:29.9	13:20:31.9	0	2s	+2	13°	10°
46	Tmp	122	1.963	13:21:02.9	13:21:04.0	0	1s	+1	4°	9°
47	Tmp	128	2.652	13:23:35.2	13:23:37.3	0	2s	+2	5°	8°
48	Tmp	129	2.965	13:24:09.5	13:24:10.2	0	1s	+1	7°	9°
49	Tmp	132	3.477	13:25:12.5	13:25:14.0	0	2s	+2	10°	9°
50	Tmp	134	3.736	13:25:43.8	13:25:44.6	0	1s	+1	2°	8°
51	Tmp	136	3.965	13:26:17.3	13:26:17.2	0	0s	0	1°	9°
52	Tmp	137	4.163	13:26:44.9	13:26:40.3	0	5s	-5	20°	9°

PC	Tp	Trc	DistPC	Ideal	Passagem	Pen	Erro	Pontos	NoPC	AtePC
53	Tmp	142	4.786	13:28:23.4	13:28:23.1	0	0s	0	1°	9°
54	Tmp	142	5.053	13:28:55.4	13:28:54.2	0	1s	-1	5°	9°
55	Tmp	143	5.309	13:29:28.0	13:29:29.9	0	2s	+2	15°	9°
56	Tmp	143	5.545	13:29:59.5	13:30:01.2	0	2s	+2	13°	10°
57	Tmp	146	0.116	13:31:33.9	13:31:42.1	0	8s	[+8]	31°	8°
58	Tmp	147	0.619	13:32:35.6	13:32:32.4	0	3s	-3	27°	9°
59	Tmp	150	0.854	13:33:02.6	13:33:07.4	0	5s	[+5]	31°	10°
60	Tmp	155	1.579	13:34:30.2	13:34:30.2	0	0s	0	2°	9°
61	Tmp	157	1.766	13:34:51.8	13:34:54.6	0	3s	[+3]	21°	10°
62	Tmp	159	2.216	13:35:54.8	13:35:54.6	0	0s	0	1°	9°
63	Tmp	161	2.906	13:37:17.5	13:37:17.6	0	0s	0	2°	9°
64	Tmp	163	3.209	13:37:54.6	13:37:58.6	0	4s	[+4]	33°	9°
65	Tmp	165	3.658	13:38:45.0	13:38:46.9	0	2s	+2	15°	9°
66	Tmp	165	4.098	13:39:25.7	13:39:26.7	0	1s	+1	13°	9°
67	Tmp	169	4.753	13:40:43.2	13:40:42.8	0	0s	0	1°	9°
68	Tmp	170	4.982	13:41:04.4	13:41:06.3	0	2s	+2	14°	9°
69	Tmp	175	6.038	13:43:01.2	13:43:01.3	0	0s	0	2°	9°
70	Tmp	175	6.412	13:43:42.0	13:43:40.1	0	2s	-2	15°	9°
71	Tmp	182	0.487	13:47:19.5	13:47:18.2	0	1s	-1	2°	9°
72	Tmp	185	0.853	13:48:17.9	13:48:20.0	0	2s	+2	7°	9°
73	Tmp	187	1.242	13:49:13.6	13:49:13.8	0	0s	0	1°	8°
74	Tmp	189	1.515	13:49:55.8	13:49:55.8	0	0s	0	1°	8°
75	Tmp	190	1.841	13:50:41.2	13:50:41.9	0	1s	+1	5°	8°
76	Tmp	192	2.080	13:51:19.1	13:51:18.9	0	0s	0	1°	7°
77	Tmp	196	2.663	13:52:55.8	13:52:54.7	0	1s	-1	3°	7°
78	Tmp	199	3.567	13:54:38.9	13:54:39.5	0	1s	+1	6°	6°
79	Tmp	200	4.453	13:56:00.1	13:55:57.2	0	3s	-3	22°	6°
80	Tmp	203	4.998	13:57:01.1	13:57:00.3	0	1s	-1	8°	6°

Num	41	Pen	0	PCZ	19	Total PP	122	Col. Final	6°
-----	----	-----	---	-----	----	----------	-----	------------	----





SALVADOR - BA - Mitsubishi MotorSports 2023

Performance Individual

PC	Tp	Trc	DistPC	Ideal	Passagem	Pen	Erro	Pontos	NoPC	AtePC	PC	Tp	Trc	DistPC	Ideal	Passagem	Pen	Erro	Pontos	NoPC	AtePC										
N u m	42	42 / Carlos Alessandro de Matos / Alba Suely Rocha da Costa										53	Tmp	142	4.786	12:20:23.4	12:20:25.3	0	2s	+2	14 °	7 °									
	8°	Cat / NL / Largada		LIGHT / 42 / 09:12:00								54	Tmp	142	5.053	12:20:55.4	12:20:57.8	0	2s	+2	18 °	7 °									
	Salvador-BA					L200 TRITON SAVANA 2.4 D 4X4 AT						55	Tmp	143	5.309	12:21:28.0	12:21:29.2	0	1s	+1	14 °	7 °									
PC	Tp	Trc	DistPC	Ideal	Passagem	Pen	Erro	Pontos	NoPC	AtePC	PC	Tp	Trc	DistPC	Ideal	Passagem	Pen	Erro	Pontos	NoPC	AtePC										
1	Tmp	2	0.217	09:52:28.9	09:52:30.1	0	1s	+1	11 °	8 °	56	Tmp	143	5.545	12:21:59.5	12:22:01.1	0	2s	+2	19 °	6 °										
2	Tmp	5	0.963	09:54:02.2	09:54:06.3	0	4s	+4	33 °	16 °	57	Tmp	146	0.116	12:23:33.9	12:23:36.6	0	3s	+3	16 °	6 °										
3	Tmp	7	1.734	09:55:31.6	09:55:31.8	0	0s	0	8 °	10 °	58	Tmp	147	0.619	12:24:35.6	12:24:34.5	0	1s	-1	17 °	6 °										
4	Tmp	12	2.764	09:58:10.8	09:58:21.0	0	10s	[+10]	35 °	18 °	59	Tmp	150	0.854	12:25:02.6	12:25:01.7	0	1s	-1	18 °	6 °										
5	Tmp	14	3.244	09:59:20.3	09:59:34.4	0	14s	[+14]	35 °	24 °	60	Tmp	155	1.579	12:26:30.2	12:26:29.8	0	0s	0	6 °	6 °										
6	Tmp	16	3.966	10:01:05.0	10:01:04.3	0	1s	-1	14 °	24 °	61	Tmp	157	1.766	12:26:51.8	12:26:51.7	0	0s	0	4 °	6 °										
7	Tmp	18	4.281	10:01:53.5	10:01:54.2	0	1s	+1	13 °	22 °	62	Tmp	159	2.216	12:27:54.8	12:27:54.5	0	0s	0	5 °	6 °										
8	Tmp	21	0.235	10:05:43.1	10:05:45.1	0	2s	+2	16 °	19 °	63	Tmp	161	2.906	12:29:17.5	12:29:15.8	0	2s	-2	26 °	6 °										
9	Tmp	21	0.582	10:06:17.8	10:06:16.2	0	2s	-2	28 °	17 °	64	Tmp	163	3.209	12:29:54.6	12:29:54.8	0	0s	0	6 °	6 °										
10	Tmp	25	1.107	10:07:12.7	10:07:12.4	0	0s	0	8 °	17 °	65	Tmp	165	3.658	12:30:45.0	12:30:46.3	0	1s	+1	14 °	6 °										
11	Tmp	28	1.842	10:08:43.1	10:08:41.3	0	2s	-2	28 °	12 °	66	Tmp	165	4.098	12:31:25.7	12:31:25.9	0	0s	0	11 °	6 °										
12	Tmp	30	2.073	10:09:14.6	10:09:12.5	0	2s	-2	20 °	12 °	67	Tmp	169	4.753	12:32:43.2	12:32:44.5	0	1s	+1	21 °	6 °										
13	Tmp	34	2.567	10:10:24.4	10:10:20.9	0	4s	-4	32 °	14 °	68	Tmp	170	4.982	12:33:04.4	12:33:05.8	0	1s	+1	13 °	6 °										
14	Tmp	38	0.156	10:22:23.0	10:22:23.9	0	1s	+1	16 °	12 °	69	Tmp	175	6.038	12:35:01.2	12:35:02.3	0	1s	+1	21 °	6 °										
15	Tmp	38	0.786	10:23:38.6	10:23:41.9	0	3s	+3	25 °	13 °	70	Tmp	175	6.412	12:35:42.0	12:35:43.6	0	2s	+2	27 °	6 °										
16	Tmp	41	1.717	10:25:39.1	10:25:42.1	0	3s	+3	28 °	14 °	71	Tmp	182	0.487	12:39:19.5	12:39:31.9	0	12s	[+12]	40 °	6 °										
17	Tmp	43	2.587	10:27:25.2	10:27:30.6	0	5s	[+5]	31 °	15 °	72	Tmp	185	0.853	12:40:17.9	12:40:20.6	0	3s	+3	19 °	6 °										
18	Tmp	45	0.304	10:38:32.8	10:38:32.4	0	0s	0	7 °	15 °	73	Tmp	187	1.242	12:41:13.6	12:41:17.6	0	4s	+4	22 °	6 °										
19	Tmp	50	1.496	10:43:45.2	10:43:49.4	0	4s	+4	24 °	14 °	74	Tmp	189	1.515	12:41:55.8	12:41:59.2	0	3s	+3	31 °	6 °										
20	Tmp	52	1.919	10:45:15.3	10:45:18.0	0	3s	+3	22 °	14 °	75	Tmp	190	1.841	12:42:41.2	12:42:44.9	0	4s	+4	36 °	6 °										
21	Tmp	53	2.144	10:45:47.0	10:45:49.2	0	2s	+2	16 °	13 °	76	Tmp	192	2.080	12:43:19.1	12:43:23.4	0	4s	+4	30 °	6 °										
22	Tmp	57	0.541	10:52:20.1	10:52:20.5	0	0s	0	10 °	13 °	77	Tmp	196	2.663	12:44:55.8	12:44:57.2	0	1s	+1	7 °	6 °										
23	Tmp	59	1.174	10:53:39.3	10:53:39.5	0	0s	0	9 °	13 °	78	Tmp	199	3.567	12:46:38.9	12:46:59.3	0	20s	[+20]	38 °	9 °										
24	Tmp	65	2.453	10:56:53.2	10:56:47.9	0	5s	-5	36 °	13 °	79	Tmp	200	4.453	12:48:00.1	12:48:02.2	0	2s	+2	21 °	8 °										
25	Tmp	66	2.685	10:57:31.0	10:57:31.7	0	1s	+1	15 °	13 °	80	Tmp	203	4.998	12:49:01.1	12:49:03.9	0	3s	+3	26 °	8 °										
26	Tmp	69	3.056	10:58:37.6	10:58:38.7	0	1s	+1	11 °	12 °	<table border="1" style="width: 100%; border-collapse: collapse;"> <tr> <td>Num</td><td>42</td><td>Pen</td><td>0</td><td>PCZ</td><td>14</td><td>Total PP</td><td>127</td><td>Col. Final</td><td>8°</td> </tr> </table>											Num	42	Pen	0	PCZ	14	Total PP	127	Col. Final	8°
Num	42	Pen	0	PCZ	14	Total PP	127	Col. Final	8°																						
27	Tmp	71	3.495	11:00:06.8	11:00:08.4	0	2s	+2	19 °	13 °																					
28	Tmp	73	3.987	11:01:23.3	11:01:24.5	0	1s	+1	8 °	10 °																					
29	Tmp	74	4.168	11:01:45.1	11:01:45.2	0	0s	0	5 °	10 °																					
30	Tmp	77	4.548	11:02:58.7	11:02:59.8	0	1s	+1	6 °	9 °																					
31	Tmp	79	4.708	11:03:18.9	11:03:21.5	0	3s	+3	16 °	9 °																					
32	Tmp	81	4.896	11:03:56.4	11:04:03.3	0	7s	[+7]	17 °	10 °																					
33	Tmp	83	5.053	11:04:29.0	11:04:34.1	0	5s	[+5]	17 °	10 °																					
34	Tmp	83	5.190	11:04:49.5	11:04:52.3	0	3s	+3	15 °	10 °																					
35	Tmp	84	5.702	11:06:15.1	11:06:20.1	0	5s	[+5]	21 °	10 °																					
36	Tmp	85	5.858	11:06:43.8	11:06:45.7	0	2s	+2	15 °	10 °																					
37	Tmp	88	6.144	11:07:36.7	11:07:40.8	0	4s	+4	23 °	10 °																					
38	Tmp	91	6.398	11:08:25.0	11:08:27.8	0	3s	+3	17 °	11 °																					
39	Tmp	93	7.064	11:09:46.1	11:09:48.8	0	3s	+3	28 °	11 °																					
40	Tmp	96	7.692	11:11:19.5	11:11:24.3	0	5s	+5	27 °	12 °																					
41	Tmp	103	8.434	11:13:19.7	11:13:22.0	0	2s	+2	15 °	11 °																					
42	Tmp	111	9.126	11:15:54.3	11:15:55.1	0	1s	+1	9 °	11 °																					
43	Tmp	112	9.264	11:16:13.9	11:16:13.2	0	1s	-1	8 °	9 °																					
44	Tmp	118	0.839	12:10:52.0	12:10:52.3	0	0s	0	4 °	9 °																					
45	Tmp	120	1.694	12:12:29.9	12:12:31.0	0	1s	+1	10 °	9 °																					
46	Tmp	122	1.963	12:13:02.9	12:13:04.6	0	2s	+2	17 °	7 °																					
47	Tmp	128	2.652	12:15:35.2	12:15:38.6	0	3s	+3	15 °	7 °																					
48	Tmp	129	2.965	12:16:09.5	12:16:09.9	0	0s	0	5 °	7 °																					
49	Tmp	132	3.477	12:17:12.5	12:17:12.8	0	0s	0	5 °	7 °																					
50	Tmp	134	3.736	12:17:43.8	12:17:45.0	0	1s	+1	8 °	7 °																					
51	Tmp	136	3.965	12:18:17.3	12:18:18.2	0	1s	+1	14 °	7 °																					
52	Tmp	137	4.163	12:18:44.9	12:18:47.1	0	2s	+2	9 °	7 °																					





SALVADOR - BA - Mitsubishi MotorSports 2023

Performance Individual

PC	Tp	Trc	DistPC	Ideal	Passagem	Pen	Erro	Pontos	NoPC	AtePC	PC	Tp	Trc	DistPC	Ideal	Passagem	Pen	Erro	Pontos	NoPC	AtePC									
N u m	43	43 / José Carlos Coutinho Neto / Ana Cardoso Santiago Coutinho										53	Tmp	142	4.786	12:21:23.4	12:21:31.3	0	8s	+8	31°	17°								
		Cat / NL / Largada		LIGHT / 43 / 09:13:00										54	Tmp	142	5.053	12:21:55.4	12:22:01.4	0	6s	+6	27°	17°						
	17°	Salvador-BA					L200 TRITON 3.2 DIESEL A/T					55	Tmp	143	5.309	12:22:28.0	12:22:34.2	0	6s	+6	27°	17°								
PC	Tp	Trc	DistPC	Ideal	Passagem	Pen	Erro	Pontos	NoPC	AtePC	PC	Tp	Trc	DistPC	Ideal	Passagem	Pen	Erro	Pontos	NoPC	AtePC									
1	Tmp	2	0.217	09:53:28.9	09:54:22.1	0	53s	[+53]	65°	55°	56	Tmp	143	5.545	12:22:59.5	12:23:06.5	0	7s	+7	28°	17°									
2	Tmp	5	0.963	09:55:02.2	09:55:34.5	0	32s	[+32]	59°	60°	57	Tmp	146	0.116	12:24:33.9	12:24:34.3	0	0s	0	4°	17°									
3	Tmp	7	1.734	09:56:31.6	09:56:34.8	0	3s	+3	29°	52°	58	Tmp	147	0.619	12:25:35.6	12:25:36.0	0	0s	0	6°	17°									
4	Tmp	12	2.764	09:59:10.8	09:58:57.8	0	13s	-13	37°	48°	59	Tmp	150	0.854	12:26:02.6	12:26:05.0	0	2s	+2	20°	17°									
5	Tmp	14	3.244	10:00:20.3	10:00:24.4	0	4s	+4	21°	37°	60	Tmp	155	1.579	12:27:30.2	12:27:32.2	0	2s	+2	19°	17°									
6	Tmp	16	3.966	10:02:05.0	10:02:12.4	0	7s	+7	30°	36°	61	Tmp	157	1.766	12:27:51.8	12:27:54.6	0	3s	+3	28°	17°									
7	Tmp	18	4.281	10:02:53.5	10:02:57.9	0	4s	+4	24°	33°	62	Tmp	159	2.216	12:28:54.8	12:28:55.9	0	1s	+1	15°	17°									
8	Tmp	21	0.235	10:06:43.1	10:06:52.5	0	9s	+9	36°	32°	63	Tmp	161	2.906	12:30:17.5	12:30:20.1	0	3s	+3	28°	17°									
9	Tmp	21	0.582	10:07:17.8	10:07:17.9	0	0s	0	13°	30°	64	Tmp	163	3.209	12:30:54.6	12:30:56.9	0	2s	+2	26°	17°									
10	Tmp	25	1.107	10:08:12.7	10:08:16.1	0	3s	+3	29°	30°	65	Tmp	165	3.658	12:31:45.0	12:31:49.4	0	4s	+4	27°	17°									
11	Tmp	28	1.842	10:09:43.1	10:09:42.1	0	1s	-1	16°	26°	66	Tmp	165	4.098	12:32:25.7	12:32:29.4	0	4s	+4	31°	17°									
12	Tmp	30	2.073	10:10:14.6	10:10:17.3	0	3s	+3	24°	26°	67	Tmp	169	4.753	12:33:43.2	12:33:48.9	0	6s	+6	37°	17°									
13	Tmp	34	2.567	10:11:24.4	10:11:23.0	0	1s	-1	17°	25°	68	Tmp	170	4.982	12:34:04.4	12:34:09.5	0	5s	+5	34°	17°									
14	Tmp	38	0.156	10:23:23.0	10:23:29.8	0	7s	+7	32°	28°	69	Tmp	175	6.038	12:36:01.2	12:36:05.2	0	4s	+4	33°	17°									
15	Tmp	38	0.786	10:24:38.6	10:24:33.0	0	6s	-6	33°	28°	70	Tmp	175	6.412	12:36:42.0	12:36:46.3	0	4s	+4	33°	17°									
16	Tmp	41	1.717	10:26:39.1	10:26:29.3	0	10s	-10	40°	28°	71	Tmp	182	0.487	12:40:19.5	12:40:17.1	0	2s	-2	10°	17°									
17	Tmp	43	2.587	10:28:25.2	10:28:21.7	0	4s	-4	30°	28°	72	Tmp	185	0.853	12:41:17.9	12:41:22.5	0	5s	+5	31°	17°									
18	Tmp	45	0.304	10:39:32.8	10:39:36.2	0	3s	+3	32°	27°	73	Tmp	187	1.242	12:42:13.6	12:42:19.0	0	5s	+5	29°	17°									
19	Tmp	50	1.496	10:44:45.2	10:44:53.2	0	8s	+8	35°	27°	74	Tmp	189	1.515	12:42:55.8	12:42:57.8	0	2s	+2	22°	17°									
20	Tmp	52	1.919	10:46:15.3	10:46:18.7	0	3s	+3	21°	24°	75	Tmp	190	1.841	12:43:41.2	12:43:43.2	0	2s	+2	21°	17°									
21	Tmp	53	2.144	10:46:47.0	10:46:51.2	0	4s	+4	26°	24°	76	Tmp	192	2.080	12:44:19.1	12:44:22.1	0	3s	+3	25°	17°									
22	Tmp	57	0.541	10:53:20.1	10:53:28.4	0	8s	+8	37°	24°	77	Tmp	196	2.663	12:45:55.8	12:46:00.3	0	5s	+5	24°	17°									
23	Tmp	59	1.174	10:54:39.3	10:54:40.6	0	1s	+1	24°	23°	78	Tmp	199	3.567	12:47:38.9	12:47:44.1	0	5s	+5	24°	17°									
24	Tmp	65	2.453	10:57:53.2	10:57:52.4	0	1s	-1	10°	23°	79	Tmp	200	4.453	12:49:00.1	12:49:04.0	0	4s	+4	30°	17°									
25	Tmp	66	2.685	10:58:31.0	10:58:31.7	0	1s	+1	14°	23°	80	Tmp	203	4.998	12:50:01.1	12:50:05.5	0	4s	+4	31°	17°									
26	Tmp	69	3.056	10:59:37.6	10:59:45.9	0	8s	+8	42°	23°	<table border="1" style="margin: auto;"> <tr> <td>Num</td><td>43</td><td>Pen</td><td>0</td><td>PCZ</td><td>4</td><td>Total PP</td><td>303</td><td>Col. Final</td><td>17°</td> </tr> </table>										Num	43	Pen	0	PCZ	4	Total PP	303	Col. Final	17°
Num	43	Pen	0	PCZ	4	Total PP	303	Col. Final	17°																					
27	Tmp	71	3.495	11:01:06.8	11:01:08.4	0	2s	+2	18°	23°																				
28	Tmp	73	3.987	11:02:23.3	11:02:39.5	0	16s	[+16]	44°	23°																				
29	Tmp	74	4.168	11:02:45.1	11:02:56.2	0	11s	[+11]	38°	23°																				
30	Tmp	77	4.548	11:03:58.7	11:04:11.0	0	12s	[+12]	38°	22°																				
31	Tmp	79	4.708	11:04:18.9	11:04:27.9	0	9s	+9	35°	22°																				
32	Tmp	81	4.896	11:04:56.4	11:05:18.5	0	22s	[+22]	29°	22°																				
33	Tmp	83	5.053	11:05:29.0	11:05:41.0	0	12s	[+12]	27°	22°																				
34	Tmp	83	5.190	11:05:49.5	11:05:58.9	0	9s	+9	22°	21°																				
35	Tmp	84	5.702	11:07:15.1	11:07:25.5	0	10s	[+10]	25°	22°																				
36	Tmp	85	5.858	11:07:43.8	11:07:49.7	0	6s	+6	23°	21°																				
37	Tmp	88	6.144	11:08:36.7	11:08:35.4	0	1s	-1	7°	19°																				
38	Tmp	91	6.398	11:09:25.0	11:09:26.4	0	1s	+1	12°	19°																				
39	Tmp	93	7.064	11:10:46.1	11:10:48.2	0	2s	+2	23°	19°																				
40	Tmp	96	7.692	11:12:19.5	11:12:19.6	0	0s	0	8°	19°																				
41	Tmp	103	8.434	11:14:19.7	11:14:21.5	0	2s	+2	14°	20°																				
42	Tmp	111	9.126	11:16:54.3	11:16:45.7	0	9s	-9	24°	20°																				
43	Tmp	112	9.264	11:17:13.9	11:17:18.0	0	4s	+4	20°	20°																				
44	Tmp	118	0.839	12:11:52.0	12:11:54.7	0	3s	+3	23°	20°																				
45	Tmp	120	1.694	12:13:29.9	12:13:33.2	0	3s	+3	23°	20°																				
46	Tmp	122	1.963	12:14:02.9	12:14:05.3	0	2s	+2	16°	19°																				
47	Tmp	128	2.652	12:16:35.2	12:16:42.4	0	7s	+7	26°	19°																				
48	Tmp	129	2.965	12:17:09.5	12:17:12.8	0	3s	+3	22°	19°																				
49	Tmp	132	3.477	12:18:12.5	12:18:15.6	0	3s	+3	19°	19°																				
50	Tmp	134	3.736	12:18:43.8	12:18:48.9	0	5s	+5	23°	17°																				
51	Tmp	136	3.965	12:19:17.3	12:19:23.0	0	6s	+6	23°	17°																				
52	Tmp	137	4.163	12:19:44.9	12:19:54.5	0	10s	+10	31°	17°																				





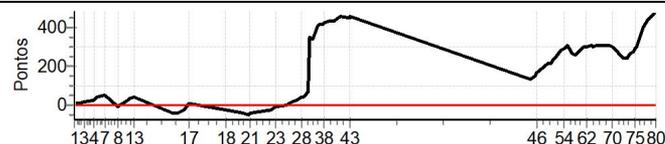
SALVADOR - BA - Mitsubishi MotorSports 2023

Performance Individual

PC	Tp	Trc	DistPC	Ideal	Passagem	Pen	Erro	Pontos	NoPC	AtePC
N u m	44	44 / Victor Araújo do Nascimento / Mihainuan de Sá Silva								
		Cat / NL / Largada LIGHT / 44 / 09:14:00								
		Salvador-BA				OUTLANDER 3.0 G V6				
PC	Tp	Trc	DistPC	Ideal	Passagem	Pen	Erro	Pontos	NoPC	AtePC
1	Tmp	2	0.217	09:54:28.9	09:54:40.1	0	11s	+11	51°	44°
2	Tmp	5	0.963	09:56:02.2	09:56:13.5	0	11s	+11	44°	50°
3	Tmp	7	1.734	09:57:31.6	09:57:46.5	0	15s	+15	47°	46°
4	Tmp	12	2.764	10:00:10.8	10:00:40.4	0	30s	+30	44°	44°
5	Tmp	14	3.244	10:01:20.3	10:02:05.7	0	45s	+45	46°	42°
6	Tmp	16	3.966	10:03:05.0	10:03:55.7	0	51s	+51	44°	44°
7	Tmp	18	4.281	10:03:53.5	10:04:41.4	0	48s	+48	43°	45°
8	Tmp	21	0.235	10:07:43.1	10:07:33.0	0	10s	-10	37°	42°
9	Tmp	21	0.582	10:08:17.8	10:08:16.9	0	1s	-1	22°	39°
10	Tmp	25	1.107	10:09:12.7	10:09:27.0	0	14s	+14	42°	39°
11	Tmp	28	1.842	10:10:43.1	10:11:10.9	0	28s	+28	46°	40°
12	Tmp	30	2.073	10:11:14.6	10:11:47.4	0	33s	+33	47°	43°
13	Tmp	34	2.567	10:12:24.4	10:13:06.7	0	42s	+42	49°	45°
14	Tmp	38	0.156	10:24:23.0	10:23:40.9	0	42s	-42	53°	45°
15	Tmp	38	0.786	10:25:38.6	10:24:57.9	0	41s	-41	53°	45°
16	Tmp	41	1.717	10:27:39.1	10:27:19.6	0	20s	-20	50°	45°
17	Tmp	43	2.587	10:29:25.2	10:29:36.9	0	12s	+12	42°	45°
18	Tmp	45	0.304	10:40:32.8	10:40:06.0	0	27s	-27	54°	46°
19	Tmp	50	1.496	10:45:45.2	10:45:05.1	0	40s	-40	57°	46°
20	Tmp	52	1.919	10:47:15.3	10:46:27.2	0	48s	-48	58°	47°
21	Tmp	53	2.144	10:47:47.0	10:47:08.5	0	39s	-39	52°	49°
22	Tmp	57	0.541	10:54:20.1	10:53:56.4	0	24s	-24	53°	49°
23	Tmp	59	1.174	10:55:39.3	10:55:29.6	0	10s	-10	37°	48°
24	Tmp	65	2.453	10:58:53.2	10:58:58.4	0	5s	+5	35°	47°
25	Tmp	66	2.685	10:59:31.0	10:59:41.4	0	10s	+10	45°	45°
26	Tmp	69	3.056	11:00:37.6	11:00:53.7	0	16s	+16	47°	45°
27	Tmp	71	3.495	11:02:06.8	11:02:34.2	0	27s	+27	47°	45°
28	Tmp	73	3.987	11:03:23.3	11:04:07.6	0	44s	+44	51°	45°
29	Tmp	74	4.168	11:03:45.1	11:04:32.4	0	47s	+47	51°	45°
30	Tmp	77	4.548	11:04:58.7	11:05:57.0	0	58s	+58	55°	44°
31	Tmp	79	4.708	11:05:18.9	11:06:25.9	0	1m07s	+67	55°	45°
32	Tmp	81	4.896	11:05:56.4	11:11:44.8	0	5m48s	+348	64°	44°
33	Tmp	83	5.053	11:06:29.0	11:12:10.7	0	5m42s	+342	64°	44°
34	Tmp	83	5.190	11:06:49.5	11:12:35.3	0	5m46s	+346	64°	43°
35	Tmp	84	5.702	11:08:15.1	11:15:06.1	0	6m51s	+411	61°	44°
36	Tmp	85	5.858	11:08:43.8	11:15:39.9	0	6m56s	+416	60°	48°
37	Tmp	88	6.144	11:09:36.7	11:16:35.3	0	6m59s	+419	61°	48°
38	Tmp	91	6.398	11:10:25.0	11:17:30.4	0	7m05s	+425	61°	49°
39	Tmp	93	7.064	11:11:46.1	11:18:56.8	0	7m11s	[+431]	61°	50°
40	Tmp	96	7.692	11:13:19.5	11:20:38.8	0	7m19s	[+439]	61°	52°
41	Tmp	103	8.434	11:15:19.7	11:22:57.6	0	7m38s	[+458]	62°	52°
42	Tmp	111	9.126	11:17:54.3	11:25:29.7	0	7m35s	[+455]	62°	52°
43	Tmp	112	9.264	11:18:13.9	11:25:56.6	0	7m43s	[+463]	62°	55°
44	Tmp	118	0.839	12:12:52.0	12:15:07.3	0	2m15s	+135	58°	55°
45	Tmp	120	1.694	12:14:29.9	12:17:00.3	0	2m30s	+150	57°	55°
46	Tmp	122	1.963	12:15:02.9	12:17:50.3	0	2m47s	+167	59°	55°
47	Tmp	128	2.652	12:17:35.2	12:21:05.0	0	3m30s	+210	59°	55°
48	Tmp	129	2.965	12:18:09.5	12:21:45.2	0	3m36s	+216	59°	55°
49	Tmp	132	3.477	12:19:12.5	12:22:54.9	0	3m42s	+222	61°	54°
50	Tmp	134	3.736	12:19:43.8	12:23:42.8	0	3m59s	+239	62°	54°
51	Tmp	136	3.965	12:20:17.3	12:24:21.4	0	4m04s	+244	62°	55°
52	Tmp	137	4.163	12:20:44.9	12:24:57.2	0	4m12s	+252	62°	55°

PC	Tp	Trc	DistPC	Ideal	Passagem	Pen	Erro	Pontos	NoPC	AtePC
53	Tmp	142	4.786	12:22:23.4	12:27:07.5	0	4m44s	+284	61°	56°
54	Tmp	142	5.053	12:22:55.4	12:27:45.8	0	4m50s	+290	61°	56°
55	Tmp	143	5.309	12:23:28.0	12:28:28.3	0	5m00s	+300	61°	56°
56	Tmp	143	5.545	12:23:59.5	12:29:05.7	0	5m06s	+306	62°	56°
57	Tmp	146	0.116	12:25:33.9	12:30:01.9	0	4m28s	+268	61°	58°
58	Tmp	147	0.619	12:26:35.6	12:30:56.2	0	4m21s	+261	62°	59°
59	Tmp	150	0.854	12:27:02.6	12:31:32.3	0	4m30s	+270	62°	58°
60	Tmp	155	1.579	12:28:30.2	12:33:27.4	0	4m57s	+297	62°	58°
61	Tmp	157	1.766	12:28:51.8	12:33:53.1	0	5m01s	+301	62°	58°
62	Tmp	159	2.216	12:29:54.8	12:34:58.0	0	5m03s	+303	62°	59°
63	Tmp	161	2.906	12:31:17.5	12:36:23.7	0	5m06s	+306	61°	58°
64	Tmp	163	3.209	12:31:54.6	12:36:57.9	0	5m03s	+303	61°	59°
65	Tmp	165	3.658	12:32:45.0	12:37:51.6	0	5m07s	+307	61°	59°
66	Tmp	165	4.098	12:33:25.7	12:38:34.8	0	5m09s	+309	61°	60°
67	Tmp	169	4.753	12:34:43.2	12:39:50.4	0	5m07s	+307	61°	60°
68	Tmp	170	4.982	12:35:04.4	12:40:15.3	0	5m11s	+311	61°	59°
69	Tmp	175	6.038	12:37:01.2	12:42:10.6	0	5m09s	+309	62°	59°
70	Tmp	175	6.412	12:37:42.0	12:42:47.3	0	5m05s	+305	62°	58°
71	Tmp	182	0.487	12:41:19.5	12:45:23.7	0	4m04s	+244	62°	59°
72	Tmp	185	0.853	12:42:17.9	12:46:19.1	0	4m01s	+241	61°	59°
73	Tmp	187	1.242	12:43:13.6	12:47:40.6	0	4m27s	+267	62°	59°
74	Tmp	189	1.515	12:43:55.8	12:48:35.9	0	4m40s	+280	62°	59°
75	Tmp	190	1.841	12:44:41.2	12:49:33.4	0	4m52s	+292	62°	59°
76	Tmp	192	2.080	12:45:19.1	12:50:17.4	0	4m58s	+298	62°	59°
77	Tmp	196	2.663	12:46:55.8	12:53:39.5	0	6m44s	+404	63°	59°
78	Tmp	199	3.567	12:48:38.9	12:56:02.7	0	7m24s	[+444]	64°	59°
79	Tmp	200	4.453	12:50:00.1	12:57:45.5	0	7m45s	[+465]	64°	59°
80	Tmp	203	4.998	12:51:01.1	12:59:06.5	0	8m05s	[+485]	64°	59°

Num 44 Pen 0 PCZ 0 Total PP 12821 Col. Final 59°





SALVADOR - BA - Mitsubishi MotorSports 2023

Performance Individual

PC	Tp	Trc	DistPC	Ideal	Passagem	Pen	Erro	Pontos	NoPC	AtePC	PC	Tp	Trc	DistPC	Ideal	Passagem	Pen	Erro	Pontos	NoPC	AtePC										
N u m	45	45 / Eduardo Penhalosa / Elaine Palacios Penhalosa																													
		Cat / NL / Largada			LIGHT / 45 / 09:15:00																										
		Salvador-BA									L200 TRITON SAVANA 2.4 D 4X4 AT																				
PC	Tp	Trc	DistPC	Ideal	Passagem	Pen	Erro	Pontos	NoPC	AtePC	PC	Tp	Trc	DistPC	Ideal	Passagem	Pen	Erro	Pontos	NoPC	AtePC										
1	Tmp	2	0.217	09:55:28.9	09:55:38.2	0	9s	+9	48 °	41 °	53	Tmp	142	4.786	12:23:23.4	12:23:56.6	0	33s	+33	41 °	41 °										
2	Tmp	5	0.963	09:57:02.2	09:57:22.1	0	20s	+20	51 °	48 °	54	Tmp	142	5.053	12:23:55.4	12:24:27.5	0	32s	+32	41 °	40 °										
3	Tmp	7	1.734	09:58:31.6	09:58:41.6	0	10s	+10	38 °	44 °	55	Tmp	143	5.309	12:24:28.0	12:25:07.9	0	40s	+40	43 °	39 °										
4	Tmp	12	2.764	10:01:10.8	10:02:46.2	0	1m35s	+95	55 °	45 °	56	Tmp	143	5.545	12:24:59.5	12:25:42.2	0	43s	+43	44 °	39 °										
5	Tmp	14	3.244	10:02:20.3	10:03:40.2	0	1m20s	+80	52 °	48 °	57	Tmp	146	0.116	12:26:33.9	12:26:37.9	0	4s	+4	19 °	39 °										
6	Tmp	16	3.966	10:04:05.0	10:05:06.3	0	1m01s	+61	48 °	48 °	58	Tmp	147	0.619	12:27:35.6	12:27:29.4	0	6s	-6	36 °	38 °										
7	Tmp	18	4.281	10:04:53.5	10:05:55.9	0	1m02s	+62	46 °	48 °	59	Tmp	150	0.854	12:28:02.6	12:27:58.1	0	5s	-5	33 °	37 °										
8	Tmp	21	0.235	10:08:43.1	10:08:50.7	0	8s	+8	33 °	48 °	60	Tmp	155	1.579	12:29:30.2	12:29:33.6	0	3s	+3	28 °	37 °										
9	Tmp	21	0.582	10:09:17.8	10:09:25.6	0	8s	+8	37 °	46 °	61	Tmp	157	1.766	12:29:51.8	12:29:56.5	0	5s	+5	34 °	37 °										
10	Tmp	25	1.107	10:10:12.7	10:10:13.0	0	0s	0	7 °	43 °	62	Tmp	159	2.216	12:30:54.8	12:30:59.6	0	5s	+5	34 °	37 °										
11	Tmp	28	1.842	10:11:43.1	10:11:42.3	0	1s	-1	15 °	41 °	63	Tmp	161	2.906	12:32:17.5	12:32:22.1	0	5s	+5	35 °	37 °										
12	Tmp	30	2.073	10:12:14.6	10:12:19.7	0	5s	+5	32 °	40 °	64	Tmp	163	3.209	12:32:54.6	12:32:54.1	0	1s	-1	19 °	37 °										
13	Tmp	34	2.567	10:13:24.4	10:13:24.3	0	0s	0	3 °	38 °	65	Tmp	165	3.658	12:33:45.0	12:33:40.3	0	5s	-5	32 °	37 °										
14	Tmp	38	0.156	10:25:23.0	10:25:25.8	0	3s	+3	26 °	38 °	66	Tmp	165	4.098	12:34:25.7	12:34:22.8	0	3s	-3	26 °	37 °										
15	Tmp	38	0.786	10:26:38.6	10:26:43.3	0	5s	+5	31 °	39 °	67	Tmp	169	4.753	12:35:43.2	12:35:33.8	0	9s	-9	44 °	37 °										
16	Tmp	41	1.717	10:28:39.1	10:28:57.9	0	19s	+19	48 °	39 °	68	Tmp	170	4.982	12:36:04.4	12:35:58.4	0	6s	-6	37 °	37 °										
17	Tmp	43	2.587	10:30:25.2	10:30:41.6	0	16s	+16	45 °	40 °	69	Tmp	175	6.038	12:38:01.2	12:37:48.2	0	13s	-13	43 °	37 °										
18	Tmp	45	0.304	10:41:32.8	10:41:49.2	0	16s	+16	47 °	40 °	70	Tmp	175	6.412	12:38:42.0	12:38:28.2	0	14s	-14	47 °	36 °										
19	Tmp	50	1.496	10:46:45.2	10:46:46.6	0	1s	+1	7 °	39 °	71	Tmp	182	0.487	12:42:19.5	12:42:09.2	0	10s	-10	37 °	36 °										
20	Tmp	52	1.919	10:48:15.3	10:48:07.4	0	8s	-8	30 °	40 °	72	Tmp	185	0.853	12:43:17.9	12:43:02.6	0	15s	-15	43 °	35 °										
21	Tmp	53	2.144	10:48:47.0	10:48:40.7	0	6s	-6	31 °	38 °	73	Tmp	187	1.242	12:44:13.6	12:44:16.6	0	3s	+3	15 °	35 °										
22	Tmp	57	0.541	10:55:20.1	10:55:40.9	0	21s	+21	49 °	38 °	74	Tmp	189	1.515	12:44:55.8	12:45:02.7	0	7s	+7	43 °	35 °										
23	Tmp	59	1.174	10:56:39.3	10:57:02.4	0	23s	+23	49 °	38 °	75	Tmp	190	1.841	12:45:41.2	12:45:48.6	0	7s	+7	42 °	35 °										
24	Tmp	65	2.453	10:59:53.2	10:59:55.4	0	2s	+2	21 °	38 °	76	Tmp	192	2.080	12:46:19.1	12:46:30.5	0	11s	+11	44 °	35 °										
25	Tmp	66	2.685	11:00:31.0	11:00:29.8	0	1s	-1	13 °	38 °	77	Tmp	196	2.663	12:47:55.8	12:48:14.0	0	18s	+18	39 °	36 °										
26	Tmp	69	3.056	11:01:37.6	11:01:32.4	0	5s	-5	35 °	38 °	78	Tmp	199	3.567	12:49:38.9	12:50:42.3	0	1m03s	+63	52 °	36 °										
27	Tmp	71	3.495	11:03:06.8	11:03:01.8	0	5s	-5	33 °	38 °	79	Tmp	200	4.453	12:51:00.1	12:51:47.9	0	48s	+48	48 °	36 °										
28	Tmp	73	3.987	11:04:23.3	11:04:24.3	0	1s	+1	7 °	37 °	80	Tmp	203	4.998	12:52:01.1	12:52:49.8	0	49s	+49	51 °	36 °										
29	Tmp	74	4.168	11:04:45.1	11:04:45.4	0	0s	0	4 °	37 °	<table border="1" style="margin: auto;"> <tr> <td>Num</td><td>45</td><td>Pen</td><td>0</td><td>PCZ</td><td>4</td><td>Total PP</td><td>1575</td><td>Col. Final</td><td>36°</td> </tr> </table>											Num	45	Pen	0	PCZ	4	Total PP	1575	Col. Final	36°
Num	45	Pen	0	PCZ	4	Total PP	1575	Col. Final	36°																						
30	Tmp	77	4.548	11:05:58.7	11:06:01.1	0	2s	+2	17 °	33 °																					
31	Tmp	79	4.708	11:06:18.9	11:06:30.2	0	11s	+11	36 °	31 °																					
32	Tmp	81	4.896	11:06:56.4	11:09:45.3	0	2m49s	[+169]	59 °	33 °																					
33	Tmp	83	5.053	11:07:29.0	11:10:13.7	0	2m45s	[+165]	58 °	35 °																					
34	Tmp	83	5.190	11:07:49.5	11:10:34.5	0	2m45s	[+165]	58 °	35 °																					
35	Tmp	84	5.702	11:09:15.1	11:11:41.4	0	2m26s	[+146]	52 °	37 °																					
36	Tmp	85	5.858	11:09:43.8	11:12:07.9	0	2m24s	[+144]	51 °	40 °																					
37	Tmp	88	6.144	11:10:36.7	11:12:55.8	0	2m19s	[+139]	52 °	40 °																					
38	Tmp	91	6.398	11:11:25.0	11:13:31.1	0	2m06s	[+126]	53 °	40 °																					
39	Tmp	93	7.064	11:12:46.1	11:14:53.2	0	2m07s	[+127]	55 °	42 °																					
40	Tmp	96	7.692	11:14:19.5	11:16:24.1	0	2m05s	+125	55 °	42 °																					
41	Tmp	103	8.434	11:16:19.7	11:18:25.5	0	2m06s	+126	54 °	43 °																					
42	Tmp	111	9.126	11:18:54.3	11:20:41.3	0	1m47s	+107	54 °	44 °																					
43	Tmp	112	9.264	11:19:13.9	11:21:07.2	0	1m53s	+113	54 °	45 °																					
44	Tmp	118	0.839	12:13:52.0	12:13:38.6	0	13s	-13	43 °	44 °																					
45	Tmp	120	1.694	12:15:29.9	12:15:30.0	0	0s	0	2 °	44 °																					
46	Tmp	122	1.963	12:16:02.9	12:16:06.2	0	3s	+3	25 °	44 °																					
47	Tmp	128	2.652	12:18:35.2	12:18:32.8	0	2s	-2	11 °	44 °																					
48	Tmp	129	2.965	12:19:09.5	12:19:16.9	0	7s	+7	28 °	44 °																					
49	Tmp	132	3.477	12:20:12.5	12:20:36.7	0	24s	+24	42 °	42 °																					
50	Tmp	134	3.736	12:20:43.8	12:21:11.5	0	28s	+28	43 °	42 °																					
51	Tmp	136	3.965	12:21:17.3	12:21:44.6	0	27s	+27	40 °	41 °																					
52	Tmp	137	4.163	12:21:44.9	12:22:17.6	0	33s	+33	44 °	41 °																					





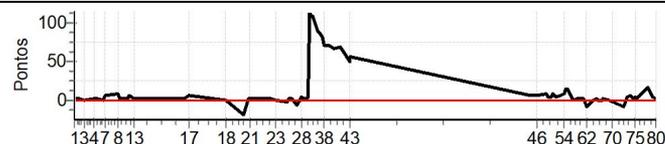
SALVADOR - BA - Mitsubishi MotorSports 2023

Performance Individual

PC	Tp	Trc	DistPC	Ideal	Passagem	Pen	Erro	Pontos	NoPC	AtePC
N u m	46	46 / Mario Luiz / Ana Rosemary Fernandes Pinto								
		Cat / NL / Largada		LIGHT / 46 / 09:16:00						
		Salvador-BA				L200 TRITON 3.2 DIESEL MT/GLS				
PC	Tp	Trc	DistPC	Ideal	Passagem	Pen	Erro	Pontos	NoPC	AtePC
1	Tmp	2	0.217	09:56:28.9	09:56:31.1	0	2s	+2	13°	10°
2	Tmp	5	0.963	09:58:02.2	09:58:03.0	0	1s	+1	15°	12°
3	Tmp	7	1.734	09:59:31.6	09:59:30.9	0	1s	-1	18°	13°
4	Tmp	12	2.764	10:02:10.8	10:02:11.8	0	1s	+1	15°	10°
5	Tmp	14	3.244	10:03:20.3	10:03:22.5	0	2s	+2	16°	11°
6	Tmp	16	3.966	10:05:05.0	10:05:04.4	0	1s	-1	13°	9°
7	Tmp	18	4.281	10:05:53.5	10:05:58.9	0	5s	+5	28°	10°
8	Tmp	21	0.235	10:09:43.1	10:09:50.3	0	7s	+7	31°	11°
9	Tmp	21	0.582	10:10:17.8	10:10:18.6	0	1s	+1	21°	11°
10	Tmp	25	1.107	10:11:12.7	10:11:14.8	0	2s	+2	26°	12°
11	Tmp	28	1.842	10:12:43.1	10:12:45.5	0	2s	+2	27°	11°
12	Tmp	30	2.073	10:13:14.6	10:13:20.0	0	5s	+5	31°	15°
13	Tmp	34	2.567	10:14:24.4	10:14:25.6	0	1s	+1	16°	13°
14	Tmp	38	0.156	10:26:23.0	10:26:23.6	0	1s	+1	15°	11°
15	Tmp	38	0.786	10:27:38.6	10:27:40.3	0	2s	+2	22°	12°
16	Tmp	41	1.717	10:29:39.1	10:29:41.4	0	2s	+2	23°	13°
17	Tmp	43	2.587	10:31:25.2	10:31:31.4	0	6s	+6	33°	13°
18	Tmp	45	0.304	10:42:32.8	10:42:32.9	0	0s	0	6°	13°
19	Tmp	50	1.496	10:47:45.2	10:47:25.9	0	19s	-19	44°	17°
20	Tmp	52	1.919	10:49:15.3	10:49:16.2	0	1s	+1	13°	16°
21	Tmp	53	2.144	10:49:47.0	10:49:48.6	0	2s	+2	15°	16°
22	Tmp	57	0.541	10:56:20.1	10:56:21.3	0	1s	+1	20°	16°
23	Tmp	59	1.174	10:57:39.3	10:57:38.9	0	0s	0	8°	15°
24	Tmp	65	2.453	11:00:53.2	11:00:50.5	0	3s	-3	25°	16°
25	Tmp	66	2.685	11:01:31.0	11:01:33.3	0	2s	+2	24°	16°
26	Tmp	69	3.056	11:02:37.6	11:02:38.6	0	1s	+1	10°	15°
27	Tmp	71	3.495	11:04:06.8	11:04:00.4	0	6s	-6	35°	14°
28	Tmp	73	3.987	11:05:23.3	11:05:25.9	0	3s	+3	19°	14°
29	Tmp	74	4.168	11:05:45.1	11:05:46.0	0	1s	+1	15°	13°
30	Tmp	77	4.548	11:06:58.7	11:07:00.7	0	2s	+2	16°	13°
31	Tmp	79	4.708	11:07:18.9	11:07:23.0	0	4s	+4	21°	14°
32	Tmp	81	4.896	11:07:56.4	11:09:50.4	0	1m54s	[+114]	54°	15°
33	Tmp	83	5.053	11:08:29.0	11:10:17.0	0	1m48s	[+108]	52°	15°
34	Tmp	83	5.190	11:08:49.5	11:10:36.5	0	1m47s	[+107]	52°	15°
35	Tmp	84	5.702	11:10:15.1	11:11:44.3	0	1m29s	[+89]	46°	16°
36	Tmp	85	5.858	11:10:43.8	11:12:10.0	0	1m26s	[+86]	45°	19°
37	Tmp	88	6.144	11:11:36.7	11:12:57.7	0	1m21s	[+81]	46°	22°
38	Tmp	91	6.398	11:12:25.0	11:13:35.1	0	1m10s	[+70]	43°	26°
39	Tmp	93	7.064	11:13:46.1	11:14:55.8	0	1m10s	[+70]	48°	28°
40	Tmp	96	7.692	11:15:19.5	11:16:26.7	0	1m07s	+67	49°	29°
41	Tmp	103	8.434	11:17:19.7	11:18:27.5	0	1m08s	+68	48°	30°
42	Tmp	111	9.126	11:19:54.3	11:20:43.6	0	49s	+49	49°	31°
43	Tmp	112	9.264	11:20:13.9	11:21:09.0	0	55s	+55	48°	32°
44	Tmp	118	0.839	12:14:52.0	12:14:56.7	0	5s	+5	33°	32°
45	Tmp	120	1.694	12:16:29.9	12:16:35.7	0	6s	+6	34°	32°
46	Tmp	122	1.963	12:17:02.9	12:17:09.3	0	6s	+6	33°	32°
47	Tmp	128	2.652	12:19:35.2	12:19:44.3	0	9s	+9	34°	32°
48	Tmp	129	2.965	12:20:09.5	12:20:12.9	0	3s	+3	21°	31°
49	Tmp	132	3.477	12:21:12.5	12:21:16.8	0	4s	+4	21°	30°
50	Tmp	134	3.736	12:21:43.8	12:21:50.6	0	7s	+7	29°	28°
51	Tmp	136	3.965	12:22:17.3	12:22:22.4	0	5s	+5	22°	29°
52	Tmp	137	4.163	12:22:44.9	12:22:48.8	0	4s	+4	18°	29°

PC	Tp	Trc	DistPC	Ideal	Passagem	Pen	Erro	Pontos	NoPC	AtePC
53	Tmp	142	4.786	12:24:23.4	12:24:28.0	0	5s	+5	23°	29°
54	Tmp	142	5.053	12:24:55.4	12:25:03.8	0	8s	+8	29°	28°
55	Tmp	143	5.309	12:25:28.0	12:25:43.2	0	15s	+15	35°	28°
56	Tmp	143	5.545	12:25:59.5	12:26:14.4	0	15s	+15	34°	28°
57	Tmp	146	0.116	12:27:33.9	12:27:35.3	0	1s	+1	7°	28°
58	Tmp	147	0.619	12:28:35.6	12:28:34.6	0	1s	-1	16°	28°
59	Tmp	150	0.854	12:29:02.6	12:29:03.6	0	1s	+1	17°	28°
60	Tmp	155	1.579	12:30:30.2	12:30:32.0	0	2s	+2	18°	28°
61	Tmp	157	1.766	12:30:51.8	12:30:52.6	0	1s	+1	15°	28°
62	Tmp	159	2.216	12:31:54.8	12:31:46.2	0	9s	-9	40°	28°
63	Tmp	161	2.906	12:33:17.5	12:33:15.8	0	2s	-2	25°	28°
64	Tmp	163	3.209	12:33:54.6	12:33:54.1	0	1s	-1	18°	28°
65	Tmp	165	3.658	12:34:45.0	12:34:46.2	0	1s	+1	13°	28°
66	Tmp	165	4.098	12:35:25.7	12:35:25.4	0	0s	0	10°	28°
67	Tmp	169	4.753	12:36:43.2	12:36:43.4	0	0s	0	5°	28°
68	Tmp	170	4.982	12:37:04.4	12:37:05.2	0	1s	+1	12°	28°
69	Tmp	175	6.038	12:39:01.2	12:38:59.8	0	1s	-1	20°	28°
70	Tmp	175	6.412	12:39:42.0	12:39:40.3	0	2s	-2	26°	27°
71	Tmp	182	0.487	12:43:19.5	12:43:10.1	0	9s	-9	35°	26°
72	Tmp	185	0.853	12:44:17.9	12:44:20.6	0	3s	+3	18°	25°
73	Tmp	187	1.242	12:45:13.6	12:45:18.7	0	5s	+5	28°	25°
74	Tmp	189	1.515	12:45:55.8	12:45:57.2	0	1s	+1	15°	25°
75	Tmp	190	1.841	12:46:41.2	12:46:44.0	0	3s	+3	30°	25°
76	Tmp	192	2.080	12:47:19.1	12:47:20.5	0	1s	+1	12°	25°
77	Tmp	196	2.663	12:48:55.8	12:49:05.7	0	10s	+10	31°	25°
78	Tmp	199	3.567	12:50:38.9	12:50:55.7	0	17s	+17	37°	25°
79	Tmp	200	4.453	12:52:00.1	12:52:02.9	0	3s	+3	29°	24°
80	Tmp	203	4.998	12:53:01.1	12:53:02.1	0	1s	+1	16°	23°

Num	46	Pen	0	PCZ	4	Total PP	494	Col. Final	23°
-----	----	-----	---	-----	---	----------	-----	------------	-----





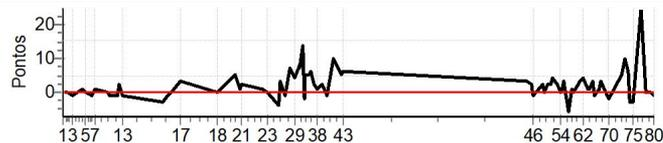
SALVADOR - BA - Mitsubishi MotorSports 2023

Performance Individual

PC	Tp	Trc	DistPC	Ideal	Passagem	Pen	Erro	Pontos	NoPC	AtePC
N u m	47	47 / Deoclecio Graciano / Alexandre Machado								
		Cat / NL / Largada		LIGHT / 47 / 09:17:00						
		Salvador-BA				L200 TRITON SPORT HPE				
PC	Tp	Trc	DistPC	Ideal	Passagem	Pen	Erro	Pontos	NoPC	AtePC
1	Tmp	2	0.217	09:57:28.9	09:57:28.9	0	0s	0	2°	2°
2	Tmp	5	0.963	09:59:02.2	09:59:02.4	0	0s	0	9°	2°
3	Tmp	7	1.734	10:00:31.6	10:00:31.1	0	1s	-1	17°	3°
4	Tmp	12	2.764	10:03:10.8	10:03:11.7	0	1s	+1	14°	2°
5	Tmp	14	3.244	10:04:20.3	10:04:20.3	0	0s	0	8°	1°
6	Tmp	16	3.966	10:06:05.0	10:06:04.5	0	1s	-1	12°	3°
7	Tmp	18	4.281	10:06:53.5	10:06:54.6	0	1s	+1	12°	3°
8	Tmp	21	0.235	10:10:43.1	10:10:42.8	0	0s	0	3°	2°
9	Tmp	21	0.582	10:11:17.8	10:11:16.6	0	1s	-1	20°	2°
10	Tmp	25	1.107	10:12:12.7	10:12:11.7	0	1s	-1	16°	3°
11	Tmp	28	1.842	10:13:43.1	10:13:42.0	0	1s	-1	14°	5°
12	Tmp	30	2.073	10:14:14.6	10:14:16.4	0	2s	+2	19°	3°
13	Tmp	34	2.567	10:15:24.4	10:15:23.3	0	1s	-1	15°	3°
14	Tmp	38	0.156	10:27:23.0	10:27:20.0	0	3s	-3	25°	5°
15	Tmp	38	0.786	10:28:38.6	10:28:37.8	0	1s	-1	15°	5°
16	Tmp	41	1.717	10:30:39.1	10:30:40.5	0	1s	+1	18°	5°
17	Tmp	43	2.587	10:32:25.2	10:32:28.6	0	3s	+3	27°	5°
18	Tmp	45	0.304	10:43:32.8	10:43:32.5	0	0s	0	5°	5°
19	Tmp	50	1.496	10:48:45.2	10:48:50.6	0	5s	+5	27°	5°
20	Tmp	52	1.919	10:50:15.3	10:50:16.1	0	1s	+1	12°	4°
21	Tmp	53	2.144	10:50:47.0	10:50:49.4	0	2s	+2	14°	4°
22	Tmp	57	0.541	10:57:20.1	10:57:20.8	0	1s	+1	19°	5°
23	Tmp	59	1.174	10:58:39.3	10:58:39.6	0	0s	0	7°	5°
24	Tmp	65	2.453	11:01:53.2	11:01:49.6	0	4s	-4	30°	6°
25	Tmp	66	2.685	11:02:31.0	11:02:34.3	0	3s	+3	35°	6°
26	Tmp	69	3.056	11:03:37.6	11:03:36.7	0	1s	-1	9°	6°
27	Tmp	71	3.495	11:05:06.8	11:05:13.9	0	7s	[+7]	39°	6°
28	Tmp	73	3.987	11:06:23.3	11:06:28.4	0	5s	+5	27°	6°
29	Tmp	74	4.168	11:06:45.1	11:06:49.5	0	4s	+4	28°	6°
30	Tmp	77	4.548	11:07:58.7	11:08:07.1	0	8s	[+8]	35°	7°
31	Tmp	79	4.708	11:08:18.9	11:08:26.0	0	7s	[+7]	29°	7°
32	Tmp	81	4.896	11:08:56.4	11:09:10.3	0	14s	[+14]	23°	8°
33	Tmp	83	5.053	11:09:29.0	11:09:27.5	0	2s	-2	11°	8°
34	Tmp	83	5.190	11:09:49.5	11:09:54.6	0	5s	+5	17°	9°
35	Tmp	84	5.702	11:11:15.1	11:11:19.6	0	5s	+5	20°	9°
36	Tmp	85	5.858	11:11:43.8	11:11:50.2	0	6s	[+6]	22°	9°
37	Tmp	88	6.144	11:12:36.7	11:12:38.4	0	2s	+2	16°	9°
38	Tmp	91	6.398	11:13:25.0	11:13:26.0	0	1s	+1	11°	9°
39	Tmp	93	7.064	11:14:46.1	11:14:48.3	0	2s	+2	22°	9°
40	Tmp	96	7.692	11:16:19.5	11:16:18.7	0	1s	-1	15°	9°
41	Tmp	103	8.434	11:18:19.7	11:18:29.5	0	10s	[+10]	32°	10°
42	Tmp	111	9.126	11:20:54.3	11:20:59.1	0	5s	+5	19°	9°
43	Tmp	112	9.264	11:21:13.9	11:21:19.7	0	6s	+6	25°	10°
44	Tmp	118	0.839	12:15:52.0	12:15:55.0	0	3s	+3	22°	11°
45	Tmp	120	1.694	12:17:29.9	12:17:31.6	0	2s	+2	17°	11°
46	Tmp	122	1.963	12:18:02.9	12:18:01.6	0	1s	-1	11°	11°
47	Tmp	128	2.652	12:20:35.2	12:20:36.8	0	2s	+2	10°	9°
48	Tmp	129	2.965	12:21:09.5	12:21:09.1	0	0s	0	4°	8°
49	Tmp	132	3.477	12:22:12.5	12:22:14.5	0	2s	+2	15°	8°
50	Tmp	134	3.736	12:22:43.8	12:22:45.9	0	2s	+2	17°	9°
51	Tmp	136	3.965	12:23:17.3	12:23:19.4	0	2s	+2	17°	8°
52	Tmp	137	4.163	12:23:44.9	12:23:49.3	0	4s	+4	17°	8°

PC	Tp	Trc	DistPC	Ideal	Passagem	Pen	Erro	Pontos	NoPC	AtePC
53	Tmp	142	4.786	12:25:23.4	12:25:25.8	0	2s	+2	13°	8°
54	Tmp	142	5.053	12:25:55.4	12:25:55.8	0	0s	0	2°	8°
55	Tmp	143	5.309	12:26:28.0	12:26:29.4	0	1s	+1	13°	8°
56	Tmp	143	5.545	12:26:59.5	12:27:02.5	0	3s	+3	21°	8°
57	Tmp	146	0.116	12:28:33.9	12:28:27.8	0	6s	-6	30°	10°
58	Tmp	147	0.619	12:29:35.6	12:29:36.9	0	1s	+1	15°	10°
59	Tmp	150	0.854	12:30:02.6	12:30:02.7	0	0s	0	8°	9°
60	Tmp	155	1.579	12:31:30.2	12:31:32.5	0	2s	+2	17°	10°
61	Tmp	157	1.766	12:31:51.8	12:31:55.2	0	3s	+3	27°	9°
62	Tmp	159	2.216	12:32:54.8	12:32:58.7	0	4s	+4	29°	10°
63	Tmp	161	2.906	12:34:17.5	12:34:18.4	0	1s	+1	20°	10°
64	Tmp	163	3.209	12:34:54.6	12:34:55.9	0	1s	+1	17°	10°
65	Tmp	165	3.658	12:35:45.0	12:35:48.0	0	3s	+3	24°	10°
66	Tmp	165	4.098	12:36:25.7	12:36:24.9	0	1s	-1	19°	10°
67	Tmp	169	4.753	12:37:43.2	12:37:44.6	0	1s	+1	20°	10°
68	Tmp	170	4.982	12:38:04.4	12:38:07.7	0	3s	+3	26°	10°
69	Tmp	175	6.038	12:40:01.2	12:39:59.8	0	1s	-1	19°	10°
70	Tmp	175	6.412	12:40:42.0	12:40:39.7	0	2s	-2	25°	10°
71	Tmp	182	0.487	12:44:19.5	12:44:24.9	0	5s	+5	30°	10°
72	Tmp	185	0.853	12:45:17.9	12:45:27.9	0	10s	[+10]	39°	10°
73	Tmp	187	1.242	12:46:13.6	12:46:19.7	0	6s	+6	33°	10°
74	Tmp	189	1.515	12:46:55.8	12:46:53.2	0	3s	-3	30°	10°
75	Tmp	190	1.841	12:47:41.2	12:47:38.0	0	3s	-3	29°	10°
76	Tmp	192	2.080	12:48:19.1	12:48:21.0	0	2s	+2	17°	10°
77	Tmp	196	2.663	12:49:55.8	12:50:21.2	0	25s	[+25]	42°	10°
78	Tmp	199	3.567	12:51:38.9	12:51:39.1	0	0s	0	3°	10°
79	Tmp	200	4.453	12:53:00.1	12:53:00.5	0	0s	0	4°	10°
80	Tmp	203	4.998	12:54:01.1	12:54:00.6	0	1s	-1	15°	10°

Num 47 Pen 0 PCZ 11 Total PP 146 Col. Final 10°





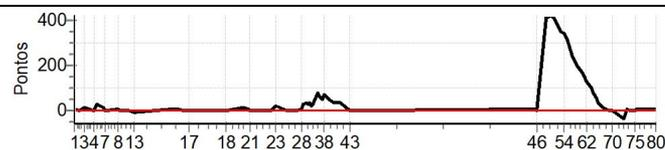
SALVADOR - BA - Mitsubishi MotorSports 2023

Performance Individual

PC	Tp	Trc	DistPC	Ideal	Passagem	Pen	Erro	Pontos	NoPC	AtePC
N u m	49	49 / Ramon Silva Martins / Luis Lopes								
		Cat / NL / Largada		LIGHT / 49 / 09:19:00						
		Salvador-BA				L200 TRITON 3.2 DIESEL A/T				
PC	Tp	Trc	DistPC	Ideal	Passagem	Pen	Erro	Pontos	NoPC	AtePC
1	Tmp	2	0.217	09:59:28.9	09:59:37.1	0	8s	+8	43°	36°
2	Tmp	5	0.963	10:01:02.2	10:01:02.9	0	1s	+1	14°	17°
3	Tmp	7	1.734	10:02:31.6	10:02:44.8	0	13s	+13	45°	35°
4	Tmp	12	2.764	10:05:10.8	10:05:12.0	0	1s	+1	13°	28°
5	Tmp	14	3.244	10:06:20.3	10:06:44.7	0	24s	+24	38°	31°
6	Tmp	16	3.966	10:08:05.0	10:08:19.6	0	15s	+15	33°	32°
7	Tmp	18	4.281	10:08:53.5	10:08:52.3	0	1s	-1	11°	29°
8	Tmp	21	0.235	10:12:43.1	10:12:47.3	0	4s	+4	21°	27°
9	Tmp	21	0.582	10:13:17.8	10:13:18.0	0	0s	0	12°	26°
10	Tmp	25	1.107	10:14:12.7	10:14:13.0	0	0s	0	6°	24°
11	Tmp	28	1.842	10:15:43.1	10:15:41.5	0	2s	-2	26°	21°
12	Tmp	30	2.073	10:16:14.6	10:16:13.7	0	1s	-1	11°	19°
13	Tmp	34	2.567	10:17:24.4	10:17:17.7	0	7s	-7	38°	22°
14	Tmp	38	0.156	10:29:23.0	10:29:26.3	0	3s	+3	24°	21°
15	Tmp	38	0.786	10:30:38.6	10:30:43.5	0	5s	+5	30°	20°
16	Tmp	41	1.717	10:32:39.1	10:32:37.5	0	2s	-2	22°	20°
17	Tmp	43	2.587	10:34:25.2	10:34:26.6	0	1s	+1	16°	19°
18	Tmp	45	0.304	10:45:32.8	10:45:28.7	0	4s	-4	35°	19°
19	Tmp	50	1.496	10:50:45.2	10:50:54.1	0	9s	+9	37°	20°
20	Tmp	52	1.919	10:52:15.3	10:52:20.4	0	5s	+5	26°	20°
21	Tmp	53	2.144	10:52:47.0	10:52:48.4	0	1s	+1	11°	18°
22	Tmp	57	0.541	10:59:20.1	10:59:19.8	0	0s	0	9°	18°
23	Tmp	59	1.174	11:00:39.3	11:00:59.0	0	20s	+20	45°	20°
24	Tmp	65	2.453	11:03:53.2	11:03:51.5	0	2s	-2	20°	19°
25	Tmp	66	2.685	11:04:31.0	11:04:31.3	0	0s	0	5°	19°
26	Tmp	69	3.056	11:05:37.6	11:05:38.0	0	0s	0	6°	19°
27	Tmp	71	3.495	11:07:06.8	11:07:06.3	0	1s	-1	11°	19°
28	Tmp	73	3.987	11:08:23.3	11:08:26.7	0	3s	+3	18°	19°
29	Tmp	74	4.168	11:08:45.1	11:09:10.4	0	25s	+25	48°	19°
30	Tmp	77	4.548	11:09:58.7	11:10:34.0	0	35s	+35	49°	20°
31	Tmp	79	4.708	11:10:18.9	11:10:48.1	0	29s	+29	49°	21°
32	Tmp	81	4.896	11:10:56.4	11:11:28.5	0	32s	+32	34°	21°
33	Tmp	83	5.053	11:11:29.0	11:11:50.0	0	21s	+21	32°	21°
34	Tmp	83	5.190	11:11:49.5	11:12:12.7	0	23s	+23	33°	23°
35	Tmp	84	5.702	11:13:15.1	11:14:30.7	0	1m16s	+76	43°	24°
36	Tmp	85	5.858	11:13:43.8	11:14:49.1	0	1m05s	+65	40°	23°
37	Tmp	88	6.144	11:14:36.7	11:15:26.8	0	50s	+50	40°	23°
38	Tmp	91	6.398	11:15:25.0	11:16:37.0	0	1m12s	+72	44°	24°
39	Tmp	93	7.064	11:16:46.1	11:17:30.3	0	44s	+44	39°	26°
40	Tmp	96	7.692	11:18:19.5	11:18:51.4	0	32s	+32	39°	26°
41	Tmp	103	8.434	11:20:19.7	11:20:55.2	0	36s	+36	41°	27°
42	Tmp	111	9.126	11:22:54.3	11:22:50.1	0	4s	-4	17°	27°
43	Tmp	112	9.264	11:23:13.9	11:23:13.1	0	1s	-1	7°	27°
44	Tmp	118	0.839	12:17:52.0	12:17:54.8	0	3s	+3	21°	27°
45	Tmp	120	1.694	12:19:29.9	12:19:33.1	0	3s	+3	22°	26°
46	Tmp	122	1.963	12:20:02.9	12:20:03.8	0	1s	+1	10°	26°
47	Tmp	128	2.652	12:22:35.2	12:29:33.2	0	6m58s	[+418]	61°	27°
48	Tmp	129	2.965	12:23:09.5	12:30:00.3	0	6m51s	[+411]	61°	28°
49	Tmp	132	3.477	12:24:12.5	12:31:08.5	0	6m56s	[+416]	64°	28°
50	Tmp	134	3.736	12:24:43.8	12:31:34.9	0	6m51s	[+411]	65°	29°
51	Tmp	136	3.965	12:25:17.3	12:31:58.0	0	6m41s	[+401]	64°	30°
52	Tmp	137	4.163	12:25:44.9	12:32:14.2	0	6m29s	[+389]	64°	31°

PC	Tp	Trc	DistPC	Ideal	Passagem	Pen	Erro	Pontos	NoPC	AtePC
53	Tmp	142	4.786	12:27:23.4	12:33:13.2	0	5m50s	[+350]	64°	36°
54	Tmp	142	5.053	12:27:55.4	12:33:32.6	0	5m37s	[+337]	64°	39°
55	Tmp	143	5.309	12:28:28.0	12:33:53.2	0	5m25s	+325	63°	43°
56	Tmp	143	5.545	12:28:59.5	12:34:11.5	0	5m12s	+312	63°	42°
57	Tmp	146	0.116	12:30:33.9	12:34:33.5	0	4m00s	+240	59°	43°
58	Tmp	147	0.619	12:31:35.6	12:35:03.1	0	3m28s	+208	58°	44°
59	Tmp	150	0.854	12:32:02.6	12:35:20.9	0	3m18s	+198	58°	45°
60	Tmp	155	1.579	12:33:30.2	12:36:17.1	0	2m47s	+167	58°	45°
61	Tmp	157	1.766	12:33:51.8	12:36:29.2	0	2m37s	+157	58°	45°
62	Tmp	159	2.216	12:34:54.8	12:36:59.2	0	2m04s	+124	57°	45°
63	Tmp	161	2.906	12:36:17.5	12:37:51.5	0	1m34s	+94	56°	46°
64	Tmp	163	3.209	12:36:54.6	12:38:09.6	0	1m15s	+75	56°	46°
65	Tmp	165	3.658	12:37:45.0	12:38:38.4	0	53s	+53	49°	46°
66	Tmp	165	4.098	12:38:25.7	12:39:00.4	0	35s	+35	49°	46°
67	Tmp	169	4.753	12:39:43.2	12:39:57.3	0	14s	+14	45°	46°
68	Tmp	170	4.982	12:40:04.4	12:40:17.2	0	13s	+13	46°	46°
69	Tmp	175	6.038	12:42:01.2	12:41:59.6	0	2s	-2	27°	46°
70	Tmp	175	6.412	12:42:42.0	12:42:39.9	0	2s	-2	24°	45°
71	Tmp	182	0.487	12:46:19.5	12:45:41.6	0	38s	-38	52°	45°
72	Tmp	185	0.853	12:47:17.9	12:47:22.2	0	4s	+4	25°	44°
73	Tmp	187	1.242	12:48:13.6	12:48:14.0	0	0s	0	3°	44°
74	Tmp	189	1.515	12:48:55.8	12:48:54.9	0	1s	-1	14°	44°
75	Tmp	190	1.841	12:49:41.2	12:49:42.4	0	1s	+1	9°	44°
76	Tmp	192	2.080	12:50:19.1	12:50:22.2	0	3s	+3	24°	44°
77	Tmp	196	2.663	12:51:55.8	12:51:58.9	0	3s	+3	18°	44°
78	Tmp	199	3.567	12:53:38.9	12:53:41.7	0	3s	+3	15°	44°
79	Tmp	200	4.453	12:55:00.1	12:55:03.3	0	3s	+3	28°	44°
80	Tmp	203	4.998	12:56:01.1	12:56:04.0	0	3s	+3	25°	44°

Num 49 **Pen** 0 **PCZ** 6 **Total PP** 2763 **Col. Final** 44°





SALVADOR - BA - Mitsubishi MotorSports 2023

Performance Individual

PC	Tp	Trc	DistPC	Ideal	Passagem	Pen	Erro	Pontos	NoPC	AtePC	PC	Tp	Trc	DistPC	Ideal	Passagem	Pen	Erro	Pontos	NoPC	AtePC	
N u m	50	50 / César Castro Brasileiro Borges / Guilherme Farias																				
		Cat / NL / Largada LIGHT / 50 / 09:20:00																				
		Salvador-BA L200 triton Sport HPE S																				
1	Tmp	2	0.217	10:00:28.9	10:00:36.7	0	8s	+8	42°	35°	53	Tmp	142	4.786	12:28:23.4	12:42:28.6	0	14m05s	[+600]	70°	40°	
2	Tmp	5	0.963	10:02:02.2	10:02:12.8	0	11s	+11	43°	44°	54	Tmp	142	5.053	12:28:55.4	12:42:59.7	0	14m04s	[+600]	70°	42°	
3	Tmp	7	1.734	10:03:31.6	10:03:52.0	0	20s	+20	50°	45°	55	Tmp	143	5.309	12:29:28.0	12:43:28.6	0	14m01s	[+600]	70°	42°	
4	Tmp	12	2.764	10:06:10.8	10:08:28.8	0	2m18s	+138	62°	46°	56	Tmp	143	5.545	12:29:59.5	12:44:06.0	0	14m07s	[+600]	70°	44°	
5	Tmp	14	3.244	10:07:20.3	10:09:42.5	0	2m22s	+142	62°	56°	57	Tmp	146	0.116	12:31:33.9	12:46:14.5	0	14m41s	[+600]	69°	46°	
6	Tmp	16	3.966	10:09:05.0	10:11:41.2	0	2m36s	+156	63°	58°	58	Tmp	147	0.619	12:32:35.6	12:47:20.3	0	14m45s	+600	69°	47°	
7	Tmp	18	4.281	10:09:53.5	10:12:29.9	0	2m36s	+156	62°	59°	59	Tmp	150	0.854	12:33:02.6	12:48:11.1	0	15m09s	+600	69°	49°	
8	Tmp	21	0.235	10:13:43.1	10:14:40.5	0	57s	+57	53°	60°	60	Tmp	155	1.579	12:34:30.2	12:49:41.3	0	15m11s	+600	69°	51°	
9	Tmp	21	0.582	10:14:17.8	10:15:16.9	0	59s	+59	54°	58°	61	Tmp	157	1.766	12:34:51.8	12:50:03.6	0	15m12s	+600	69°	52°	
10	Tmp	25	1.107	10:15:12.7	10:16:12.1	0	59s	+59	55°	58°	62	Tmp	159	2.216	12:35:54.8	12:50:55.1	0	15m00s	+600	69°	52°	
11	Tmp	28	1.842	10:16:43.1	10:18:09.5	0	1m26s	+86	56°	57°	63	Tmp	161	2.906	12:37:17.5	12:52:25.7	0	15m08s	+600	69°	53°	
12	Tmp	30	2.073	10:17:14.6	10:18:46.9	0	1m32s	+92	56°	57°	64	Tmp	163	3.209	12:37:54.6	12:52:56.7	0	15m02s	+600	69°	55°	
13	Tmp	34	2.567	10:18:24.4	10:19:55.6	0	1m31s	+91	55°	57°	65	Tmp	165	3.658	12:38:45.0	12:53:52.6	0	15m08s	+600	69°	55°	
14	Tmp	38	0.156	10:30:23.0	10:31:10.6	0	48s	+48	55°	57°	66	Tmp	165	4.098	12:39:25.7	12:54:41.3	0	15m16s	+600	69°	55°	
15	Tmp	38	0.786	10:31:38.6	10:32:18.0	0	39s	+39	52°	57°	67	Tmp	169	4.753	12:40:43.2	12:55:53.2	0	15m10s	+600	69°	57°	
16	Tmp	41	1.717	10:33:39.1	10:34:00.5	0	21s	+21	51°	55°	68	Tmp	170	4.982	12:41:04.4	12:56:18.7	0	15m14s	+600	69°	57°	
17	Tmp	43	2.587	10:35:25.2	10:35:51.0	0	26s	+26	49°	54°	69	Tmp	175	6.038	12:43:01.2	12:58:05.7	0	15m05s	+600	69°	58°	
18	Tmp	45	0.304	10:46:32.8	10:47:13.0	0	40s	+40	56°	53°	70	Tmp	175	6.412	12:43:42.0	12:58:37.0	0	14m55s	+600	69°	60°	
19	Tmp	50	1.496	10:51:45.2	10:51:38.2	0	7s	-7	33°	53°	71	Tmp	182	0.487	12:47:19.5	13:00:38.9	0	13m19s	+600	69°	60°	
20	Tmp	52	1.919	10:53:15.3	10:53:01.2	0	14s	-14	38°	53°	72	Tmp	185	0.853	12:48:17.9	13:01:25.9	0	13m08s	+600	69°	60°	
21	Tmp	53	2.144	10:53:47.0	10:53:33.6	0	13s	-13	39°	53°	73	Tmp	187	1.242	12:49:13.6	13:02:17.4	0	13m04s	+600	69°	60°	
22	Tmp	57	0.541	11:00:20.1	11:00:01.5	0	19s	-19	48°	53°	74	Tmp	189	1.515	12:49:55.8	13:02:59.6	0	13m04s	+600	69°	61°	
23	Tmp	59	1.174	11:01:39.3	11:01:41.3	0	2s	+2	26°	51°	75	Tmp	190	1.841	12:50:41.2	13:03:34.0	0	12m53s	+600	69°	61°	
24	Tmp	65	2.453	11:04:53.2	11:04:47.7	0	6s	-6	40°	51°	76	Tmp	192	2.080	12:51:19.1	13:04:07.3	0	12m48s	+600	69°	61°	
25	Tmp	66	2.685	11:05:31.0	11:05:32.4	0	1s	+1	12°	50°	77	Tmp	196	2.663	12:52:55.8	13:05:50.9	0	12m55s	+600	69°	62°	
26	Tmp	69	3.056	11:06:37.6	11:06:42.7	0	5s	+5	34°	49°	78	Tmp	199	3.567	12:54:38.9	13:07:23.6	0	12m45s	+600	69°	62°	
27	Tmp	71	3.495	11:08:06.8	11:08:11.6	0	5s	+5	32°	49°	79	Tmp	200	4.453	12:56:00.1	13:08:28.5	0	12m28s	+600	69°	62°	
28	Tmp	73	3.987	11:09:23.3	11:09:29.6	0	6s	+6	31°	49°	80	Tmp	203	4.998	12:57:01.1	13:09:19.0	0	12m18s	+600	69°	63°	
29	Tmp	74	4.168	11:09:45.1	11:09:47.7	0	3s	+3	25°	49°												
30	Tmp	77	4.548	11:10:58.7	11:11:07.1	0	8s	+8	34°	49°												
31	Tmp	79	4.708	11:11:18.9	11:11:28.3	0	9s	+9	34°	48°												
32	Tmp	81	4.896	11:11:56.4	11:12:47.4	0	51s	+51	43°	46°												
33	Tmp	83	5.053	11:12:29.0	11:13:08.1	0	39s	+39	40°	46°												
34	Tmp	83	5.190	11:12:49.5	11:13:24.1	0	35s	+35	38°	45°												
35	Tmp	84	5.702	11:14:15.1	11:14:41.4	0	26s	+26	32°	43°												
36	Tmp	85	5.858	11:14:43.8	11:15:05.0	0	21s	+21	33°	42°												
37	Tmp	88	6.144	11:15:36.7	11:15:45.5	0	9s	+9	31°	42°												
38	Tmp	91	6.398	11:16:25.0	11:16:40.4	0	15s	+15	35°	41°												
39	Tmp	93	7.064	11:17:46.1	11:17:47.4	0	1s	+1	17°	40°												
40	Tmp	96	7.692	11:19:19.5	11:19:19.9	0	0s	0	7°	40°												
41	Tmp	103	8.434	11:21:19.7	11:21:44.0	0	24s	+24	39°	40°												
42	Tmp	111	9.126	11:23:54.3	11:24:22.8	0	29s	+29	40°	40°												
43	Tmp	112	9.264	11:24:13.9	11:24:49.5	0	36s	+36	41°	41°												
44	Tmp	118	0.839	12:18:52.0	12:19:01.6	0	10s	+10	37°	40°												
45	Tmp	120	1.694	12:20:29.9	12:20:37.3	0	7s	+7	39°	40°												
46	Tmp	122	1.963	12:21:02.9	12:21:12.7	0	10s	+10	36°	39°												
47	Tmp	128	2.652	12:23:35.2	12:23:51.1	0	16s	+16	41°	39°												
48	Tmp	129	2.965	12:24:09.5	12:24:21.1	0	12s	+12	39°	39°												
49	Tmp	132	3.477	12:25:12.5	12:25:17.8	0	5s	+5	24°	38°												
50	Tmp	134	3.736	12:25:43.8	12:39:53.8	0	14m10s	[+600]	70°	39°												
51	Tmp	136	3.965	12:26:17.3	12:40:21.3	0	14m04s	[+600]	70°	39°												
52	Tmp	137	4.163	12:26:44.9	12:40:52.4	0	14m08s	[+600]	70°	39°												

Num 50 Pen 0 PCZ 1 Total PP 15493 Col. Final 63°





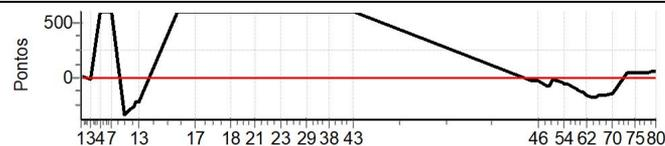
SALVADOR - BA - Mitsubishi MotorSports 2023

Performance Individual

PC	Tp	Trc	DistPC	Ideal	Passagem	Pen	Erro	Pontos	NoPC	AtePC
N u m	51	51 / Carlos Eduardo Q. de Oliveira / Geraldo Santos de Jesus								
		Cat / NL / Largada		LIGHT / 121 / 10:31:00						
		Salvador-BA				Triton Sport HPEs				
PC	Tp	Trc	DistPC	Ideal	Passagem	Pen	Erro	Pontos	NoPC	AtePC
1	Tmp	2	0.217	11:11:28.9	11:11:37.0	0	8s	+8	38°	31°
2	Tmp	5	0.963	11:13:02.2	11:12:59.3	0	3s	-3	26°	29°
3	Tmp	7	1.734	11:14:31.6	11:14:19.1	0	13s	-13	41°	42°
4	Tmp	12	2.764	11:17:10.8	--:--:--	0		+600	68°	67°
5	Tmp	14	3.244	11:18:20.3	--:--:--	0		+600	68°	67°
6	Tmp	16	3.966	11:20:05.0	--:--:--	0		+600	68°	68°
7	Tmp	18	4.281	11:20:53.5	--:--:--	0		+600	68°	68°
8	Tmp	21	0.235	11:24:43.1	11:19:04.0	0	5m39s	-339	66°	68°
9	Tmp	21	0.582	11:25:17.8	11:19:56.9	0	5m21s	-321	66°	68°
10	Tmp	25	1.107	11:26:12.7	11:21:13.2	0	5m00s	-300	66°	68°
11	Tmp	28	1.842	11:27:43.1	11:23:12.9	0	4m30s	-270	65°	68°
12	Tmp	30	2.073	11:28:14.6	11:24:30.9	0	3m44s	-224	64°	68°
13	Tmp	34	2.567	11:29:24.4	11:25:36.0	0	3m48s	-228	64°	68°
14	Tmp	38	0.156	11:41:23.0	11:52:24.6	0	11m02s	[+600]	70°	68°
15	Tmp	38	0.786	11:42:38.6	11:53:24.0	0	10m45s	[+600]	70°	68°
16	Tmp	41	1.717	11:44:39.1	11:55:02.6	0	10m24s	[+600]	70°	68°
17	Tmp	43	2.587	11:46:25.2	11:56:45.4	0	10m20s	[+600]	70°	68°
18	Tmp	45	0.304	11:57:32.8	--:--:--	0		+600	70°	68°
19	Tmp	50	1.496	12:02:45.2	--:--:--	0		+600	70°	69°
20	Tmp	52	1.919	12:04:15.3	--:--:--	0		+600	70°	69°
21	Tmp	53	2.144	12:04:47.0	--:--:--	0		+600	70°	69°
22	Tmp	57	0.541	12:11:20.1	--:--:--	0		+600	70°	69°
23	Tmp	59	1.174	12:12:39.3	--:--:--	0		+600	70°	70°
24	Tmp	65	2.453	12:15:53.2	--:--:--	0		+600	70°	70°
25	Tmp	66	2.685	12:16:31.0	--:--:--	0		+600	70°	70°
26	Tmp	69	3.056	12:17:37.6	--:--:--	0		+600	70°	70°
27	Tmp	71	3.495	12:19:06.8	--:--:--	0		+600	69°	70°
28	Tmp	73	3.987	12:20:23.3	--:--:--	0		+600	69°	70°
29	Tmp	74	4.168	12:20:45.1	--:--:--	0		+600	69°	70°
30	Tmp	77	4.548	12:21:58.7	--:--:--	0		+600	68°	70°
31	Tmp	79	4.708	12:22:18.9	--:--:--	0		+600	68°	70°
32	Tmp	81	4.896	12:22:56.4	--:--:--	0		+600	66°	70°
33	Tmp	83	5.053	12:23:29.0	--:--:--	0		+600	66°	70°
34	Tmp	83	5.190	12:23:49.5	--:--:--	0		+600	66°	70°
35	Tmp	84	5.702	12:25:15.1	--:--:--	0		+600	63°	70°
36	Tmp	85	5.858	12:25:43.8	--:--:--	0		+600	62°	70°
37	Tmp	88	6.144	12:26:36.7	--:--:--	0		+600	63°	70°
38	Tmp	91	6.398	12:27:25.0	--:--:--	0		+600	63°	70°
39	Tmp	93	7.064	12:28:46.1	--:--:--	0		+600	63°	70°
40	Tmp	96	7.692	12:30:19.5	--:--:--	0		+600	63°	70°
41	Tmp	103	8.434	12:32:19.7	--:--:--	0		+600	63°	71°
42	Tmp	111	9.126	12:34:54.3	--:--:--	0		+600	64°	71°
43	Tmp	112	9.264	12:35:13.9	--:--:--	0		+600	64°	71°
44	Tmp	118	0.839	13:29:52.0	13:29:17.2	0	35s	-35	50°	70°
45	Tmp	120	1.694	13:31:29.9	13:30:54.5	0	35s	-35	48°	69°
46	Tmp	122	1.963	13:32:02.9	13:31:25.6	0	37s	-37	49°	69°
47	Tmp	128	2.652	13:34:35.2	13:33:24.2	0	1m11s	-71	51°	69°
48	Tmp	129	2.965	13:35:09.5	13:33:53.7	0	1m16s	-76	53°	69°
49	Tmp	132	3.477	13:36:12.5	13:35:53.5	0	19s	-19	39°	69°
50	Tmp	134	3.736	13:36:43.8	13:36:21.0	0	23s	-23	40°	69°
51	Tmp	136	3.965	13:37:17.3	13:36:49.7	0	28s	-28	41°	69°
52	Tmp	137	4.163	13:37:44.9	13:37:17.2	0	28s	-28	40°	69°

PC	Tp	Trc	DistPC	Ideal	Passagem	Pen	Erro	Pontos	NoPC	AtePC
53	Tmp	142	4.786	13:39:23.4	13:38:37.2	0	46s	-46	46°	69°
54	Tmp	142	5.053	13:39:55.4	13:39:02.2	0	53s	-53	46°	69°
55	Tmp	143	5.309	13:40:28.0	13:39:30.8	0	57s	-57	49°	69°
56	Tmp	143	5.545	13:40:59.5	13:39:55.3	0	1m04s	-64	49°	69°
57	Tmp	146	0.116	13:42:33.9	13:41:06.3	0	1m28s	-88	55°	69°
58	Tmp	147	0.619	13:43:35.6	13:41:45.7	0	1m50s	-110	56°	69°
59	Tmp	150	0.854	13:44:02.6	13:42:07.2	0	1m55s	-115	56°	69°
60	Tmp	155	1.579	13:45:30.2	13:43:15.4	0	2m15s	-135	57°	69°
61	Tmp	157	1.766	13:45:51.8	13:43:32.9	0	2m19s	-139	57°	69°
62	Tmp	159	2.216	13:46:54.8	13:44:18.6	0	2m36s	-156	58°	68°
63	Tmp	161	2.906	13:48:17.5	13:45:23.0	0	2m55s	-175	57°	68°
64	Tmp	163	3.209	13:48:54.6	13:45:58.3	0	2m56s	-176	57°	68°
65	Tmp	165	3.658	13:49:45.0	13:46:53.4	0	2m52s	-172	56°	68°
66	Tmp	165	4.098	13:50:25.7	13:47:37.5	0	2m48s	-168	56°	68°
67	Tmp	169	4.753	13:51:43.2	13:49:00.9	0	2m42s	-162	57°	68°
68	Tmp	170	4.982	13:52:04.4	13:49:27.2	0	2m37s	-157	56°	68°
69	Tmp	175	6.038	13:54:01.2	13:51:31.1	0	2m30s	-150	57°	68°
70	Tmp	175	6.412	13:54:42.0	13:52:07.0	0	2m35s	-155	58°	67°
71	Tmp	182	0.487	13:58:19.5	13:58:22.9	0	3s	+3	12°	67°
72	Tmp	185	0.853	13:59:17.9	14:00:03.1	0	45s	+45	53°	67°
73	Tmp	187	1.242	14:00:13.6	14:01:02.0	0	48s	[+48]	54°	67°
74	Tmp	189	1.515	14:00:55.8	14:01:45.2	0	49s	[+49]	53°	67°
75	Tmp	190	1.841	14:01:41.2	14:02:27.0	0	46s	+46	51°	67°
76	Tmp	192	2.080	14:02:19.1	14:03:06.5	0	47s	+47	49°	67°
77	Tmp	196	2.663	14:03:55.8	14:04:35.5	0	40s	+40	48°	67°
78	Tmp	199	3.567	14:05:38.9	14:06:16.1	0	37s	+37	44°	67°
79	Tmp	200	4.453	14:07:00.1	14:07:56.0	0	56s	[+56]	52°	67°
80	Tmp	203	4.998	14:08:01.1	14:09:02.3	0	1m01s	[+61]	54°	67°

Num 51 Pen 0 PCZ 0 Total PP 2254 Col. Final 67°





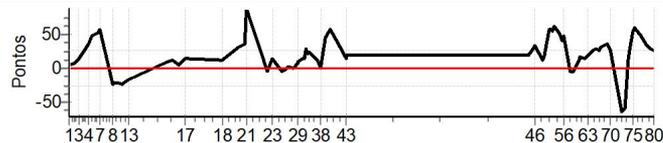
SALVADOR - BA - Mitsubishi MotorSports 2023

Performance Individual

PC	Tp	Trc	DistPC	Ideal	Passagem	Pen	Erro	Pontos	NoPC	AtePC
N u m	52	52 / Caique Teixeira / Michelle Teixeira								
		Cat / NL / Largada		LIGHT / 52 / 09:22:00						
		Salvador-BA				L200 TRITON SPORT 4X4				
PC	Tp	Trc	DistPC	Ideal	Passagem	Pen	Erro	Pontos	NoPC	AtePC
1	Tmp	2	0.217	10:02:28.9	10:02:32.9	0	4s	+4	27°	21°
2	Tmp	5	0.963	10:04:02.2	10:04:09.2	0	7s	+7	41°	34°
3	Tmp	7	1.734	10:05:31.6	10:05:45.6	0	14s	+14	46°	37°
4	Tmp	12	2.764	10:08:10.8	10:08:45.7	0	35s	+35	46°	38°
5	Tmp	14	3.244	10:09:20.3	10:10:07.0	0	47s	+47	47°	39°
6	Tmp	16	3.966	10:11:05.0	10:11:59.4	0	54s	+54	45°	43°
7	Tmp	18	4.281	10:11:53.5	10:12:51.3	0	58s	[+58]	45°	46°
8	Tmp	21	0.235	10:15:43.1	10:15:17.9	0	25s	-25	44°	45°
9	Tmp	21	0.582	10:16:17.8	10:15:56.0	0	22s	-22	44°	42°
10	Tmp	25	1.107	10:17:12.7	10:16:50.7	0	22s	-22	45°	41°
11	Tmp	28	1.842	10:18:43.1	10:18:18.5	0	25s	-25	45°	44°
12	Tmp	30	2.073	10:19:14.6	10:18:52.9	0	22s	-22	44°	44°
13	Tmp	34	2.567	10:20:24.4	10:20:08.0	0	16s	-16	43°	44°
14	Tmp	38	0.156	10:32:23.0	10:32:32.3	0	9s	+9	35°	43°
15	Tmp	38	0.786	10:33:38.6	10:33:49.6	0	11s	+11	42°	43°
16	Tmp	41	1.717	10:35:39.1	10:35:44.4	0	5s	+5	33°	43°
17	Tmp	43	2.587	10:37:25.2	10:37:39.6	0	14s	+14	43°	43°
18	Tmp	45	0.304	10:48:32.8	10:48:43.6	0	11s	+11	42°	43°
19	Tmp	50	1.496	10:53:45.2	10:54:15.9	0	31s	+31	51°	43°
20	Tmp	52	1.919	10:55:15.3	10:55:50.5	0	35s	+35	52°	43°
21	Tmp	53	2.144	10:55:47.0	10:57:16.1	0	1m29s	[+89]	61°	44°
22	Tmp	57	0.541	11:02:20.1	11:02:16.6	0	4s	-4	29°	44°
23	Tmp	59	1.174	11:03:39.3	11:03:54.7	0	15s	+15	41°	43°
24	Tmp	65	2.453	11:06:53.2	11:06:48.6	0	5s	-5	34°	42°
25	Tmp	66	2.685	11:07:31.0	11:07:28.5	0	3s	-3	34°	41°
26	Tmp	69	3.056	11:08:37.6	11:08:39.7	0	2s	+2	20°	41°
27	Tmp	71	3.495	11:10:06.8	11:10:07.7	0	1s	+1	10°	40°
28	Tmp	73	3.987	11:11:23.3	11:11:30.3	0	7s	+7	34°	40°
29	Tmp	74	4.168	11:11:45.1	11:11:55.2	0	10s	+10	35°	40°
30	Tmp	77	4.548	11:12:58.7	11:13:13.1	0	14s	+14	40°	38°
31	Tmp	79	4.708	11:13:18.9	11:13:34.3	0	15s	+15	40°	38°
32	Tmp	81	4.896	11:13:56.4	11:14:24.6	0	28s	+28	32°	39°
33	Tmp	83	5.053	11:14:29.0	11:14:51.2	0	22s	+22	33°	38°
34	Tmp	83	5.190	11:14:49.5	11:15:12.8	0	23s	+23	32°	37°
35	Tmp	84	5.702	11:16:15.1	11:16:32.3	0	17s	+17	29°	36°
36	Tmp	85	5.858	11:16:43.8	11:16:57.4	0	14s	+14	28°	36°
37	Tmp	88	6.144	11:17:36.7	11:17:49.5	0	13s	+13	32°	35°
38	Tmp	91	6.398	11:18:25.0	11:18:26.2	0	1s	+1	10°	33°
39	Tmp	93	7.064	11:19:46.1	11:20:30.8	0	45s	+45	40°	34°
40	Tmp	96	7.692	11:21:19.5	11:22:16.8	0	57s	[+57]	46°	34°
41	Tmp	103	8.434	11:23:19.7	11:23:59.5	0	40s	+40	42°	37°
42	Tmp	111	9.126	11:25:54.3	11:26:09.5	0	15s	+15	34°	37°
43	Tmp	112	9.264	11:26:13.9	11:26:33.5	0	20s	+20	37°	36°
44	Tmp	118	0.839	12:20:52.0	12:21:11.4	0	19s	+19	46°	34°
45	Tmp	120	1.694	12:22:29.9	12:22:58.8	0	29s	+29	46°	35°
46	Tmp	122	1.963	12:23:02.9	12:23:35.6	0	33s	+33	48°	35°
47	Tmp	128	2.652	12:25:35.2	12:25:47.1	0	12s	+12	35°	36°
48	Tmp	129	2.965	12:26:09.5	12:26:28.8	0	19s	+19	42°	36°
49	Tmp	132	3.477	12:27:12.5	12:28:09.8	0	57s	[+57]	49°	36°
50	Tmp	134	3.736	12:27:43.8	12:28:41.0	0	57s	[+57]	48°	36°
51	Tmp	136	3.965	12:28:17.3	12:29:13.2	0	56s	[+56]	48°	36°
52	Tmp	137	4.163	12:28:44.9	12:29:47.8	0	1m03s	[+63]	48°	35°

PC	Tp	Trc	DistPC	Ideal	Passagem	Pen	Erro	Pontos	NoPC	AtePC
53	Tmp	142	4.786	12:30:23.4	12:31:16.7	0	53s	+53	47°	33°
54	Tmp	142	5.053	12:30:55.4	12:31:43.3	0	48s	+48	45°	34°
55	Tmp	143	5.309	12:31:28.0	12:32:10.4	0	42s	+42	45°	34°
56	Tmp	143	5.545	12:31:59.5	12:32:46.9	0	47s	+47	45°	34°
57	Tmp	146	0.116	12:33:33.9	12:33:27.8	0	6s	-6	29°	34°
58	Tmp	147	0.619	12:34:35.6	12:34:31.3	0	4s	-4	33°	34°
59	Tmp	150	0.854	12:35:02.6	12:35:03.0	0	0s	0	7°	34°
60	Tmp	155	1.579	12:36:30.2	12:36:44.2	0	14s	+14	43°	34°
61	Tmp	157	1.766	12:36:51.8	12:37:10.1	0	18s	+18	44°	34°
62	Tmp	159	2.216	12:37:54.8	12:38:10.2	0	15s	+15	44°	34°
63	Tmp	161	2.906	12:39:17.5	12:39:37.2	0	20s	+20	47°	34°
64	Tmp	163	3.209	12:39:54.6	12:40:17.5	0	23s	+23	47°	34°
65	Tmp	165	3.658	12:40:45.0	12:41:12.2	0	27s	+27	47°	34°
66	Tmp	165	4.098	12:41:25.7	12:41:55.5	0	30s	+30	48°	34°
67	Tmp	169	4.753	12:42:43.2	12:43:09.3	0	26s	+26	49°	34°
68	Tmp	170	4.982	12:43:04.4	12:43:36.3	0	32s	+32	49°	33°
69	Tmp	175	6.038	12:45:01.2	12:45:38.6	0	37s	+37	50°	34°
70	Tmp	175	6.412	12:45:42.0	12:46:08.4	0	26s	+26	49°	34°
71	Tmp	182	0.487	12:49:19.5	12:48:14.3	0	1m05s	-65	56°	34°
72	Tmp	185	0.853	12:50:17.9	12:49:19.2	0	59s	-59	56°	36°
73	Tmp	187	1.242	12:51:13.6	12:51:25.0	0	11s	+11	46°	36°
74	Tmp	189	1.515	12:51:55.8	12:52:26.2	0	30s	+30	49°	37°
75	Tmp	190	1.841	12:52:41.2	12:53:36.7	0	56s	+56	56°	37°
76	Tmp	192	2.080	12:53:19.1	12:54:18.5	0	59s	[+59]	57°	37°
77	Tmp	196	2.663	12:54:55.8	12:55:44.9	0	49s	+49	51°	37°
78	Tmp	199	3.567	12:56:38.9	12:57:14.2	0	35s	+35	42°	37°
79	Tmp	200	4.453	12:58:00.1	12:58:28.2	0	28s	+28	41°	37°
80	Tmp	203	4.998	12:59:01.1	12:59:28.4	0	27s	+27	45°	37°

Num 52 Pen 0 PCZ 1 Total PP 1663 Col. Final 37°





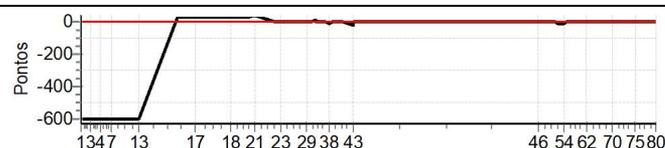
SALVADOR - BA - Mitsubishi MotorSports 2023

Performance Individual

PC	Tp	Trc	DistPC	Ideal	Passagem	Pen	Erro	Pontos	NoPC	AtePC
N u m	53	53 / Wendell Leão de Lima Filho / Ana Karolina Couto Gomes								
		Cat / NL / Largada		LIGHT / 100 / 10:10:30						
		Salvador-BA				TRITON SPORT HPE AT 2.4 DIESEL				
PC	Tp	Trc	DistPC	Ideal	Passagem	Pen	Erro	Pontos	NoPC	AtePC
1	Tmp	2	0.217	10:50:58.9	10:03:28.5	0	47m30s	-600	72°	72°
2	Tmp	5	0.963	10:52:32.2	10:04:56.5	0	47m36s	-600	72°	72°
3	Tmp	7	1.734	10:54:01.6	10:06:34.0	0	47m28s	-600	72°	72°
4	Tmp	12	2.764	10:56:40.8	10:09:12.4	0	47m28s	-600	71°	72°
5	Tmp	14	3.244	10:57:50.3	10:10:23.9	0	47m26s	-600	71°	72°
6	Tmp	16	3.966	10:59:35.0	10:12:03.6	0	47m31s	-600	71°	72°
7	Tmp	18	4.281	11:00:23.5	10:12:54.5	0	47m29s	-600	71°	72°
8	Tmp	21	0.235	11:04:13.1	10:15:19.8	0	48m53s	-600	72°	72°
9	Tmp	21	0.582	11:04:47.8	10:15:57.5	0	48m50s	-600	72°	72°
10	Tmp	25	1.107	11:05:42.7	10:16:59.7	0	48m43s	-600	72°	72°
11	Tmp	28	1.842	11:07:13.1	10:21:01.7	0	46m11s	-600	71°	72°
12	Tmp	30	2.073	11:07:44.6	10:22:25.5	0	45m19s	-600	71°	72°
13	Tmp	34	2.567	11:08:54.4	10:23:25.1	0	45m29s	-600	71°	72°
14	Tmp	38	0.156	11:20:53.0	11:21:22.8	0	30s	[+30]	51°	71°
15	Tmp	38	0.786	11:22:08.6	11:22:41.9	0	33s	[+33]	50°	70°
16	Tmp	41	1.717	11:24:09.1	11:24:40.4	0	31s	[+31]	55°	70°
17	Tmp	43	2.587	11:25:55.2	11:26:28.3	0	33s	[+33]	51°	70°
18	Tmp	45	0.304	11:37:02.8	11:37:37.2	0	34s	[+34]	55°	70°
19	Tmp	50	1.496	11:42:15.2	11:42:52.2	0	37s	[+37]	55°	70°
20	Tmp	52	1.919	11:43:45.3	11:44:28.6	0	43s	[+43]	56°	70°
21	Tmp	53	2.144	11:44:17.0	11:44:57.4	0	40s	[+40]	54°	70°
22	Tmp	57	0.541	11:50:50.1	11:50:50.8	0	1s	+1	13°	70°
23	Tmp	59	1.174	11:52:09.3	11:52:09.7	0	0s	0	2°	69°
24	Tmp	65	2.453	11:55:23.2	11:55:23.6	0	0s	0	2°	68°
25	Tmp	66	2.685	11:56:01.0	11:56:04.2	0	3s	+3	28°	68°
26	Tmp	69	3.056	11:57:07.6	11:57:10.1	0	3s	+3	21°	68°
27	Tmp	71	3.495	11:58:36.8	11:58:39.1	0	2s	+2	12°	68°
28	Tmp	73	3.987	11:59:53.3	11:59:57.9	0	5s	+5	25°	68°
29	Tmp	74	4.168	12:00:15.1	12:00:16.5	0	1s	+1	9°	68°
30	Tmp	77	4.548	12:01:28.7	12:01:31.2	0	3s	+3	18°	68°
31	Tmp	79	4.708	12:01:48.9	12:01:52.9	0	4s	+4	17°	68°
32	Tmp	81	4.896	12:02:26.4	12:02:42.3	0	16s	+16	25°	68°
33	Tmp	83	5.053	12:02:59.0	12:03:06.8	0	8s	+8	19°	68°
34	Tmp	83	5.190	12:03:19.5	12:03:24.9	0	5s	+5	16°	68°
35	Tmp	84	5.702	12:04:45.1	12:04:49.4	0	4s	+4	17°	68°
36	Tmp	85	5.858	12:05:13.8	12:05:16.6	0	3s	+3	18°	68°
37	Tmp	88	6.144	12:06:06.7	12:06:08.7	0	2s	+2	12°	67°
38	Tmp	91	6.398	12:06:55.0	12:06:49.2	0	6s	-6	23°	66°
39	Tmp	93	7.064	12:08:16.1	12:08:16.1	0	0s	0	5°	66°
40	Tmp	96	7.692	12:09:49.5	12:09:49.1	0	0s	0	3°	64°
41	Tmp	103	8.434	12:11:49.7	12:11:49.8	0	0s	0	2°	64°
42	Tmp	111	9.126	12:14:24.3	12:14:04.7	0	20s	-20	38°	64°
43	Tmp	112	9.264	12:14:43.9	12:14:47.1	0	3s	+3	15°	64°
44	Tmp	118	0.839	13:09:22.0	13:09:26.1	0	4s	+4	26°	64°
45	Tmp	120	1.694	13:10:59.9	13:11:04.6	0	5s	+5	28°	64°
46	Tmp	122	1.963	13:11:32.9	13:11:35.8	0	3s	+3	19°	63°
47	Tmp	128	2.652	13:14:05.2	13:14:07.6	0	2s	+2	7°	63°
48	Tmp	129	2.965	13:14:39.5	13:14:40.5	0	1s	+1	9°	62°
49	Tmp	132	3.477	13:15:42.5	13:15:42.4	0	0s	0	3°	62°
50	Tmp	134	3.736	13:16:13.8	13:16:13.2	0	1s	-1	6°	62°
51	Tmp	136	3.965	13:16:47.3	13:16:47.6	0	0s	0	2°	62°
52	Tmp	137	4.163	13:17:14.9	13:17:11.9	0	3s	-3	13°	62°

PC	Tp	Trc	DistPC	Ideal	Passagem	Pen	Erro	Pontos	NoPC	AtePC
53	Tmp	142	4.786	13:18:53.4	13:18:48.8	0	5s	-5	21°	62°
54	Tmp	142	5.053	13:19:25.4	13:19:13.8	0	12s	-12	34°	62°
55	Tmp	143	5.309	13:19:58.0	13:19:57.7	0	0s	0	3°	62°
56	Tmp	143	5.545	13:20:29.5	13:20:30.0	0	1s	+1	5°	62°
57	Tmp	146	0.116	13:22:03.9	13:22:05.8	0	2s	+2	8°	62°
58	Tmp	147	0.619	13:23:05.6	13:23:05.8	0	0s	0	2°	62°
59	Tmp	150	0.854	13:23:32.6	13:23:35.3	0	3s	+3	24°	62°
60	Tmp	155	1.579	13:25:00.2	13:25:02.9	0	3s	+3	21°	62°
61	Tmp	157	1.766	13:25:21.8	13:25:22.8	0	1s	+1	9°	62°
62	Tmp	159	2.216	13:26:24.8	13:26:25.8	0	1s	+1	9°	61°
63	Tmp	161	2.906	13:27:47.5	13:27:47.9	0	0s	0	5°	60°
64	Tmp	163	3.209	13:28:24.6	13:28:25.5	0	1s	+1	12°	58°
65	Tmp	165	3.658	13:29:15.0	13:29:17.3	0	2s	+2	17°	58°
66	Tmp	165	4.098	13:29:55.7	13:29:57.1	0	1s	+1	14°	57°
67	Tmp	169	4.753	13:31:13.2	13:31:15.1	0	2s	+2	22°	56°
68	Tmp	170	4.982	13:31:34.4	13:31:35.8	0	1s	+1	8°	56°
69	Tmp	175	6.038	13:33:31.2	13:33:32.5	0	1s	+1	9°	55°
70	Tmp	175	6.412	13:34:12.0	13:34:14.1	0	2s	+2	18°	55°
71	Tmp	182	0.487	13:37:49.5	13:37:53.9	0	4s	+4	21°	56°
72	Tmp	185	0.853	13:38:47.9	13:38:49.9	0	2s	+2	9°	56°
73	Tmp	187	1.242	13:39:43.6	13:39:46.9	0	3s	+3	12°	56°
74	Tmp	189	1.515	13:40:25.8	13:40:28.6	0	3s	+3	25°	56°
75	Tmp	190	1.841	13:41:11.2	13:41:15.5	0	4s	+4	32°	56°
76	Tmp	192	2.080	13:41:49.1	13:41:52.3	0	3s	+3	21°	55°
77	Tmp	196	2.663	13:43:25.8	13:43:28.0	0	2s	+2	12°	55°
78	Tmp	199	3.567	13:45:08.9	13:45:13.1	0	4s	+4	16°	55°
79	Tmp	200	4.453	13:46:30.1	13:46:33.4	0	3s	+3	23°	55°
80	Tmp	203	4.998	13:47:31.1	13:47:34.7	0	4s	+4	27°	55°

Num 53 Pen 0 PCZ 10 Total PP 7978 Col. Final 55°





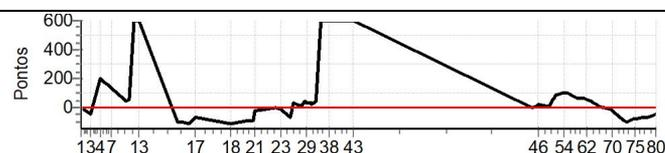
SALVADOR - BA - Mitsubishi MotorSports 2023

Performance Individual

PC	Tp	Trc	DistPC	Ideal	Passagem	Pen	Erro	Pontos	NoPC	AtePC
N u m	54	54 / Chrystian Alves de Souza / Anya								
		Cat / NL / Largada		LIGHT / 54 / 09:24:00						
		Salvador-BA				PAJERO SPORT HPE				
PC	Tp	Trc	DistPC	Ideal	Passagem	Pen	Erro	Pontos	NoPC	AtePC
1	Tmp	2	0.217	10:04:28.9	10:04:25.7	0	3s	-3	21°	65°
2	Tmp	5	0.963	10:06:02.2	10:05:39.5	0	23s	-23	53°	57°
3	Tmp	7	1.734	10:07:31.6	10:06:42.2	0	49s	-49	59°	59°
4	Tmp	12	2.764	10:10:10.8	10:13:23.7	0	3m13s	+193	64°	55°
5	Tmp	14	3.244	10:11:20.3	10:14:17.4	0	2m57s	+177	63°	60°
6	Tmp	16	3.966	10:13:05.0	10:15:34.4	0	2m29s	+149	60°	62°
7	Tmp	18	4.281	10:13:53.5	10:16:09.9	0	2m16s	+136	60°	62°
8	Tmp	21	0.235	10:17:43.1	10:18:37.2	0	54s	+54	51°	61°
9	Tmp	21	0.582	10:18:17.8	10:19:03.8	0	46s	+46	50°	60°
10	Tmp	25	1.107	10:19:12.7	10:20:04.1	0	51s	+51	52°	59°
11	Tmp	28	1.842	10:20:43.1	--:--:--	0		+600	72°	62°
12	Tmp	30	2.073	10:21:14.6	--:--:--	0		+600	72°	63°
13	Tmp	34	2.567	10:22:24.4	--:--:--	0		+600	72°	65°
14	Tmp	38	0.156	10:34:23.0	10:32:43.6	0	1m39s	-99	61°	64°
15	Tmp	38	0.786	10:35:38.6	10:33:51.1	0	1m48s	-108	61°	64°
16	Tmp	41	1.717	10:37:39.1	10:35:46.5	0	1m53s	-113	59°	64°
17	Tmp	43	2.587	10:39:25.2	10:38:15.0	0	1m10s	-70	55°	64°
18	Tmp	45	0.304	10:50:32.8	10:48:38.8	0	1m54s	-114	61°	64°
19	Tmp	50	1.496	10:55:45.2	10:54:12.6	0	1m33s	-93	62°	64°
20	Tmp	52	1.919	10:57:15.3	10:55:47.0	0	1m28s	-88	62°	64°
21	Tmp	53	2.144	10:57:47.0	10:57:18.5	0	29s	-29	50°	65°
22	Tmp	57	0.541	11:04:20.1	11:04:18.3	0	2s	-2	24°	63°
23	Tmp	59	1.174	11:05:39.3	11:05:27.6	0	12s	-12	39°	63°
24	Tmp	65	2.453	11:08:53.2	11:07:48.6	0	1m05s	-65	57°	63°
25	Tmp	66	2.685	11:09:31.0	11:10:04.9	0	34s	+34	55°	62°
26	Tmp	69	3.056	11:10:37.6	11:11:02.3	0	25s	+25	51°	61°
27	Tmp	71	3.495	11:12:06.8	11:12:20.9	0	14s	+14	43°	61°
28	Tmp	73	3.987	11:13:23.3	11:14:00.2	0	37s	+37	50°	61°
29	Tmp	74	4.168	11:13:45.1	11:14:15.9	0	31s	+31	49°	61°
30	Tmp	77	4.548	11:14:58.7	11:15:25.8	0	27s	+27	47°	60°
31	Tmp	79	4.708	11:15:18.9	11:15:40.8	0	22s	+22	46°	60°
32	Tmp	81	4.896	11:15:56.4	11:16:29.3	0	33s	+33	35°	60°
33	Tmp	83	5.053	11:16:29.0	11:17:09.3	0	40s	+40	41°	59°
34	Tmp	83	5.190	11:16:49.5	11:17:37.3	0	48s	+48	41°	59°
35	Tmp	84	5.702	11:18:15.1	11:44:26.5	0	26m11s	[+600]	70°	59°
36	Tmp	85	5.858	11:18:43.8	11:45:11.1	0	26m27s	[+600]	70°	58°
37	Tmp	88	6.144	11:19:36.7	11:46:31.0	0	26m54s	[+600]	70°	57°
38	Tmp	91	6.398	11:20:25.0	11:47:28.2	0	27m03s	[+600]	70°	57°
39	Tmp	93	7.064	11:21:46.1	11:48:44.9	0	26m59s	[+600]	70°	58°
40	Tmp	96	7.692	11:23:19.5	11:50:18.4	0	26m59s	[+600]	70°	58°
41	Tmp	103	8.434	11:25:19.7	11:52:17.8	0	26m58s	[+600]	70°	59°
42	Tmp	111	9.126	11:27:54.3	11:54:29.4	0	26m35s	[+600]	70°	59°
43	Tmp	112	9.264	11:28:13.9	11:54:48.9	0	26m35s	+600	70°	59°
44	Tmp	118	0.839	12:22:52.0	12:22:52.0	0	0s	0	3°	59°
45	Tmp	120	1.694	12:24:29.9	12:24:35.8	0	6s	+6	33°	59°
46	Tmp	122	1.963	12:25:02.9	12:25:21.3	0	18s	+18	43°	59°
47	Tmp	128	2.652	12:27:35.2	12:27:48.3	0	13s	+13	39°	58°
48	Tmp	129	2.965	12:28:09.5	12:28:21.8	0	12s	+12	38°	58°
49	Tmp	132	3.477	12:29:12.5	12:30:07.8	0	55s	+55	48°	58°
50	Tmp	134	3.736	12:29:43.8	12:30:50.9	0	1m07s	+67	49°	58°
51	Tmp	136	3.965	12:30:17.3	12:31:46.9	0	1m30s	+90	55°	58°
52	Tmp	137	4.163	12:30:44.9	12:32:16.8	0	1m32s	+92	55°	58°

PC	Tp	Trc	DistPC	Ideal	Passagem	Pen	Erro	Pontos	NoPC	AtePC
53	Tmp	142	4.786	12:32:23.4	12:34:04.6	0	1m41s	+101	54°	57°
54	Tmp	142	5.053	12:32:55.4	12:34:32.6	0	1m37s	+97	55°	57°
55	Tmp	143	5.309	12:33:28.0	12:35:02.2	0	1m34s	+94	55°	57°
56	Tmp	143	5.545	12:33:59.5	12:35:33.9	0	1m34s	+94	54°	57°
57	Tmp	146	0.116	12:35:33.9	12:36:53.3	0	1m19s	+79	54°	57°
58	Tmp	147	0.619	12:36:35.6	12:37:42.1	0	1m07s	+67	54°	56°
59	Tmp	150	0.854	12:37:02.6	12:38:11.0	0	1m08s	+68	54°	56°
60	Tmp	155	1.579	12:38:30.2	12:39:36.5	0	1m06s	+66	55°	56°
61	Tmp	157	1.766	12:38:51.8	12:39:52.7	0	1m01s	+61	55°	55°
62	Tmp	159	2.216	12:39:54.8	12:40:53.2	0	58s	+58	55°	55°
63	Tmp	161	2.906	12:41:17.5	12:42:04.3	0	47s	+47	50°	55°
64	Tmp	163	3.209	12:41:54.6	12:42:30.8	0	36s	+36	49°	54°
65	Tmp	165	3.658	12:42:45.0	12:43:10.0	0	25s	+25	46°	54°
66	Tmp	165	4.098	12:43:25.7	12:43:38.1	0	12s	+12	43°	54°
67	Tmp	169	4.753	12:44:43.2	12:44:36.3	0	7s	-7	40°	54°
68	Tmp	170	4.982	12:45:04.4	12:44:58.5	0	6s	-6	36°	53°
69	Tmp	175	6.038	12:47:01.2	12:46:44.6	0	17s	-17	48°	53°
70	Tmp	175	6.412	12:47:42.0	12:47:12.9	0	29s	-29	50°	53°
71	Tmp	182	0.487	12:51:19.5	12:49:46.8	0	1m33s	-93	58°	54°
72	Tmp	185	0.853	12:52:17.9	12:50:36.5	0	1m41s	-101	59°	54°
73	Tmp	187	1.242	12:53:13.6	12:51:42.7	0	1m31s	-91	59°	54°
74	Tmp	189	1.515	12:53:55.8	12:52:33.8	0	1m22s	-82	58°	54°
75	Tmp	190	1.841	12:54:41.2	12:53:20.1	0	1m21s	-81	59°	54°
76	Tmp	192	2.080	12:55:19.1	12:53:54.7	0	1m24s	-84	59°	54°
77	Tmp	196	2.663	12:56:55.8	12:55:48.1	0	1m08s	-68	55°	54°
78	Tmp	199	3.567	12:58:38.9	12:57:31.8	0	1m07s	-67	53°	53°
79	Tmp	200	4.453	13:00:00.1	12:59:00.4	0	1m00s	-60	53°	53°
80	Tmp	203	4.998	13:01:01.1	13:00:12.6	0	49s	-49	50°	53°

Num 54 Pen 0 PCZ 1 Total PP 6478 Col. Final 53°





SALVADOR - BA - Mitsubishi MotorSports 2023

Performance Individual

PC	Tp	Trc	DistPC	Ideal	Passagem	Pen	Erro	Pontos	NoPC	AtePC	PC	Tp	Trc	DistPC	Ideal	Passagem	Pen	Erro	Pontos	NoPC	AtePC										
N	56	56 / Bruno Coni Rocha Santos / Carlos Henrique Pereira Souza																													
u		Cat / NL / Largada		LIGHT / 56 / 09:26:00																											
m	52º	Salvador-BA			ECLIPSE CROSS HPE-S 1.5T CVT																										
PC	Tp	Trc	DistPC	Ideal	Passagem	Pen	Erro	Pontos	NoPC	AtePC	PC	Tp	Trc	DistPC	Ideal	Passagem	Pen	Erro	Pontos	NoPC	AtePC										
1	Tmp	2	0.217	10:06:28.9	10:06:37.0	0	8s	+8	41º	34º	53	Tmp	142	4.786	12:34:23.4	12:34:17.8	0	6s	-6	28º	60º										
2	Tmp	5	0.963	10:08:02.2	10:08:19.3	0	17s	+17	49º	46º	54	Tmp	142	5.053	12:34:55.4	12:34:54.7	0	1s	-1	13º	60º										
3	Tmp	7	1.734	10:09:31.6	10:10:08.9	0	37s	+37	55º	50º	55	Tmp	143	5.309	12:35:28.0	12:35:41.8	0	14s	+14	33º	59º										
4	Tmp	12	2.764	10:12:10.8	10:13:46.4	0	1m36s	+96	56º	53º	56	Tmp	143	5.545	12:35:59.5	12:36:23.8	0	24s	+24	37º	59º										
5	Tmp	14	3.244	10:13:20.3	10:14:58.5	0	1m38s	+98	57º	54º	57	Tmp	146	0.116	12:37:33.9	12:37:38.1	0	4s	+4	18º	59º										
6	Tmp	16	3.966	10:15:05.0	10:16:46.1	0	1m41s	+101	59º	55º	58	Tmp	147	0.619	12:38:35.6	12:38:34.0	0	2s	-2	26º	57º										
7	Tmp	18	4.281	10:15:53.5	10:17:29.4	0	1m36s	+96	54º	55º	59	Tmp	150	0.854	12:39:02.6	12:39:04.4	0	2s	+2	19º	57º										
8	Tmp	21	0.235	10:19:43.1	10:20:36.5	0	53s	+53	50º	54º	60	Tmp	155	1.579	12:40:30.2	12:40:43.2	0	13s	+13	42º	55º										
9	Tmp	21	0.582	10:20:17.8	10:21:07.7	0	50s	+50	52º	52º	61	Tmp	157	1.766	12:40:51.8	12:41:04.6	0	13s	+13	41º	54º										
10	Tmp	25	1.107	10:21:12.7	10:22:05.8	0	53s	+53	53º	52º	62	Tmp	159	2.216	12:41:54.8	12:42:19.2	0	24s	+24	47º	54º										
11	Tmp	28	1.842	10:22:43.1	10:23:38.5	0	55s	+55	51º	52º	63	Tmp	161	2.906	12:43:17.5	12:43:55.4	0	38s	+38	49º	54º										
12	Tmp	30	2.073	10:23:14.6	10:24:28.8	0	1m14s	+74	54º	53º	64	Tmp	163	3.209	12:43:54.6	12:44:35.5	0	41s	+41	50º	53º										
13	Tmp	34	2.567	10:24:24.4	10:26:03.2	0	1m39s	+99	56º	53º	65	Tmp	165	3.658	12:44:45.0	12:45:43.0	0	58s	+58	51º	53º										
14	Tmp	38	0.156	10:36:23.0	10:37:46.6	0	1m24s	+84	60º	56º	66	Tmp	165	4.098	12:45:25.7	12:46:26.7	0	1m01s	+61	51º	53º										
15	Tmp	38	0.786	10:37:38.6	10:39:05.0	0	1m26s	+86	60º	56º	67	Tmp	169	4.753	12:46:43.2	12:47:28.9	0	46s	+46	51º	53º										
16	Tmp	41	1.717	10:39:39.1	10:41:43.8	0	2m05s	+125	62º	57º	68	Tmp	170	4.982	12:47:04.4	12:47:52.8	0	48s	+48	51º	54º										
17	Tmp	43	2.587	10:41:25.2	10:44:07.0	0	2m42s	+162	63º	56º	69	Tmp	175	6.038	12:49:01.2	12:49:43.9	0	43s	+43	51º	54º										
18	Tmp	45	0.304	10:52:32.8	10:52:35.0	0	2s	+2	22º	55º	70	Tmp	175	6.412	12:49:42.0	12:50:22.2	0	40s	+40	51º	54º										
19	Tmp	50	1.496	10:57:45.2	10:57:34.5	0	11s	-11	40º	55º	71	Tmp	182	0.487	12:53:19.5	12:53:08.6	0	11s	-11	38º	53º										
20	Tmp	52	1.919	10:59:15.3	10:58:51.4	0	24s	-24	47º	55º	72	Tmp	185	0.853	12:54:17.9	12:54:14.8	0	3s	-3	17º	53º										
21	Tmp	53	2.144	10:59:47.0	10:59:26.9	0	20s	-20	46º	55º	73	Tmp	187	1.242	12:55:13.6	12:55:26.7	0	13s	+13	48º	53º										
22	Tmp	57	0.541	11:06:20.1	11:06:36.5	0	16s	+16	47º	55º	74	Tmp	189	1.515	12:55:55.8	12:56:28.2	0	32s	+32	50º	53º										
23	Tmp	59	1.174	11:07:39.3	11:08:01.7	0	22s	+22	48º	55º	75	Tmp	190	1.841	12:56:41.2	12:57:21.4	0	40s	+40	49º	53º										
24	Tmp	65	2.453	11:10:53.2	11:11:03.9	0	11s	+11	44º	55º	76	Tmp	192	2.080	12:57:19.1	12:58:10.1	0	51s	+51	52º	53º										
25	Tmp	66	2.685	11:11:31.0	11:11:47.2	0	16s	+16	49º	53º	77	Tmp	196	2.663	12:58:55.8	13:00:08.8	0	1m13s	+73	56º	53º										
26	Tmp	69	3.056	11:12:37.6	11:13:03.6	0	26s	+26	52º	51º	78	Tmp	199	3.567	13:00:38.9	13:02:19.1	0	1m40s	+100	56º	52º										
27	Tmp	71	3.495	11:14:06.8	11:14:35.2	0	28s	+28	49º	51º	79	Tmp	200	4.453	13:02:00.1	13:03:53.4	0	1m53s	+113	57º	52º										
28	Tmp	73	3.987	11:15:23.3	11:15:45.7	0	22s	+22	47º	51º	80	Tmp	203	4.998	13:03:01.1	13:05:15.5	0	2m14s	+134	58º	52º										
29	Tmp	74	4.168	11:15:45.1	11:16:03.1	0	18s	+18	44º	51º	<table border="1"> <tr> <td>Num</td><td>56</td><td>Pen</td><td>0</td><td>PCZ</td><td>1</td><td>Total PP</td><td>6334</td><td>Col. Final</td><td>52º</td> </tr> </table>											Num	56	Pen	0	PCZ	1	Total PP	6334	Col. Final	52º
Num	56	Pen	0	PCZ	1	Total PP	6334	Col. Final	52º																						
30	Tmp	77	4.548	11:16:58.7	11:17:05.0	0	6s	+6	31º	51º																					
31	Tmp	79	4.708	11:17:18.9	11:17:24.2	0	5s	+5	24º	51º																					
32	Tmp	81	4.896	11:17:56.4	11:17:56.4	0	0s	0	3º	49º																					
33	Tmp	83	5.053	11:18:29.0	11:18:39.4	0	10s	+10	24º	49º																					
34	Tmp	83	5.190	11:18:49.5	11:19:14.3	0	25s	+25	35º	49º																					
35	Tmp	84	5.702	11:20:15.1	11:33:37.9	0	13m23s	[+600]	69º	49º																					
36	Tmp	85	5.858	11:20:43.8	---	0	---	+600	69º	50º																					
37	Tmp	88	6.144	11:21:36.7	11:35:00.9	0	13m24s	[+600]	69º	50º																					
38	Tmp	91	6.398	11:22:25.0	11:35:38.1	0	13m13s	[+600]	69º	50º																					
39	Tmp	93	7.064	11:23:46.1	11:36:40.6	0	12m55s	[+600]	69º	49º																					
40	Tmp	96	7.692	11:25:19.5	11:37:59.4	0	12m40s	[+600]	69º	51º																					
41	Tmp	103	8.434	11:27:19.7	11:39:28.0	0	12m08s	[+600]	69º	51º																					
42	Tmp	111	9.126	11:29:54.3	11:41:23.6	0	11m29s	[+600]	69º	54º																					
43	Tmp	112	9.264	11:30:13.9	11:41:43.8	0	11m30s	[+600]	69º	56º																					
44	Tmp	118	0.839	12:24:52.0	12:09:59.4	0	14m53s	-600	70º	56º																					
45	Tmp	120	1.694	12:26:29.9	12:11:35.1	0	14m55s	-600	70º	58º																					
46	Tmp	122	1.963	12:27:02.9	12:12:09.0	0	14m54s	-600	70º	58º																					
47	Tmp	128	2.652	12:29:35.2	12:14:50.8	0	14m44s	-600	69º	59º																					
48	Tmp	129	2.965	12:30:09.5	12:15:31.0	0	14m39s	-600	69º	59º																					
49	Tmp	132	3.477	12:31:12.5	12:30:21.4	0	51s	-51	47º	60º																					
50	Tmp	134	3.736	12:31:43.8	12:31:12.2	0	32s	-32	45º	60º																					
51	Tmp	136	3.965	12:32:17.3	12:31:50.1	0	27s	-27	39º	60º																					
52	Tmp	137	4.163	12:32:44.9	12:32:25.2	0	20s	-20	38º	60º																					





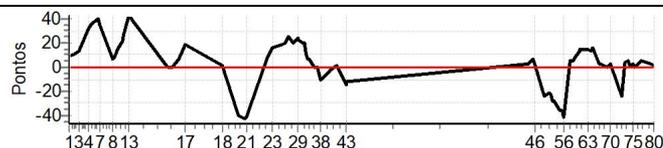
SALVADOR - BA - Mitsubishi MotorSports 2023

Performance Individual

PC	Tp	Trc	DistPC	Ideal	Passagem	Pen	Erro	Pontos	NoPC	AtePC
N u m	57	57 / Luzerne Carvalho de Freitas / Georgia Canario Freitas								
		Cat / NL / Largada		LIGHT / 57 / 09:27:00						
		Salvador-BA				PAJERO TR4 FLEX 2.0 4X4 MT 5P				
PC	Tp	Trc	DistPC	Ideal	Passagem	Pen	Erro	Pontos	NoPC	AtePC
1	Tmp	2	0.217	10:07:28.9	10:07:38.0	0	9s	+9	47°	40°
2	Tmp	5	0.963	10:09:02.2	10:09:12.5	0	10s	+10	42°	47°
3	Tmp	7	1.734	10:10:31.6	10:10:44.6	0	13s	+13	44°	43°
4	Tmp	12	2.764	10:13:10.8	10:13:42.0	0	31s	[+31]	45°	43°
5	Tmp	14	3.244	10:14:20.3	10:14:55.8	0	36s	[+36]	43°	41°
6	Tmp	16	3.966	10:16:05.0	10:16:43.8	0	39s	[+39]	41°	42°
7	Tmp	18	4.281	10:16:53.5	10:17:27.8	0	34s	[+34]	40°	41°
8	Tmp	21	0.235	10:20:43.1	10:20:50.4	0	7s	+7	30°	39°
9	Tmp	21	0.582	10:21:17.8	10:21:26.0	0	8s	+8	36°	37°
10	Tmp	25	1.107	10:22:12.7	10:22:27.6	0	15s	+15	43°	38°
11	Tmp	28	1.842	10:23:43.1	10:24:04.3	0	21s	+21	44°	37°
12	Tmp	30	2.073	10:24:14.6	10:24:42.8	0	28s	[+28]	45°	39°
13	Tmp	34	2.567	10:25:24.4	10:26:06.3	0	42s	[+42]	48°	42°
14	Tmp	38	0.156	10:37:23.0	10:37:22.8	0	0s	0	5°	41°
15	Tmp	38	0.786	10:38:38.6	10:38:39.0	0	0s	0	3°	40°
16	Tmp	41	1.717	10:40:39.1	10:40:45.4	0	6s	+6	35°	40°
17	Tmp	43	2.587	10:42:25.2	10:42:43.1	0	18s	+18	47°	42°
18	Tmp	45	0.304	10:53:32.8	10:53:33.7	0	1s	+1	14°	39°
19	Tmp	50	1.496	10:58:45.2	10:58:05.6	0	40s	-40	56°	41°
20	Tmp	52	1.919	11:00:15.3	10:59:33.7	0	42s	-42	55°	41°
21	Tmp	53	2.144	11:00:47.0	11:00:05.8	0	41s	-41	55°	42°
22	Tmp	57	0.541	11:07:20.1	11:07:27.9	0	8s	+8	36°	42°
23	Tmp	59	1.174	11:08:39.3	11:08:55.6	0	16s	+16	44°	42°
24	Tmp	65	2.453	11:11:53.2	11:12:12.1	0	19s	+19	49°	41°
25	Tmp	66	2.685	11:12:31.0	11:12:50.6	0	20s	+20	51°	42°
26	Tmp	69	3.056	11:13:37.6	11:14:02.3	0	25s	[+25]	50°	42°
27	Tmp	71	3.495	11:15:06.8	11:15:27.2	0	20s	+20	46°	42°
28	Tmp	73	3.987	11:16:23.3	11:16:46.3	0	23s	[+23]	48°	41°
29	Tmp	74	4.168	11:16:45.1	11:17:07.3	0	22s	+22	47°	42°
30	Tmp	77	4.548	11:17:58.7	11:18:18.6	0	20s	+20	44°	40°
31	Tmp	79	4.708	11:18:18.9	11:18:38.6	0	20s	+20	45°	40°
32	Tmp	81	4.896	11:18:56.4	11:19:06.2	0	10s	+10	20°	40°
33	Tmp	83	5.053	11:19:29.0	11:19:34.6	0	6s	+6	18°	40°
34	Tmp	83	5.190	11:19:49.5	11:19:56.5	0	7s	+7	19°	39°
35	Tmp	84	5.702	11:21:15.1	11:21:15.4	0	0s	0	4°	38°
36	Tmp	85	5.858	11:21:43.8	11:21:43.7	0	0s	0	2°	37°
37	Tmp	88	6.144	11:22:36.7	11:22:36.8	0	0s	0	2°	36°
38	Tmp	91	6.398	11:23:25.0	11:23:13.7	0	11s	-11	29°	34°
39	Tmp	93	7.064	11:24:46.1	11:24:40.4	0	6s	-6	32°	32°
40	Tmp	96	7.692	11:26:19.5	11:26:17.0	0	3s	-3	25°	32°
41	Tmp	103	8.434	11:28:19.7	11:28:20.9	0	1s	+1	12°	32°
42	Tmp	111	9.126	11:30:54.3	11:30:39.1	0	15s	-15	33°	32°
43	Tmp	112	9.264	11:31:13.9	11:31:02.3	0	12s	-12	32°	31°
44	Tmp	118	0.839	12:25:52.0	12:25:53.6	0	2s	+2	14°	31°
45	Tmp	120	1.694	12:27:29.9	12:27:35.5	0	6s	+6	32°	31°
46	Tmp	122	1.963	12:28:02.9	12:28:05.7	0	3s	+3	24°	31°
47	Tmp	128	2.652	12:30:35.2	12:30:14.8	0	20s	-20	44°	31°
48	Tmp	129	2.965	12:31:09.5	12:30:45.3	0	24s	-24	44°	32°
49	Tmp	132	3.477	12:32:12.5	12:31:51.7	0	21s	-21	40°	31°
50	Tmp	134	3.736	12:32:43.8	12:32:21.9	0	22s	-22	39°	30°
51	Tmp	136	3.965	12:33:17.3	12:32:50.6	0	27s	-27	38°	31°
52	Tmp	137	4.163	12:33:44.9	12:33:17.0	0	28s	-28	41°	30°

PC	Tp	Trc	DistPC	Ideal	Passagem	Pen	Erro	Pontos	NoPC	AtePC
53	Tmp	142	4.786	12:35:23.4	12:34:49.9	0	34s	-34	42°	30°
54	Tmp	142	5.053	12:35:55.4	12:35:19.8	0	36s	-36	43°	30°
55	Tmp	143	5.309	12:36:28.0	12:35:51.9	0	36s	-36	41°	30°
56	Tmp	143	5.545	12:36:59.5	12:36:18.5	0	41s	-41	42°	30°
57	Tmp	146	0.116	12:38:33.9	12:38:38.9	0	5s	+5	27°	30°
58	Tmp	147	0.619	12:39:35.6	12:39:40.4	0	5s	+5	34°	30°
59	Tmp	150	0.854	12:40:02.6	12:40:10.4	0	8s	+8	41°	30°
60	Tmp	155	1.579	12:41:30.2	12:41:43.5	0	13s	+13	41°	30°
61	Tmp	157	1.766	12:41:51.8	12:42:06.1	0	14s	+14	42°	31°
62	Tmp	159	2.216	12:42:54.8	12:43:09.2	0	14s	+14	43°	31°
63	Tmp	161	2.906	12:44:17.5	12:44:32.3	0	15s	+15	43°	31°
64	Tmp	163	3.209	12:44:54.6	12:45:08.0	0	13s	+13	43°	31°
65	Tmp	165	3.658	12:45:45.0	12:46:01.4	0	16s	+16	44°	31°
66	Tmp	165	4.098	12:46:25.7	12:46:34.8	0	9s	+9	40°	31°
67	Tmp	169	4.753	12:47:43.2	12:47:45.3	0	2s	+2	25°	31°
68	Tmp	170	4.982	12:48:04.4	12:48:06.2	0	2s	+2	20°	31°
69	Tmp	175	6.038	12:50:01.2	12:50:01.4	0	0s	0	5°	31°
70	Tmp	175	6.412	12:50:42.0	12:50:44.2	0	2s	+2	23°	31°
71	Tmp	182	0.487	12:54:19.5	12:53:56.1	0	23s	-23	46°	31°
72	Tmp	185	0.853	12:55:17.9	12:55:22.3	0	4s	+4	24°	31°
73	Tmp	187	1.242	12:56:13.6	12:56:18.8	0	5s	+5	27°	31°
74	Tmp	189	1.515	12:56:55.8	12:56:56.5	0	1s	+1	13°	31°
75	Tmp	190	1.841	12:57:41.2	12:57:43.0	0	2s	+2	20°	31°
76	Tmp	192	2.080	12:58:19.1	12:58:19.3	0	0s	0	6°	31°
77	Tmp	196	2.663	12:59:55.8	13:00:00.6	0	5s	+5	23°	31°
78	Tmp	199	3.567	13:01:38.9	13:01:43.3	0	4s	+4	19°	31°
79	Tmp	200	4.453	13:03:00.1	13:03:03.3	0	3s	+3	27°	31°
80	Tmp	203	4.998	13:04:01.1	13:04:02.5	0	1s	+1	13°	31°

Num	57	Pen	0	PCZ	7	Total PP	913	Col. Final	31°
-----	----	-----	---	-----	---	----------	-----	------------	-----





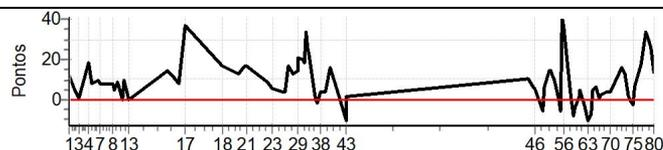
SALVADOR - BA - Mitsubishi MotorSports 2023

Performance Individual

PC	Tp	Trc	DistPC	Ideal	Passagem	Pen	Erro	Pontos	NoPC	AtePC
N u m	58	58 / Washington Luiz / Paulo Demetrius								
		Cat / NL / Largada		LIGHT / 58 / 09:28:00						
		Salvador-BA				TRITON SPORT HPE TOP AT 2.4 DIE				
PC	Tp	Trc	DistPC	Ideal	Passagem	Pen	Erro	Pontos	NoPC	AtePC
1	Tmp	2	0.217	10:08:28.9	10:08:41.3	0	12s	+12	53 °	46 °
2	Tmp	5	0.963	10:10:02.2	10:10:08.0	0	6s	+6	40 °	40 °
3	Tmp	7	1.734	10:11:31.6	10:11:32.8	0	1s	+1	16 °	29 °
4	Tmp	12	2.764	10:14:10.8	10:14:30.2	0	19s	+19	40 °	34 °
5	Tmp	14	3.244	10:15:20.3	10:15:28.3	0	8s	+8	27 °	34 °
6	Tmp	16	3.966	10:17:05.0	10:17:14.9	0	10s	+10	32 °	31 °
7	Tmp	18	4.281	10:17:53.5	10:18:01.4	0	8s	+8	31 °	30 °
8	Tmp	21	0.235	10:21:43.1	10:21:50.9	0	8s	+8	32 °	29 °
9	Tmp	21	0.582	10:22:17.8	10:22:23.2	0	5s	+5	35 °	28 °
10	Tmp	25	1.107	10:23:12.7	10:23:21.7	0	9s	+9	37 °	29 °
11	Tmp	28	1.842	10:24:43.1	10:24:43.4	0	0s	0	4 °	31 °
12	Tmp	30	2.073	10:25:14.6	10:25:24.7	0	10s	+10	40 °	31 °
13	Tmp	34	2.567	10:26:24.4	10:26:24.5	0	0s	0	2 °	31 °
14	Tmp	38	0.156	10:38:23.0	10:38:37.8	0	15s	+15	41 °	30 °
15	Tmp	38	0.786	10:39:38.6	10:39:50.9	0	12s	+12	44 °	30 °
16	Tmp	41	1.717	10:41:39.1	10:41:47.3	0	8s	+8	39 °	31 °
17	Tmp	43	2.587	10:43:25.2	10:44:02.6	0	37s	[+37]	53 °	31 °
18	Tmp	45	0.304	10:54:32.8	10:54:49.5	0	17s	+17	49 °	31 °
19	Tmp	50	1.496	10:59:45.2	10:59:58.3	0	13s	+13	42 °	32 °
20	Tmp	52	1.919	11:01:15.3	11:01:32.7	0	17s	+17	41 °	34 °
21	Tmp	53	2.144	11:01:47.0	11:02:04.3	0	17s	+17	43 °	34 °
22	Tmp	57	0.541	11:08:20.1	11:08:29.3	0	9s	+9	38 °	34 °
23	Tmp	59	1.174	11:09:39.3	11:09:45.1	0	6s	+6	36 °	34 °
24	Tmp	65	2.453	11:12:53.2	11:12:57.0	0	4s	+4	28 °	34 °
25	Tmp	66	2.685	11:13:31.0	11:13:34.8	0	4s	+4	39 °	32 °
26	Tmp	69	3.056	11:14:37.6	11:14:54.4	0	17s	+17	48 °	33 °
27	Tmp	71	3.495	11:16:06.8	11:16:19.9	0	13s	+13	42 °	34 °
28	Tmp	73	3.987	11:17:23.3	11:17:38.4	0	15s	+15	42 °	35 °
29	Tmp	74	4.168	11:17:45.1	11:18:05.7	0	21s	+21	46 °	35 °
30	Tmp	77	4.548	11:18:58.7	11:19:19.0	0	20s	+20	43 °	34 °
31	Tmp	79	4.708	11:19:18.9	11:19:38.2	0	19s	+19	43 °	34 °
32	Tmp	81	4.896	11:19:56.4	11:20:30.0	0	34s	[+34]	37 °	35 °
33	Tmp	83	5.053	11:20:29.0	11:20:55.1	0	26s	[+26]	34 °	34 °
34	Tmp	83	5.190	11:20:49.5	11:21:11.1	0	22s	[+22]	31 °	33 °
35	Tmp	84	5.702	11:22:15.1	11:22:20.1	0	5s	+5	19 °	32 °
36	Tmp	85	5.858	11:22:43.8	11:22:44.1	0	0s	0	1 °	30 °
37	Tmp	88	6.144	11:23:36.7	11:23:35.9	0	1s	-1	6 °	27 °
38	Tmp	91	6.398	11:24:25.0	11:24:29.1	0	4s	+4	20 °	27 °
39	Tmp	93	7.064	11:25:46.1	11:25:50.3	0	4s	+4	30 °	25 °
40	Tmp	96	7.692	11:27:19.5	11:27:35.5	0	16s	+16	35 °	25 °
41	Tmp	103	8.434	11:29:19.7	11:29:26.1	0	6s	+6	27 °	25 °
42	Tmp	111	9.126	11:31:54.3	11:31:44.0	0	10s	-10	25 °	25 °
43	Tmp	112	9.264	11:32:13.9	11:32:16.2	0	2s	+2	12 °	25 °
44	Tmp	118	0.839	12:26:52.0	12:27:03.4	0	11s	+11	39 °	25 °
45	Tmp	120	1.694	12:28:29.9	12:28:37.0	0	7s	+7	38 °	25 °
46	Tmp	122	1.963	12:29:02.9	12:29:09.0	0	6s	+6	32 °	25 °
47	Tmp	128	2.652	12:31:35.2	12:31:30.0	0	5s	-5	19 °	25 °
48	Tmp	129	2.965	12:32:09.5	12:32:16.9	0	7s	+7	27 °	24 °
49	Tmp	132	3.477	12:33:12.5	12:33:27.5	0	15s	+15	38 °	24 °
50	Tmp	134	3.736	12:33:43.8	12:33:59.0	0	15s	+15	36 °	24 °
51	Tmp	136	3.965	12:34:17.3	12:34:29.7	0	12s	+12	34 °	25 °
52	Tmp	137	4.163	12:34:44.9	12:34:56.0	0	11s	+11	33 °	25 °

PC	Tp	Trc	DistPC	Ideal	Passagem	Pen	Erro	Pontos	NoPC	AtePC
53	Tmp	142	4.786	12:36:23.4	12:36:23.7	0	0s	0	3 °	24 °
54	Tmp	142	5.053	12:36:55.4	12:36:50.1	0	5s	-5	26 °	24 °
55	Tmp	143	5.309	12:37:28.0	12:38:09.1	0	41s	[+41]	44 °	24 °
56	Tmp	143	5.545	12:37:59.5	12:38:35.2	0	36s	[+36]	40 °	25 °
57	Tmp	146	0.116	12:39:33.9	12:39:38.9	0	5s	+5	26 °	25 °
58	Tmp	147	0.619	12:40:35.6	12:40:27.5	0	8s	-8	38 °	25 °
59	Tmp	150	0.854	12:41:02.6	12:40:58.6	0	4s	-4	30 °	25 °
60	Tmp	155	1.579	12:42:30.2	12:42:33.0	0	3s	+3	27 °	25 °
61	Tmp	157	1.766	12:42:51.8	12:42:57.2	0	5s	+5	33 °	27 °
62	Tmp	159	2.216	12:43:54.8	12:43:51.4	0	3s	-3	27 °	27 °
63	Tmp	161	2.906	12:45:17.5	12:45:07.4	0	10s	-10	41 °	27 °
64	Tmp	163	3.209	12:45:54.6	12:45:47.9	0	7s	-7	40 °	27 °
65	Tmp	165	3.658	12:46:45.0	12:46:50.1	0	5s	+5	31 °	27 °
66	Tmp	165	4.098	12:47:25.7	12:47:33.1	0	7s	+7	39 °	27 °
67	Tmp	169	4.753	12:48:43.2	12:48:44.6	0	1s	+1	19 °	27 °
68	Tmp	170	4.982	12:49:04.4	12:49:07.0	0	3s	+3	24 °	27 °
69	Tmp	175	6.038	12:51:01.2	12:51:04.8	0	4s	+4	32 °	27 °
70	Tmp	175	6.412	12:51:42.0	12:51:45.9	0	4s	+4	32 °	28 °
71	Tmp	182	0.487	12:55:19.5	12:55:35.8	0	16s	+16	43 °	28 °
72	Tmp	185	0.853	12:56:17.9	12:56:30.9	0	13s	+13	42 °	28 °
73	Tmp	187	1.242	12:57:13.6	12:57:16.3	0	3s	+3	14 °	28 °
74	Tmp	189	1.515	12:57:55.8	12:57:56.2	0	0s	0	5 °	28 °
75	Tmp	190	1.841	12:58:41.2	12:58:39.7	0	2s	-2	19 °	28 °
76	Tmp	192	2.080	12:59:19.1	12:59:26.5	0	7s	+7	42 °	28 °
77	Tmp	196	2.663	13:00:55.8	13:01:13.7	0	18s	+18	38 °	28 °
78	Tmp	199	3.567	13:02:38.9	13:03:12.9	0	34s	[+34]	41 °	28 °
79	Tmp	200	4.453	13:04:00.1	13:04:27.1	0	27s	[+27]	40 °	28 °
80	Tmp	203	4.998	13:05:01.1	13:05:15.1	0	14s	+14	40 °	28 °

Num	58	Pen	0	PCZ	5	Total PP	607	Col. Final	28°
-----	----	-----	---	-----	---	----------	-----	------------	-----





SALVADOR - BA - Mitsubishi MotorSports 2023

Performance Individual

PC	Tp	Trc	DistPC	Ideal	Passagem	Pen	Erro	Pontos	NoPC	AtePC	PC	Tp	Trc	DistPC	Ideal	Passagem	Pen	Erro	Pontos	NoPC	AtePC										
N u m	59	59 / Rodrigo Olivieri Macedo / Silvio Schindler										53	Tmp	142	4.786	12:37:23.4	12:37:26.5	0	3s	+3	17°	43°									
		Cat / NL / Largada		LIGHT / 59 / 09:29:00										54	Tmp	142	5.053	12:37:55.4	12:37:52.9	0	3s	-3	22°	43°							
	38°	Salvador-BA			PAJERO SPORT HPE 2.4 DI-D 4X4 A							55	Tmp	143	5.309	12:38:28.0	12:38:26.3	0	2s	-2	18°	41°									
PC	Tp	Trc	DistPC	Ideal	Passagem	Pen	Erro	Pontos	NoPC	AtePC	PC	Tp	Trc	DistPC	Ideal	Passagem	Pen	Erro	Pontos	NoPC	AtePC										
1	Tmp	2	0.217	10:09:28.9	10:09:41.3	0	12s	+12	52°	45°	56	Tmp	143	5.545	12:38:59.5	12:38:57.7	0	2s	-2	18°	41°										
2	Tmp	5	0.963	10:11:02.2	10:11:18.0	0	16s	+16	47°	52°	57	Tmp	146	0.116	12:40:33.9	12:39:44.8	0	49s	-49	46°	41°										
3	Tmp	7	1.734	10:12:31.6	10:12:41.9	0	10s	+10	37°	47°	58	Tmp	147	0.619	12:41:35.6	12:40:44.6	0	51s	-51	51°	41°										
4	Tmp	12	2.764	10:15:10.8	10:15:11.9	0	1s	+1	12°	36°	59	Tmp	150	0.854	12:42:02.6	12:41:14.4	0	48s	-48	51°	40°										
5	Tmp	14	3.244	10:16:20.3	10:16:20.6	0	0s	0	7°	30°	60	Tmp	155	1.579	12:43:30.2	12:42:48.9	0	41s	-41	51°	40°										
6	Tmp	16	3.966	10:18:05.0	10:18:03.6	0	1s	-1	11°	26°	61	Tmp	157	1.766	12:43:51.8	12:43:10.9	0	41s	-41	51°	40°										
7	Tmp	18	4.281	10:18:53.5	10:18:54.3	0	1s	+1	10°	26°	62	Tmp	159	2.216	12:44:54.8	12:44:20.7	0	34s	-34	49°	40°										
8	Tmp	21	0.235	10:22:43.1	10:22:10.8	0	32s	-32	46°	30°	63	Tmp	161	2.906	12:46:17.5	12:45:47.9	0	30s	-30	48°	40°										
9	Tmp	21	0.582	10:23:17.8	10:22:55.3	0	23s	-23	45°	33°	64	Tmp	163	3.209	12:46:54.6	12:46:26.3	0	28s	-28	48°	40°										
10	Tmp	25	1.107	10:24:12.7	10:24:01.8	0	11s	-11	41°	31°	65	Tmp	165	3.658	12:47:45.0	12:47:17.3	0	28s	-28	48°	40°										
11	Tmp	28	1.842	10:25:43.1	10:25:38.5	0	5s	-5	33°	34°	66	Tmp	165	4.098	12:48:25.7	12:48:04.8	0	21s	-21	47°	39°										
12	Tmp	30	2.073	10:26:14.6	10:26:16.9	0	2s	+2	18°	33°	67	Tmp	169	4.753	12:49:43.2	12:49:28.2	0	15s	-15	48°	39°										
13	Tmp	34	2.567	10:27:24.4	10:27:27.6	0	3s	+3	28°	33°	68	Tmp	170	4.982	12:50:04.4	12:49:54.7	0	10s	-10	41°	39°										
14	Tmp	38	0.156	10:39:23.0	10:39:29.8	0	7s	+7	31°	33°	69	Tmp	175	6.038	12:52:01.2	12:51:58.6	0	3s	-3	29°	39°										
15	Tmp	38	0.786	10:40:38.6	10:40:42.6	0	4s	+4	28°	32°	70	Tmp	175	6.412	12:52:42.0	12:52:43.7	0	2s	+2	22°	39°										
16	Tmp	41	1.717	10:42:39.1	10:42:50.1	0	11s	+11	42°	32°	71	Tmp	182	0.487	12:56:19.5	12:56:11.2	0	8s	-8	33°	39°										
17	Tmp	43	2.587	10:44:25.2	10:44:35.5	0	10s	+10	38°	32°	72	Tmp	185	0.853	12:57:17.9	12:57:19.7	0	2s	+2	11°	39°										
18	Tmp	45	0.304	10:55:32.8	10:57:47.1	0	2m14s	[+134]	62°	33°	73	Tmp	187	1.242	12:58:13.6	12:58:20.0	0	6s	+6	32°	39°										
19	Tmp	50	1.496	11:00:45.2	11:02:13.5	0	1m28s	+88	61°	34°	74	Tmp	189	1.515	12:58:55.8	12:58:55.1	0	1s	-1	12°	39°										
20	Tmp	52	1.919	11:02:15.3	11:03:36.1	0	1m21s	+81	61°	37°	75	Tmp	190	1.841	12:59:41.2	12:59:40.2	0	1s	-1	8°	39°										
21	Tmp	53	2.144	11:02:47.0	11:04:08.4	0	1m21s	+81	60°	40°	76	Tmp	192	2.080	13:00:19.1	13:00:22.2	0	3s	+3	23°	39°										
22	Tmp	57	0.541	11:09:20.1	11:10:41.4	0	1m21s	+81	60°	41°	77	Tmp	196	2.663	13:01:55.8	13:01:59.4	0	4s	+4	19°	39°										
23	Tmp	59	1.174	11:10:39.3	11:11:57.8	0	1m19s	+79	59°	44°	78	Tmp	199	3.567	13:03:38.9	13:03:37.2	0	2s	-2	10°	39°										
24	Tmp	65	2.453	11:13:53.2	11:14:59.1	0	1m06s	+66	58°	45°	79	Tmp	200	4.453	13:05:00.1	13:04:59.4	0	1s	-1	11°	38°										
25	Tmp	66	2.685	11:14:31.0	11:15:38.0	0	1m07s	+67	58°	46°	80	Tmp	203	4.998	13:06:01.1	13:06:01.0	0	0s	0	5°	38°										
26	Tmp	69	3.056	11:15:37.6	11:16:46.5	0	1m09s	+69	58°	46°	<table border="1" style="width: 100%; border-collapse: collapse;"> <tr> <td>Num</td><td>59</td><td>Pen</td><td>0</td><td>PCZ</td><td>4</td><td>Total PP</td><td>1858</td><td>Col. Final</td><td>38°</td> </tr> </table>											Num	59	Pen	0	PCZ	4	Total PP	1858	Col. Final	38°
Num	59	Pen	0	PCZ	4	Total PP	1858	Col. Final	38°																						
27	Tmp	71	3.495	11:17:06.8	11:18:07.2	0	1m00s	+60	54°	47°																					
28	Tmp	73	3.987	11:18:23.3	11:19:13.9	0	51s	+51	53°	47°																					
29	Tmp	74	4.168	11:18:45.1	11:19:35.8	0	51s	+51	52°	47°																					
30	Tmp	77	4.548	11:19:58.7	11:20:54.6	0	56s	+56	53°	48°																					
31	Tmp	79	4.708	11:20:18.9	11:21:16.2	0	57s	+57	53°	49°																					
32	Tmp	81	4.896	11:20:56.4	11:22:10.6	0	1m14s	+74	49°	47°																					
33	Tmp	83	5.053	11:21:29.0	11:24:30.1	0	3m01s	[+181]	59°	47°																					
34	Tmp	83	5.190	11:21:49.5	11:24:50.4	0	3m01s	[+181]	59°	48°																					
35	Tmp	84	5.702	11:23:15.1	11:25:55.4	0	2m40s	[+160]	55°	48°																					
36	Tmp	85	5.858	11:23:43.8	11:26:20.5	0	2m37s	[+157]	55°	47°																					
37	Tmp	88	6.144	11:24:36.7	11:26:59.8	0	2m23s	[+143]	54°	47°																					
38	Tmp	91	6.398	11:25:25.0	11:27:32.8	0	2m08s	[+128]	54°	47°																					
39	Tmp	93	7.064	11:26:46.1	11:28:33.2	0	1m47s	[+107]	53°	47°																					
40	Tmp	96	7.692	11:28:19.5	11:29:46.7	0	1m27s	+87	52°	47°																					
41	Tmp	103	8.434	11:30:19.7	11:31:34.6	0	1m15s	+75	52°	46°																					
42	Tmp	111	9.126	11:32:54.3	11:33:42.1	0	48s	+48	47°	46°																					
43	Tmp	112	9.264	11:33:13.9	11:34:09.4	0	56s	+56	49°	46°																					
44	Tmp	118	0.839	12:27:52.0	12:27:44.0	0	8s	-8	35°	45°																					
45	Tmp	120	1.694	12:29:29.9	12:29:25.9	0	4s	-4	27°	45°																					
46	Tmp	122	1.963	12:30:02.9	12:30:03.2	0	0s	0	2°	45°																					
47	Tmp	128	2.652	12:32:35.2	12:32:33.2	0	2s	-2	9°	45°																					
48	Tmp	129	2.965	12:33:09.5	12:33:09.9	0	0s	0	3°	45°																					
49	Tmp	132	3.477	12:34:12.5	12:34:14.8	0	2s	+2	14°	44°																					
50	Tmp	134	3.736	12:34:43.8	12:34:46.7	0	3s	+3	19°	43°																					
51	Tmp	136	3.965	12:35:17.3	12:35:30.7	0	13s	+13	35°	43°																					
52	Tmp	137	4.163	12:35:44.9	12:35:55.8	0	11s	+11	32°	43°																					





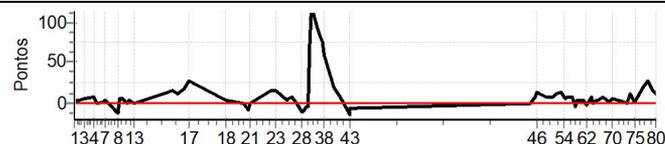
SALVADOR - BA - Mitsubishi MotorSports 2023

Performance Individual

PC	Tp	Trc	DistPC	Ideal	Passagem	Pen	Erro	Pontos	NoPC	AtePC
N u m	60	60 / Marcel Sampaio Queiroz Motta / Bruna Bittencourt de Santana								
		Cat / NL / Largada		LIGHT / 60 / 09:30:00						
		Salvador-BA				PAJERO DAKAR 3.2L D A/T				
PC	Tp	Trc	DistPC	Ideal	Passagem	Pen	Erro	Pontos	NoPC	AtePC
1	Tmp	2	0.217	10:10:28.9	10:10:31.9	0	3s	+3	20°	16°
2	Tmp	5	0.963	10:12:02.2	10:12:04.1	0	2s	+2	23°	22°
3	Tmp	7	1.734	10:13:31.6	10:13:36.3	0	5s	+5	32°	24°
4	Tmp	12	2.764	10:16:10.8	10:16:18.1	0	7s	+7	31°	27°
5	Tmp	14	3.244	10:17:20.3	10:17:20.4	0	0s	0	6°	19°
6	Tmp	16	3.966	10:19:05.0	10:19:06.4	0	1s	+1	10°	17°
7	Tmp	18	4.281	10:19:53.5	10:19:55.8	0	2s	+2	18°	16°
8	Tmp	21	0.235	10:23:43.1	10:23:30.9	0	12s	-12	38°	21°
9	Tmp	21	0.582	10:24:17.8	10:24:22.9	0	5s	+5	34°	20°
10	Tmp	25	1.107	10:25:12.7	10:25:18.0	0	5s	+5	33°	20°
11	Tmp	28	1.842	10:26:43.1	10:26:40.7	0	2s	-2	25°	22°
12	Tmp	30	2.073	10:27:14.6	10:27:17.6	0	3s	+3	23°	20°
13	Tmp	34	2.567	10:28:24.4	10:28:23.0	0	1s	-1	14°	19°
14	Tmp	38	0.156	10:40:23.0	10:40:37.2	0	14s	+14	39°	20°
15	Tmp	38	0.786	10:41:38.6	10:41:48.8	0	10s	+10	40°	21°
16	Tmp	41	1.717	10:43:39.1	10:43:56.0	0	17s	+17	47°	25°
17	Tmp	43	2.587	10:45:25.2	10:45:51.5	0	26s	+26	48°	27°
18	Tmp	45	0.304	10:56:32.8	10:56:36.1	0	3s	+3	31°	26°
19	Tmp	50	1.496	11:01:45.2	11:01:43.3	0	2s	-2	12°	24°
20	Tmp	52	1.919	11:03:15.3	11:03:06.1	0	9s	-9	33°	23°
21	Tmp	53	2.144	11:03:47.0	11:03:45.6	0	1s	-1	10°	23°
22	Tmp	57	0.541	11:10:20.1	11:10:35.4	0	15s	+15	45°	23°
23	Tmp	59	1.174	11:11:39.3	11:11:55.0	0	16s	+16	43°	25°
24	Tmp	65	2.453	11:14:53.2	11:14:55.6	0	2s	+2	19°	25°
25	Tmp	66	2.685	11:15:31.0	11:15:36.2	0	5s	+5	40°	25°
26	Tmp	69	3.056	11:16:37.6	11:16:44.0	0	6s	+6	38°	25°
27	Tmp	71	3.495	11:18:06.8	11:18:05.0	0	2s	-2	17°	24°
28	Tmp	73	3.987	11:19:23.3	11:19:11.9	0	11s	-11	36°	24°
29	Tmp	74	4.168	11:19:45.1	11:19:33.9	0	11s	-11	37°	25°
30	Tmp	77	4.548	11:20:58.7	11:20:52.6	0	6s	-6	30°	23°
31	Tmp	79	4.708	11:21:18.9	11:21:13.9	0	5s	-5	23°	23°
32	Tmp	81	4.896	11:21:56.4	11:23:06.1	0	1m10s	[+70]	48°	23°
33	Tmp	83	5.053	11:22:29.0	11:24:22.2	0	1m53s	[+113]	53°	24°
34	Tmp	83	5.190	11:22:49.5	11:24:42.5	0	1m53s	[+113]	53°	24°
35	Tmp	84	5.702	11:24:15.1	11:25:46.5	0	1m31s	[+91]	47°	25°
36	Tmp	85	5.858	11:24:43.8	11:26:08.5	0	1m25s	[+85]	44°	26°
37	Tmp	88	6.144	11:25:36.7	11:26:53.0	0	1m16s	[+76]	45°	29°
38	Tmp	91	6.398	11:26:25.0	11:27:23.2	0	58s	[+58]	40°	30°
39	Tmp	93	7.064	11:27:46.1	11:28:24.0	0	38s	[+38]	37°	31°
40	Tmp	96	7.692	11:29:19.5	11:29:37.8	0	18s	+18	36°	30°
41	Tmp	103	8.434	11:31:19.7	11:31:26.4	0	7s	+7	29°	29°
42	Tmp	111	9.126	11:33:54.3	11:33:39.5	0	15s	-15	32°	28°
43	Tmp	112	9.264	11:34:13.9	11:34:07.1	0	7s	-7	28°	28°
44	Tmp	118	0.839	12:28:52.0	12:28:50.5	0	2s	-2	13°	28°
45	Tmp	120	1.694	12:30:29.9	12:30:36.6	0	7s	+7	37°	28°
46	Tmp	122	1.963	12:31:02.9	12:31:15.5	0	13s	+13	39°	28°
47	Tmp	128	2.652	12:33:35.2	12:33:43.6	0	8s	+8	30°	28°
48	Tmp	129	2.965	12:34:09.5	12:34:15.8	0	6s	+6	26°	27°
49	Tmp	132	3.477	12:35:12.5	12:35:19.9	0	7s	+7	30°	26°
50	Tmp	134	3.736	12:35:43.8	12:35:50.1	0	6s	+6	26°	26°
51	Tmp	136	3.965	12:36:17.3	12:36:26.4	0	9s	+9	30°	26°
52	Tmp	137	4.163	12:36:44.9	12:36:56.6	0	12s	+12	35°	26°

PC	Tp	Trc	DistPC	Ideal	Passagem	Pen	Erro	Pontos	NoPC	AtePC
53	Tmp	142	4.786	12:38:23.4	12:38:36.8	0	13s	+13	34°	25°
54	Tmp	142	5.053	12:38:55.4	12:39:02.6	0	7s	+7	28°	25°
55	Tmp	143	5.309	12:39:28.0	12:39:33.4	0	5s	+5	25°	25°
56	Tmp	143	5.545	12:39:59.5	12:40:06.5	0	7s	+7	27°	24°
57	Tmp	146	0.116	12:41:33.9	12:41:41.6	0	8s	+8	33°	24°
58	Tmp	147	0.619	12:42:35.6	12:42:29.5	0	6s	-6	35°	24°
59	Tmp	150	0.854	12:43:02.6	12:43:06.0	0	3s	+3	27°	24°
60	Tmp	155	1.579	12:44:30.2	12:44:32.8	0	3s	+3	26°	24°
61	Tmp	157	1.766	12:44:51.8	12:44:55.7	0	4s	+4	30°	25°
62	Tmp	159	2.216	12:45:54.8	12:45:52.2	0	3s	-3	26°	25°
63	Tmp	161	2.906	12:47:17.5	12:47:23.2	0	6s	+6	38°	25°
64	Tmp	163	3.209	12:47:54.6	12:47:52.2	0	2s	-2	24°	25°
65	Tmp	165	3.658	12:48:45.0	12:48:48.7	0	4s	+4	26°	25°
66	Tmp	165	4.098	12:49:25.7	12:49:29.5	0	4s	+4	30°	24°
67	Tmp	169	4.753	12:50:43.2	12:50:49.3	0	6s	+6	36°	25°
68	Tmp	170	4.982	12:51:04.4	12:51:11.0	0	7s	+7	38°	24°
69	Tmp	175	6.038	12:53:01.2	12:53:02.3	0	1s	+1	17°	24°
70	Tmp	175	6.412	12:53:42.0	12:53:46.6	0	5s	+5	36°	24°
71	Tmp	182	0.487	12:57:19.5	12:57:20.7	0	1s	+1	6°	24°
72	Tmp	185	0.853	12:58:17.9	12:58:16.7	0	1s	-1	4°	24°
73	Tmp	187	1.242	12:59:13.6	12:59:23.6	0	10s	+10	41°	24°
74	Tmp	189	1.515	12:59:55.8	13:00:00.1	0	4s	+4	35°	24°
75	Tmp	190	1.841	13:00:41.2	13:00:42.5	0	1s	+1	7°	24°
76	Tmp	192	2.080	13:01:19.1	13:01:24.3	0	5s	+5	34°	24°
77	Tmp	196	2.663	13:02:55.8	13:03:13.9	0	18s	+18	37°	24°
78	Tmp	199	3.567	13:04:38.9	13:05:04.4	0	26s	+26	39°	24°
79	Tmp	200	4.453	13:06:00.1	13:06:16.1	0	16s	+16	38°	26°
80	Tmp	203	4.998	13:07:01.1	13:07:12.9	0	12s	+12	39°	27°

Num 60 Pen 0 PCZ 1 Total PP 514 Col. Final 27°

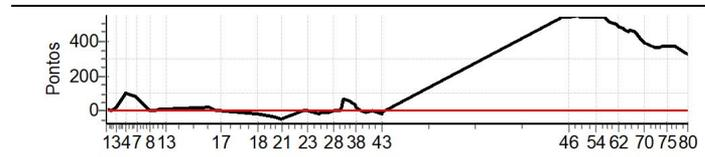




SALVADOR - BA - Mitsubishi MotorSports 2023

Performance Individual

PC	Tp	Trc	DistPC	Ideal	Passagem	Pen	Erro	Pontos	NoPC	AtePC	PC	Tp	Trc	DistPC	Ideal	Passagem	Pen	Erro	Pontos	NoPC	AtePC										
N u m	61	61 / Jose Gustavo Brito Teixeira / Thiara Lagasse Fadini Teixeira																													
		Cat / NL / Largada LIGHT / 61 / 09:31:00																													
		Salvador-BA L200 TRITON SPORT 4X4																													
1	Tmp	2	0.217	10:11:28.9	10:11:38.1	0	9s	+9	46°	39°	53	Tmp	142	4.786	12:39:23.4	12:48:23.3	0	9m00s	+540	66°	48°										
2	Tmp	5	0.963	10:13:02.2	10:13:08.0	0	6s	+6	39°	39°	54	Tmp	142	5.053	12:39:55.4	12:49:02.5	0	9m07s	[+547]	66°	48°										
3	Tmp	7	1.734	10:14:31.6	10:14:47.9	0	16s	+16	49°	39°	55	Tmp	143	5.309	12:40:28.0	12:49:29.2	0	9m01s	+541	66°	51°										
4	Tmp	12	2.764	10:17:10.8	10:18:50.7	0	1m40s	+100	57°	42°	56	Tmp	143	5.545	12:40:59.5	12:50:04.7	0	9m05s	[+545]	66°	53°										
5	Tmp	14	3.244	10:18:20.3	10:19:57.5	0	1m37s	+97	55°	50°	57	Tmp	146	0.116	12:42:33.9	12:51:38.8	0	9m05s	[+545]	65°	53°										
6	Tmp	16	3.966	10:20:05.0	10:21:30.7	0	1m26s	+86	52°	50°	58	Tmp	147	0.619	12:43:35.6	12:52:16.7	0	8m41s	+521	65°	53°										
7	Tmp	18	4.281	10:20:53.5	10:22:12.6	0	1m19s	+79	51°	50°	59	Tmp	150	0.854	12:44:02.6	12:52:41.5	0	8m39s	+519	65°	55°										
8	Tmp	21	0.235	10:24:43.1	10:24:40.0	0	3s	-3	19°	50°	60	Tmp	155	1.579	12:45:30.2	12:53:56.2	0	8m26s	+506	65°	57°										
9	Tmp	21	0.582	10:25:17.8	10:25:17.6	0	0s	0	11°	49°	61	Tmp	157	1.766	12:45:51.8	12:54:15.9	0	8m24s	+504	65°	57°										
10	Tmp	25	1.107	10:26:12.7	10:26:18.0	0	5s	+5	32°	49°	62	Tmp	159	2.216	12:46:54.8	12:55:00.1	0	8m05s	+485	65°	57°										
11	Tmp	28	1.842	10:27:43.1	10:27:52.1	0	9s	+9	39°	45°	63	Tmp	161	2.906	12:48:17.5	12:56:12.8	0	7m55s	+475	65°	59°										
12	Tmp	30	2.073	10:28:14.6	10:28:26.8	0	12s	+12	42°	46°	64	Tmp	163	3.209	12:48:54.6	12:56:40.5	0	7m46s	+466	65°	61°										
13	Tmp	34	2.567	10:29:24.4	10:29:39.6	0	15s	+15	42°	46°	65	Tmp	165	3.658	12:49:45.0	12:57:21.7	0	7m37s	+457	64°	61°										
14	Tmp	38	0.156	10:41:23.0	10:41:40.4	0	17s	+17	42°	44°	66	Tmp	165	4.098	12:50:25.7	12:58:12.6	0	7m47s	+467	64°	61°										
15	Tmp	38	0.786	10:42:38.6	10:43:02.6	0	24s	+24	49°	44°	67	Tmp	169	4.753	12:51:43.2	12:59:23.6	0	7m40s	+460	64°	61°										
16	Tmp	41	1.717	10:44:39.1	10:44:43.5	0	4s	+4	32°	44°	68	Tmp	170	4.982	12:52:04.4	12:59:39.7	0	7m35s	+455	64°	62°										
17	Tmp	43	2.587	10:46:25.2	10:46:27.1	0	2s	+2	22°	44°	69	Tmp	175	6.038	12:54:01.2	13:00:57.4	0	6m56s	+416	63°	62°										
18	Tmp	45	0.304	10:57:32.8	10:57:19.6	0	13s	-13	43°	44°	70	Tmp	175	6.412	12:54:42.0	13:01:18.3	0	6m36s	+396	63°	62°										
19	Tmp	50	1.496	11:02:45.2	11:02:09.4	0	36s	-36	54°	44°	71	Tmp	182	0.487	12:58:19.5	13:04:26.9	0	6m07s	+367	63°	62°										
20	Tmp	52	1.919	11:04:15.3	11:03:30.3	0	45s	-45	57°	44°	72	Tmp	185	0.853	12:59:17.9	13:05:21.5	0	6m04s	+364	63°	61°										
21	Tmp	53	2.144	11:04:47.0	11:04:05.2	0	42s	-42	56°	43°	73	Tmp	187	1.242	13:00:13.6	13:06:27.4	0	6m14s	+374	63°	61°										
22	Tmp	57	0.541	11:11:20.1	11:11:26.1	0	6s	+6	31°	43°	74	Tmp	189	1.515	13:00:55.8	13:07:12.6	0	6m17s	+377	63°	60°										
23	Tmp	59	1.174	11:12:39.3	11:12:43.5	0	4s	+4	33°	41°	75	Tmp	190	1.841	13:01:41.2	13:07:56.4	0	6m15s	+375	63°	60°										
24	Tmp	65	2.453	11:15:53.2	11:15:39.3	0	14s	-14	45°	40°	76	Tmp	192	2.080	13:02:19.1	13:08:34.0	0	6m15s	+375	63°	60°										
25	Tmp	66	2.685	11:16:31.0	11:16:22.4	0	9s	-9	44°	40°	77	Tmp	196	2.663	13:03:55.8	13:10:10.5	0	6m15s	+375	62°	60°										
26	Tmp	69	3.056	11:17:37.6	11:17:33.0	0	5s	-5	33°	40°	78	Tmp	199	3.567	13:05:38.9	13:11:38.2	0	5m59s	+359	62°	61°										
27	Tmp	71	3.495	11:19:06.8	11:19:00.3	0	7s	-7	37°	39°	79	Tmp	200	4.453	13:07:00.1	13:12:40.2	0	5m40s	+340	62°	61°										
28	Tmp	73	3.987	11:20:23.3	11:20:24.3	0	1s	+1	6°	39°	80	Tmp	203	4.998	13:08:01.1	13:13:27.4	0	5m26s	+326	62°	61°										
29	Tmp	74	4.168	11:20:45.1	11:20:47.8	0	3s	+3	23°	39°	<table border="1"> <tr> <td>Num</td><td>61</td><td>Pen</td><td>0</td><td>PCZ</td><td>1</td><td>Total PP</td><td>14026</td><td>Col. Final</td><td>61°</td> </tr> </table>											Num	61	Pen	0	PCZ	1	Total PP	14026	Col. Final	61°
Num	61	Pen	0	PCZ	1	Total PP	14026	Col. Final	61°																						
30	Tmp	77	4.548	11:21:58.7	11:22:01.0	0	2s	+2	14°	37°																					
31	Tmp	79	4.708	11:22:18.9	11:22:25.2	0	6s	+6	25°	36°																					
32	Tmp	81	4.896	11:22:56.4	11:23:18.8	0	22s	+22	28°	36°																					
33	Tmp	83	5.053	11:23:29.0	11:24:32.4	0	1m03s	+63	46°	36°																					
34	Tmp	83	5.190	11:23:49.5	11:24:53.7	0	1m04s	+64	46°	38°																					
35	Tmp	84	5.702	11:25:15.1	11:26:08.2	0	53s	+53	38°	39°																					
36	Tmp	85	5.858	11:25:43.8	11:26:31.6	0	48s	+48	38°	38°																					
37	Tmp	88	6.144	11:26:36.7	11:27:18.1	0	41s	+41	38°	38°																					
38	Tmp	91	6.398	11:27:25.0	11:27:47.3	0	22s	+22	36°	38°																					
39	Tmp	93	7.064	11:28:46.1	11:28:46.7	0	1s	+1	15°	36°																					
40	Tmp	96	7.692	11:30:19.5	11:30:14.0	0	6s	-6	30°	36°																					
41	Tmp	103	8.434	11:32:19.7	11:32:21.0	0	1s	+1	11°	35°																					
42	Tmp	111	9.126	11:34:54.3	11:34:35.6	0	19s	-19	36°	36°																					
43	Tmp	112	9.264	11:35:13.9	11:35:06.2	0	8s	-8	29°	35°																					
44	Tmp	118	0.839	12:29:52.0	12:38:50.6	0	8m59s	+539	64°	37°																					
45	Tmp	120	1.694	12:31:29.9	12:40:36.2	0	9m06s	[+546]	64°	38°																					
46	Tmp	122	1.963	12:32:02.9	12:41:06.8	0	9m04s	[+544]	64°	38°																					
47	Tmp	128	2.652	12:34:35.2	12:43:47.3	0	9m12s	[+552]	62°	38°																					
48	Tmp	129	2.965	12:35:09.5	12:44:16.2	0	9m07s	[+547]	62°	40°																					
49	Tmp	132	3.477	12:36:12.5	12:45:15.9	0	9m03s	[+543]	65°	43°																					
50	Tmp	134	3.736	12:36:43.8	12:45:44.8	0	9m01s	+541	66°	44°																					
51	Tmp	136	3.965	12:37:17.3	12:46:19.0	0	9m02s	+542	66°	45°																					
52	Tmp	137	4.163	12:37:44.9	12:46:44.0	0	8m59s	+539	66°	47°																					





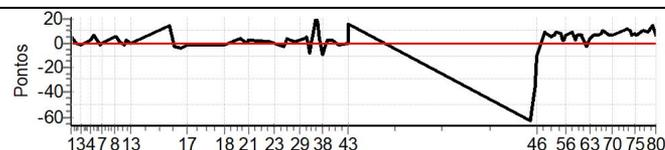
SALVADOR - BA - Mitsubishi MotorSports 2023

Performance Individual

PC	Tp	Trc	DistPC	Ideal	Passagem	Pen	Erro	Pontos	NoPC	AtePC
N u m	62	62 / Franklin Maia Sousa Júnior / Marcos Henrique Santos Menezes								
		Cat / NL / Largada		LIGHT / 62 / 09:32:00						
		Salvador-BA				ASX 2.0 AWD CVT				
PC	Tp	Trc	DistPC	Ideal	Passagem	Pen	Erro	Pontos	NoPC	AtePC
1	Tmp	2	0.217	10:12:28.9	10:12:34.1	0	5s	+5	30°	24°
2	Tmp	5	0.963	10:14:02.2	10:14:02.2	0	0s	0	8°	8°
3	Tmp	7	1.734	10:15:31.6	10:15:30.8	0	1s	-1	15°	12°
4	Tmp	12	2.764	10:18:10.8	10:18:13.2	0	2s	+2	19°	12°
5	Tmp	14	3.244	10:19:20.3	10:19:27.4	0	7s	+7	26°	17°
6	Tmp	16	3.966	10:21:05.0	10:21:03.7	0	1s	-1	9°	14°
7	Tmp	18	4.281	10:21:53.5	10:21:53.9	0	0s	0	5°	12°
8	Tmp	21	0.235	10:25:43.1	10:25:48.3	0	5s	+5	26°	13°
9	Tmp	21	0.582	10:26:17.8	10:26:22.5	0	5s	+5	33°	16°
10	Tmp	25	1.107	10:27:12.7	10:27:13.4	0	1s	+1	15°	16°
11	Tmp	28	1.842	10:28:43.1	10:28:42.0	0	1s	-1	12°	16°
12	Tmp	30	2.073	10:29:14.6	10:29:16.8	0	2s	+2	17°	14°
13	Tmp	34	2.567	10:30:24.4	10:30:24.1	0	0s	0	1°	11°
14	Tmp	38	0.156	10:42:23.0	10:42:37.0	0	14s	[+14]	38°	16°
15	Tmp	38	0.786	10:43:38.6	10:43:36.9	0	2s	-2	21°	15°
16	Tmp	41	1.717	10:45:39.1	10:45:34.8	0	4s	-4	31°	16°
17	Tmp	43	2.587	10:47:25.2	10:47:23.8	0	1s	-1	14°	14°
18	Tmp	45	0.304	10:58:32.8	10:58:31.9	0	1s	-1	13°	14°
19	Tmp	50	1.496	11:03:45.2	11:03:49.3	0	4s	+4	23°	13°
20	Tmp	52	1.919	11:05:15.3	11:05:15.6	0	0s	0	6°	12°
21	Tmp	53	2.144	11:05:47.0	11:05:50.3	0	3s	+3	24°	12°
22	Tmp	57	0.541	11:12:20.1	11:12:21.3	0	1s	+1	18°	12°
23	Tmp	59	1.174	11:13:39.3	11:13:39.2	0	0s	0	6°	12°
24	Tmp	65	2.453	11:16:53.2	11:16:51.3	0	2s	-2	18°	12°
25	Tmp	66	2.685	11:17:31.0	11:17:34.8	0	4s	+4	38°	12°
26	Tmp	69	3.056	11:18:37.6	11:18:40.6	0	3s	+3	26°	13°
27	Tmp	71	3.495	11:20:06.8	11:20:08.2	0	1s	+1	9°	12°
28	Tmp	73	3.987	11:21:23.3	11:21:26.5	0	3s	+3	17°	13°
29	Tmp	74	4.168	11:21:45.1	11:21:48.3	0	3s	+3	22°	12°
30	Tmp	77	4.548	11:22:58.7	11:23:03.1	0	4s	+4	24°	12°
31	Tmp	79	4.708	11:23:18.9	11:23:24.0	0	5s	+5	22°	12°
32	Tmp	81	4.896	11:23:56.4	11:23:56.6	0	0s	0	2°	12°
33	Tmp	83	5.053	11:24:29.0	11:24:21.4	0	8s	-8	20°	12°
34	Tmp	83	5.190	11:24:49.5	11:24:49.5	0	0s	0	3°	12°
35	Tmp	84	5.702	11:26:15.1	11:26:36.1	0	21s	[+21]	31°	12°
36	Tmp	85	5.858	11:26:43.8	11:27:00.8	0	17s	[+17]	31°	12°
37	Tmp	88	6.144	11:27:36.7	11:27:40.8	0	4s	+4	22°	14°
38	Tmp	91	6.398	11:28:25.0	11:28:16.1	0	9s	-9	28°	13°
39	Tmp	93	7.064	11:29:46.1	11:29:49.0	0	3s	+3	27°	14°
40	Tmp	96	7.692	11:31:19.5	11:31:22.4	0	3s	+3	24°	14°
41	Tmp	103	8.434	11:33:19.7	11:33:18.6	0	1s	-1	10°	13°
42	Tmp	111	9.126	11:35:54.3	11:35:54.3	0	0s	0	2°	13°
43	Tmp	112	9.264	11:36:13.9	11:36:30.1	0	16s	[+16]	36°	13°
44	Tmp	118	0.839	12:30:52.0	12:29:49.4	0	1m03s	-63	53°	16°
45	Tmp	120	1.694	12:32:29.9	12:31:55.3	0	35s	-35	49°	19°
46	Tmp	122	1.963	12:33:02.9	12:32:51.6	0	11s	-11	37°	20°
47	Tmp	128	2.652	12:35:35.2	12:35:43.8	0	9s	+9	33°	20°
48	Tmp	129	2.965	12:36:09.5	12:36:17.4	0	8s	+8	34°	20°
49	Tmp	132	3.477	12:37:12.5	12:37:17.9	0	5s	+5	23°	20°
50	Tmp	134	3.736	12:37:43.8	12:37:51.1	0	7s	+7	28°	19°
51	Tmp	136	3.965	12:38:17.3	12:38:24.0	0	7s	+7	28°	19°
52	Tmp	137	4.163	12:38:44.9	12:38:53.7	0	9s	+9	28°	19°

PC	Tp	Trc	DistPC	Ideal	Passagem	Pen	Erro	Pontos	NoPC	AtePC
53	Tmp	142	4.786	12:40:23.4	12:40:31.5	0	8s	+8	30°	19°
54	Tmp	142	5.053	12:40:55.4	12:40:58.8	0	3s	+3	21°	19°
55	Tmp	143	5.309	12:41:28.0	12:41:31.4	0	3s	+3	22°	18°
56	Tmp	143	5.545	12:41:59.5	12:42:06.6	0	7s	+7	26°	18°
57	Tmp	146	0.116	12:43:33.9	12:43:43.2	0	9s	+9	37°	18°
58	Tmp	147	0.619	12:44:35.6	12:44:39.0	0	3s	+3	29°	19°
59	Tmp	150	0.854	12:45:02.6	12:45:09.4	0	7s	+7	40°	19°
60	Tmp	155	1.579	12:46:30.2	12:46:36.3	0	6s	+6	34°	19°
61	Tmp	157	1.766	12:46:51.8	12:46:56.6	0	5s	+5	32°	19°
62	Tmp	159	2.216	12:47:54.8	12:47:52.1	0	3s	-3	25°	19°
63	Tmp	161	2.906	12:49:17.5	12:49:21.9	0	4s	+4	31°	19°
64	Tmp	163	3.209	12:49:54.6	12:50:00.8	0	6s	+6	38°	19°
65	Tmp	165	3.658	12:50:45.0	12:50:51.7	0	7s	+7	39°	19°
66	Tmp	165	4.098	12:51:25.7	12:51:32.9	0	7s	+7	38°	19°
67	Tmp	169	4.753	12:52:43.2	12:52:51.5	0	8s	+8	43°	19°
68	Tmp	170	4.982	12:53:04.4	12:53:15.3	0	11s	[+11]	44°	19°
69	Tmp	175	6.038	12:55:01.2	12:55:07.6	0	6s	+6	37°	19°
70	Tmp	175	6.412	12:55:42.0	12:55:48.1	0	6s	+6	40°	21°
71	Tmp	182	0.487	12:59:19.5	12:59:29.9	0	10s	+10	36°	22°
72	Tmp	185	0.853	13:00:17.9	13:00:30.1	0	12s	[+12]	41°	22°
73	Tmp	187	1.242	13:01:13.6	13:01:24.3	0	11s	[+11]	45°	22°
74	Tmp	189	1.515	13:01:55.8	13:02:02.6	0	7s	+7	42°	22°
75	Tmp	190	1.841	13:02:41.2	13:02:49.5	0	8s	+8	44°	22°
76	Tmp	192	2.080	13:03:19.1	13:03:26.4	0	7s	+7	41°	22°
77	Tmp	196	2.663	13:04:55.8	13:05:06.5	0	11s	+11	33°	22°
78	Tmp	199	3.567	13:06:38.9	13:06:47.7	0	9s	+9	32°	21°
79	Tmp	200	4.453	13:08:00.1	13:08:14.5	0	14s	[+14]	37°	21°
80	Tmp	203	4.998	13:09:01.1	13:09:07.7	0	7s	+7	37°	21°

Num 62 Pen 0 PCZ 8 Total PP 410 Col. Final 21°





SALVADOR - BA - Mitsubishi MotorSports 2023

Performance Individual

PC	Tp	Trc	DistPC	Ideal	Passagem	Pen	Erro	Pontos	NoPC	AtePC	PC	Tp	Trc	DistPC	Ideal	Passagem	Pen	Erro	Pontos	NoPC	AtePC										
N u m	63	63 / Fabio Brito Figueredo / Vinicius Magnavita Figueredo																													
				Cat / NL / Largada LIGHT / 63 / 09:33:00																											
	66°	Salvador-BA L200 TRITON 3.2 DIESEL MT/GLX																													
1	Tmp	2	0.217	10:13:28.9	10:13:23.0	0	6s	-6	35°	67°	53	Tmp	142	4.786	12:41:23.4	12:46:32.4	0	5m09s	+309	62°	66°										
2	Tmp	5	0.963	10:15:02.2	10:15:00.2	0	2s	-2	22°	43°	54	Tmp	142	5.053	12:41:55.4	12:46:58.2	0	5m03s	+303	62°	66°										
3	Tmp	7	1.734	10:16:31.6	10:16:33.3	0	2s	+2	24°	31°	55	Tmp	143	5.309	12:42:28.0	12:50:12.3	0	7m44s	+464	65°	66°										
4	Tmp	12	2.764	10:19:10.8	10:18:48.2	0	23s	-23	41°	41°	56	Tmp	143	5.545	12:42:59.5	12:50:51.4	0	7m52s	+472	65°	66°										
5	Tmp	14	3.244	10:20:20.3	10:19:55.7	0	25s	-25	40°	38°	57	Tmp	146	0.116	12:44:33.9	12:51:53.8	0	7m20s	+440	64°	66°										
6	Tmp	16	3.966	10:22:05.0	10:21:25.2	0	40s	-40	42°	41°	58	Tmp	147	0.619	12:45:35.6	12:52:32.8	0	6m57s	+417	63°	66°										
7	Tmp	18	4.281	10:22:53.5	10:22:09.0	0	45s	-45	42°	42°	59	Tmp	150	0.854	12:46:02.6	12:52:56.4	0	6m54s	+414	64°	66°										
8	Tmp	21	0.235	10:26:43.1	10:26:08.4	0	35s	-35	47°	43°	60	Tmp	155	1.579	12:47:30.2	12:53:59.3	0	6m29s	+389	63°	66°										
9	Tmp	21	0.582	10:27:17.8	10:26:37.8	0	40s	-40	48°	43°	61	Tmp	157	1.766	12:47:51.8	12:54:17.9	0	6m26s	+386	63°	66°										
10	Tmp	25	1.107	10:28:12.7	10:27:22.0	0	51s	-51	51°	46°	62	Tmp	159	2.216	12:48:54.8	12:55:03.0	0	6m08s	+368	63°	66°										
11	Tmp	28	1.842	10:29:43.1	10:28:47.0	0	56s	-56	52°	49°	63	Tmp	161	2.906	12:50:17.5	12:56:15.9	0	5m58s	+358	63°	66°										
12	Tmp	30	2.073	10:30:14.6	10:29:25.3	0	49s	-49	50°	50°	64	Tmp	163	3.209	12:50:54.6	12:56:42.4	0	5m48s	+348	63°	66°										
13	Tmp	34	2.567	10:31:24.4	10:30:39.0	0	45s	-45	50°	50°	65	Tmp	165	3.658	12:51:45.0	12:57:24.9	0	5m40s	+340	62°	66°										
14	Tmp	38	0.156	10:43:23.0	10:43:22.5	0	1s	-1	13°	50°	66	Tmp	165	4.098	12:52:25.7	12:58:14.1	0	5m48s	+348	62°	66°										
15	Tmp	38	0.786	10:44:38.6	10:44:34.6	0	4s	-4	27°	49°	67	Tmp	169	4.753	12:53:43.2	12:59:02.9	0	5m20s	+320	62°	66°										
16	Tmp	41	1.717	10:46:39.1	10:46:28.0	0	11s	-11	41°	48°	68	Tmp	170	4.982	12:54:04.4	12:59:19.2	0	5m15s	+315	62°	66°										
17	Tmp	43	2.587	10:48:25.2	10:48:23.9	0	1s	-1	13°	47°	69	Tmp	175	6.038	12:56:01.2	13:00:36.0	0	4m35s	+275	61°	66°										
18	Tmp	45	0.304	10:59:32.8	10:59:54.5	0	22s	+22	52°	47°	70	Tmp	175	6.412	12:56:42.0	13:00:59.7	0	4m18s	+258	61°	66°										
19	Tmp	50	1.496	11:04:45.2	11:04:34.2	0	11s	-11	39°	47°	71	Tmp	182	0.487	13:00:19.5	13:04:15.9	0	3m56s	+236	61°	66°										
20	Tmp	52	1.919	11:06:15.3	11:06:00.6	0	15s	-15	39°	46°	72	Tmp	185	0.853	13:01:17.9	13:05:19.9	0	4m02s	+242	62°	66°										
21	Tmp	53	2.144	11:06:47.0	11:08:21.1	0	1m34s	+94	62°	48°	73	Tmp	187	1.242	13:02:13.6	13:06:23.8	0	4m10s	+250	61°	66°										
22	Tmp	57	0.541	11:13:20.1	11:22:17.3	0	8m57s	+537	68°	47°	74	Tmp	189	1.515	13:02:55.8	13:07:10.1	0	4m14s	+254	61°	66°										
23	Tmp	59	1.174	11:14:39.3	11:23:29.7	0	8m50s	+530	69°	47°	75	Tmp	190	1.841	13:03:41.2	13:07:54.1	0	4m13s	+253	61°	66°										
24	Tmp	65	2.453	11:17:53.2	11:26:09.5	0	8m16s	+496	69°	49°	76	Tmp	192	2.080	13:04:19.1	13:08:31.1	0	4m12s	+252	61°	66°										
25	Tmp	66	2.685	11:18:31.0	11:26:43.6	0	8m13s	+493	69°	55°	77	Tmp	196	2.663	13:05:55.8	13:10:08.0	0	4m12s	+252	61°	66°										
26	Tmp	69	3.056	11:19:37.6	11:27:45.3	0	8m08s	+488	69°	56°	78	Tmp	199	3.567	13:07:38.9	13:11:27.8	0	3m49s	+229	61°	66°										
27	Tmp	71	3.495	11:21:06.8	11:29:09.5	0	8m03s	+483	67°	58°	79	Tmp	200	4.453	13:09:00.1	13:12:29.9	0	3m30s	+210	61°	66°										
28	Tmp	73	3.987	11:22:23.3	11:30:32.3	0	8m09s	+489	67°	59°	80	Tmp	203	4.998	13:10:01.1	13:13:17.1	0	3m16s	+196	61°	66°										
29	Tmp	74	4.168	11:22:45.1	11:30:52.8	0	8m08s	+488	68°	60°	<table border="1" style="width: 100%; border-collapse: collapse;"> <tr> <td>Num</td><td>63</td><td>Pen</td><td>0</td><td>PCZ</td><td>0</td><td>Total PP</td><td>18704</td><td>Col. Final</td><td>66°</td> </tr> </table>											Num	63	Pen	0	PCZ	0	Total PP	18704	Col. Final	66°
Num	63	Pen	0	PCZ	0	Total PP	18704	Col. Final	66°																						
30	Tmp	77	4.548	11:23:58.7	11:32:11.4	0	8m13s	+493	67°	61°																					
31	Tmp	79	4.708	11:24:18.9	11:32:31.3	0	8m12s	+492	67°	61°																					
32	Tmp	81	4.896	11:24:56.4	11:39:10.1	0	14m14s	[+600]	71°	62°																					
33	Tmp	83	5.053	11:25:29.0	11:39:32.9	0	14m04s	[+600]	71°	62°																					
34	Tmp	83	5.190	11:25:49.5	11:39:49.7	0	14m00s	[+600]	71°	63°																					
35	Tmp	84	5.702	11:27:15.1	11:40:50.5	0	13m35s	[+600]	68°	63°																					
36	Tmp	85	5.858	11:27:43.8	11:41:19.3	0	13m36s	[+600]	68°	63°																					
37	Tmp	88	6.144	11:28:36.7	11:42:07.2	0	13m31s	[+600]	68°	63°																					
38	Tmp	91	6.398	11:29:25.0	11:42:40.0	0	13m15s	[+600]	68°	64°																					
39	Tmp	93	7.064	11:30:46.1	11:43:47.5	0	13m01s	[+600]	68°	64°																					
40	Tmp	96	7.692	11:32:19.5	11:45:08.6	0	12m49s	+600	68°	66°																					
41	Tmp	103	8.434	11:34:19.7	11:46:36.1	0	12m16s	+600	68°	66°																					
42	Tmp	111	9.126	11:36:54.3	11:48:28.3	0	11m34s	+600	68°	66°																					
43	Tmp	112	9.264	11:37:13.9	11:48:45.4	0	11m32s	+600	68°	66°																					
44	Tmp	118	0.839	12:31:52.0	12:35:38.0	0	3m46s	+226	62°	66°																					
45	Tmp	120	1.694	12:33:29.9	12:37:28.2	0	3m58s	+238	63°	66°																					
46	Tmp	122	1.963	12:34:02.9	12:37:50.9	0	3m48s	+228	63°	67°																					
47	Tmp	128	2.652	12:36:35.2	12:39:34.1	0	2m59s	+179	58°	67°																					
48	Tmp	129	2.965	12:37:09.5	12:40:03.3	0	2m54s	+174	58°	67°																					
49	Tmp	132	3.477	12:38:12.5	12:41:11.7	0	2m59s	+179	60°	67°																					
50	Tmp	134	3.736	12:38:43.8	12:42:02.2	0	3m18s	+198	60°	67°																					
51	Tmp	136	3.965	12:39:17.3	12:42:37.3	0	3m20s	+200	59°	66°																					
52	Tmp	137	4.163	12:39:44.9	12:43:21.7	0	3m37s	+217	60°	66°																					





SALVADOR - BA - Mitsubishi MotorSports 2023

Performance Individual

PC	Tp	Trc	DistPC	Ideal	Passagem	Pen	Erro	Pontos	NoPC	AtePC	PC	Tp	Trc	DistPC	Ideal	Passagem	Pen	Erro	Pontos	NoPC	AtePC										
N u m	64	64 / Charles Pontes Parente / Cintia Pereira Rocha Parente																													
					Cat / NL / Largada LIGHT / 64 / 09:34:00																										
		Salvador-BA									PAJERO HPE 3.2 D 5P 4X4 AT S																				
1	Tmp	2	0.217	10:14:28.9	10:14:31.6	0	3s	+3	19°	15°	53	Tmp	142	4.786	12:42:23.4	12:42:26.3	0	3s	+3	16°	15°										
2	Tmp	5	0.963	10:16:02.2	10:16:04.4	0	2s	+2	21°	21°	54	Tmp	142	5.053	12:42:55.4	12:42:57.2	0	2s	+2	17°	15°										
3	Tmp	7	1.734	10:17:31.6	10:17:30.6	0	1s	-1	14°	17°	55	Tmp	143	5.309	12:43:28.0	12:43:26.7	0	1s	-1	11°	15°										
4	Tmp	12	2.764	10:20:10.8	10:20:16.6	0	6s	+6	29°	19°	56	Tmp	143	5.545	12:43:59.5	12:44:03.8	0	4s	+4	23°	15°										
5	Tmp	14	3.244	10:21:20.3	10:21:19.5	0	1s	-1	12°	14°	57	Tmp	146	0.116	12:45:33.9	12:44:50.8	0	43s	-43	45°	16°										
6	Tmp	16	3.966	10:23:05.0	10:23:04.5	0	1s	-1	8°	12°	58	Tmp	147	0.619	12:46:35.6	12:46:36.4	0	1s	+1	14°	16°										
7	Tmp	18	4.281	10:23:53.5	10:23:51.7	0	2s	-2	17°	13°	59	Tmp	150	0.854	12:47:02.6	12:47:05.6	0	3s	+3	26°	16°										
8	Tmp	21	0.235	10:27:43.1	10:28:45.0	0	1m02s	[+62]	54°	17°	60	Tmp	155	1.579	12:48:30.2	12:48:34.9	0	5s	+5	32°	16°										
9	Tmp	21	0.582	10:28:17.8	10:29:28.1	0	1m10s	[+70]	56°	32°	61	Tmp	157	1.766	12:48:51.8	12:48:54.4	0	3s	+3	26°	15°										
10	Tmp	25	1.107	10:29:12.7	10:30:12.0	0	59s	[+59]	54°	36°	62	Tmp	159	2.216	12:49:54.8	12:49:53.9	0	1s	-1	14°	15°										
11	Tmp	28	1.842	10:30:43.1	10:31:31.5	0	48s	[+48]	50°	36°	63	Tmp	161	2.906	12:51:17.5	12:51:18.9	0	1s	+1	18°	15°										
12	Tmp	30	2.073	10:31:14.6	10:31:57.0	0	42s	[+42]	49°	37°	64	Tmp	163	3.209	12:51:54.6	12:51:54.8	0	0s	0	5°	15°										
13	Tmp	34	2.567	10:32:24.4	10:32:52.5	0	28s	[+28]	46°	40°	65	Tmp	165	3.658	12:52:45.0	12:52:48.0	0	3s	+3	22°	15°										
14	Tmp	38	0.156	10:44:23.0	10:44:45.4	0	22s	[+22]	47°	42°	66	Tmp	165	4.098	12:53:25.7	12:53:25.4	0	0s	0	9°	15°										
15	Tmp	38	0.786	10:45:38.6	10:45:41.4	0	3s	+3	24°	42°	67	Tmp	169	4.753	12:54:43.2	12:54:45.7	0	3s	+3	31°	15°										
16	Tmp	41	1.717	10:47:39.1	10:47:42.8	0	4s	+4	30°	42°	68	Tmp	170	4.982	12:55:04.4	12:55:05.8	0	1s	+1	11°	15°										
17	Tmp	43	2.587	10:49:25.2	10:49:28.0	0	3s	+3	26°	39°	69	Tmp	175	6.038	12:57:01.2	12:57:01.8	0	1s	+1	16°	15°										
18	Tmp	45	0.304	11:00:32.8	11:00:52.4	0	20s	[+20]	51°	41°	70	Tmp	175	6.412	12:57:42.0	12:57:42.3	0	0s	0	5°	15°										
19	Tmp	50	1.496	11:05:45.2	11:05:45.6	0	0s	0	3°	40°	71	Tmp	182	0.487	13:01:19.5	13:01:20.7	0	1s	+1	5°	15°										
20	Tmp	52	1.919	11:07:15.3	11:07:15.4	0	0s	0	5°	39°	72	Tmp	185	0.853	13:02:17.9	13:02:21.8	0	4s	+4	23°	15°										
21	Tmp	53	2.144	11:07:47.0	11:07:54.4	0	7s	+7	33°	37°	73	Tmp	187	1.242	13:03:13.6	13:03:19.5	0	6s	+6	31°	15°										
22	Tmp	57	0.541	11:14:20.1	11:14:31.0	0	11s	+11	40°	36°	74	Tmp	189	1.515	13:03:55.8	13:03:58.8	0	3s	+3	29°	15°										
23	Tmp	59	1.174	11:15:39.3	11:15:43.6	0	4s	+4	32°	36°	75	Tmp	190	1.841	13:04:41.2	13:04:44.6	0	3s	+3	28°	15°										
24	Tmp	65	2.453	11:18:53.2	11:18:52.5	0	1s	-1	9°	36°	76	Tmp	192	2.080	13:05:19.1	13:05:23.0	0	4s	+4	29°	15°										
25	Tmp	66	2.685	11:19:31.0	11:19:34.0	0	3s	+3	33°	36°	77	Tmp	196	2.663	13:06:55.8	13:07:00.7	0	5s	+5	22°	15°										
26	Tmp	69	3.056	11:20:37.6	11:20:40.4	0	3s	+3	25°	35°	78	Tmp	199	3.567	13:08:38.9	13:08:43.0	0	4s	+4	18°	15°										
27	Tmp	71	3.495	11:22:06.8	11:22:10.0	0	3s	+3	24°	35°	79	Tmp	200	4.453	13:10:00.1	13:10:05.2	0	5s	+5	33°	15°										
28	Tmp	73	3.987	11:23:23.3	11:23:29.1	0	6s	+6	30°	34°	80	Tmp	203	4.998	13:11:01.1	13:11:03.3	0	2s	+2	22°	15°										
29	Tmp	74	4.168	11:23:45.1	11:23:45.9	0	1s	+1	14°	33°	<table border="1" style="margin: auto;"> <tr> <td>Num</td><td>64</td><td>Pen</td><td>0</td><td>PCZ</td><td>8</td><td>Total PP</td><td>244</td><td>Col. Final</td><td>15°</td> </tr> </table>											Num	64	Pen	0	PCZ	8	Total PP	244	Col. Final	15°
Num	64	Pen	0	PCZ	8	Total PP	244	Col. Final	15°																						
30	Tmp	77	4.548	11:24:58.7	11:25:02.9	0	4s	+4	23°	31°																					
31	Tmp	79	4.708	11:25:18.9	11:25:20.9	0	2s	+2	11°	27°																					
32	Tmp	81	4.896	11:25:56.4	11:25:55.0	0	1s	-1	7°	26°																					
33	Tmp	83	5.053	11:26:29.0	11:26:31.2	0	2s	+2	10°	25°																					
34	Tmp	83	5.190	11:26:49.5	11:26:48.4	0	1s	-1	7°	25°																					
35	Tmp	84	5.702	11:28:15.1	11:28:15.4	0	0s	0	3°	23°																					
36	Tmp	85	5.858	11:28:43.8	11:28:42.2	0	2s	-2	14°	22°																					
37	Tmp	88	6.144	11:29:36.7	11:29:34.9	0	2s	-2	15°	21°																					
38	Tmp	91	6.398	11:30:25.0	11:30:26.3	0	1s	+1	9°	20°																					
39	Tmp	93	7.064	11:31:46.1	11:31:46.1	0	0s	0	7°	20°																					
40	Tmp	96	7.692	11:33:19.5	11:33:19.1	0	0s	0	6°	20°																					
41	Tmp	103	8.434	11:35:19.7	11:35:21.1	0	1s	+1	9°	17°																					
42	Tmp	111	9.126	11:37:54.3	11:37:55.1	0	1s	+1	7°	17°																					
43	Tmp	112	9.264	11:38:13.9	11:38:20.9	0	7s	+7	27°	17°																					
44	Tmp	118	0.839	12:32:52.0	12:32:54.2	0	2s	+2	12°	17°																					
45	Tmp	120	1.694	12:34:29.9	12:34:34.1	0	4s	+4	26°	16°																					
46	Tmp	122	1.963	12:35:02.9	12:35:03.8	0	1s	+1	9°	16°																					
47	Tmp	128	2.652	12:37:35.2	12:37:48.6	0	13s	+13	38°	16°																					
48	Tmp	129	2.965	12:38:09.5	12:38:18.3	0	9s	+9	36°	16°																					
49	Tmp	132	3.477	12:39:12.5	12:39:19.3	0	7s	+7	29°	16°																					
50	Tmp	134	3.736	12:39:43.8	12:39:48.9	0	5s	+5	22°	15°																					
51	Tmp	136	3.965	12:40:17.3	12:40:18.1	0	1s	+1	13°	15°																					
52	Tmp	137	4.163	12:40:44.9	12:40:46.1	0	1s	+1	5°	15°																					





SALVADOR - BA - Mitsubishi MotorSports 2023

Performance Individual

PC	Tp	Trc	DistPC	Ideal	Passagem	Pen	Erro	Pontos	NoPC	AtePC	PC	Tp	Trc	DistPC	Ideal	Passagem	Pen	Erro	Pontos	NoPC	AtePC										
N u m	65	65 / Luis Carlos Furini Salvador / Barbara Santiago Furini																													
					Cat / NL / Largada LIGHT / 65 / 09:35:00																										
		Salvador-BA									PAJERO SPORT HPE-S																				
PC	Tp	Trc	DistPC	Ideal	Passagem	Pen	Erro	Pontos	NoPC	AtePC	PC	Tp	Trc	DistPC	Ideal	Passagem	Pen	Erro	Pontos	NoPC	AtePC										
1	Tmp	2	0.217	10:15:28.9	10:15:36.5	0	8s	+8	40°	33°	53	Tmp	142	4.786	12:43:23.4	12:43:41.1	0	18s	+18	36°	31°										
2	Tmp	5	0.963	10:17:02.2	10:17:05.5	0	3s	+3	29°	30°	54	Tmp	142	5.053	12:43:55.4	12:44:09.8	0	14s	+14	35°	31°										
3	Tmp	7	1.734	10:18:31.6	10:18:29.7	0	2s	-2	23°	25°	55	Tmp	143	5.309	12:44:28.0	12:44:43.3	0	15s	+15	34°	31°										
4	Tmp	12	2.764	10:21:10.8	10:21:07.4	0	3s	-3	26°	23°	56	Tmp	143	5.545	12:44:59.5	12:45:11.6	0	12s	+12	31°	31°										
5	Tmp	14	3.244	10:22:20.3	10:22:24.0	0	4s	+4	20°	21°	57	Tmp	146	0.116	12:46:33.9	12:45:56.0	0	38s	-38	42°	31°										
6	Tmp	16	3.966	10:24:05.0	10:24:02.9	0	2s	-2	19°	21°	58	Tmp	147	0.619	12:47:35.6	12:47:25.9	0	10s	-10	40°	31°										
7	Tmp	18	4.281	10:24:53.5	10:24:56.3	0	3s	+3	22°	21°	59	Tmp	150	0.854	12:48:02.6	12:48:08.6	0	6s	+6	38°	31°										
8	Tmp	21	0.235	10:28:43.1	10:28:52.0	0	9s	+9	35°	22°	60	Tmp	155	1.579	12:49:30.2	12:49:38.0	0	8s	+8	36°	31°										
9	Tmp	21	0.582	10:29:17.8	10:29:31.7	0	14s	+14	40°	21°	61	Tmp	157	1.766	12:49:51.8	12:50:00.0	0	8s	+8	36°	30°										
10	Tmp	25	1.107	10:30:12.7	10:30:15.9	0	3s	+3	28°	22°	62	Tmp	159	2.216	12:50:54.8	12:50:52.9	0	2s	-2	18°	30°										
11	Tmp	28	1.842	10:31:43.1	10:31:42.8	0	0s	0	3°	19°	63	Tmp	161	2.906	12:52:17.5	12:52:23.4	0	6s	+6	37°	30°										
12	Tmp	30	2.073	10:32:14.6	10:32:22.6	0	8s	+8	39°	22°	64	Tmp	163	3.209	12:52:54.6	12:52:54.8	0	0s	0	4°	30°										
13	Tmp	34	2.567	10:33:24.4	10:33:25.5	0	1s	+1	13°	21°	65	Tmp	165	3.658	12:53:45.0	12:53:50.4	0	5s	+5	30°	30°										
14	Tmp	38	0.156	10:45:23.0	10:46:10.8	0	48s	+48	54°	22°	66	Tmp	165	4.098	12:54:25.7	12:54:37.5	0	12s	+12	42°	30°										
15	Tmp	38	0.786	10:46:38.6	10:46:55.0	0	16s	+16	47°	27°	67	Tmp	169	4.753	12:55:43.2	12:55:50.2	0	7s	+7	39°	30°										
16	Tmp	41	1.717	10:48:39.1	10:48:39.5	0	0s	0	11°	27°	68	Tmp	170	4.982	12:56:04.4	12:56:16.6	0	12s	+12	45°	30°										
17	Tmp	43	2.587	10:50:25.2	10:50:26.2	0	1s	+1	12°	25°	69	Tmp	175	6.038	12:58:01.2	12:58:04.2	0	3s	+3	28°	30°										
18	Tmp	45	0.304	11:01:32.8	11:01:37.1	0	4s	+4	34°	25°	70	Tmp	175	6.412	12:58:42.0	12:58:47.7	0	6s	+6	39°	30°										
19	Tmp	50	1.496	11:06:45.2	11:07:18.0	0	33s	+33	52°	25°	71	Tmp	182	0.487	13:02:19.5	13:02:23.1	0	4s	+4	25°	30°										
20	Tmp	52	1.919	11:08:15.3	11:08:43.3	0	28s	+28	49°	26°	72	Tmp	185	0.853	13:03:17.9	13:03:29.3	0	11s	+11	40°	30°										
21	Tmp	53	2.144	11:08:47.0	11:09:15.0	0	28s	+28	49°	28°	73	Tmp	187	1.242	13:04:13.6	13:04:23.0	0	9s	+9	37°	30°										
22	Tmp	57	0.541	11:15:20.1	11:15:21.4	0	1s	+1	17°	27°	74	Tmp	189	1.515	13:04:55.8	13:05:02.9	0	7s	+7	41°	30°										
23	Tmp	59	1.174	11:16:39.3	11:17:43.9	0	1m05s	[+65]	57°	28°	75	Tmp	190	1.841	13:05:41.2	13:05:46.1	0	5s	+5	38°	30°										
24	Tmp	65	2.453	11:19:53.2	11:20:19.6	0	26s	+26	53°	31°	76	Tmp	192	2.080	13:06:19.1	13:06:26.1	0	7s	+7	40°	30°										
25	Tmp	66	2.685	11:20:31.0	11:20:44.3	0	13s	+13	48°	31°	77	Tmp	196	2.663	13:07:55.8	13:08:11.4	0	16s	+16	35°	30°										
26	Tmp	69	3.056	11:21:37.6	11:21:30.2	0	7s	-7	41°	30°	78	Tmp	199	3.567	13:09:38.9	13:09:44.6	0	6s	+6	28°	30°										
27	Tmp	71	3.495	11:23:06.8	11:22:50.5	0	16s	-16	44°	32°	79	Tmp	200	4.453	13:11:00.1	13:11:02.5	0	2s	+2	20°	30°										
28	Tmp	73	3.987	11:24:23.3	11:24:23.0	0	0s	0	3°	31°	80	Tmp	203	4.998	13:12:01.1	13:12:08.0	0	7s	+7	36°	30°										
29	Tmp	74	4.168	11:24:45.1	11:24:55.0	0	10s	+10	34°	31°	<table border="1" style="width: 100%; border-collapse: collapse;"> <tr> <td>Num</td><td>65</td><td>Pen</td><td>0</td><td>PCZ</td><td>4</td><td>Total PP</td><td>872</td><td>Col. Final</td><td>30°</td> </tr> </table>											Num	65	Pen	0	PCZ	4	Total PP	872	Col. Final	30°
Num	65	Pen	0	PCZ	4	Total PP	872	Col. Final	30°																						
30	Tmp	77	4.548	11:25:58.7	11:26:07.7	0	9s	+9	36°	30°																					
31	Tmp	79	4.708	11:26:18.9	11:26:28.3	0	9s	+9	33°	30°																					
32	Tmp	81	4.896	11:26:56.4	11:27:13.7	0	17s	+17	26°	29°																					
33	Tmp	83	5.053	11:27:29.0	11:27:38.4	0	9s	+9	22°	28°																					
34	Tmp	83	5.190	11:27:49.5	11:28:01.7	0	12s	+12	26°	27°																					
35	Tmp	84	5.702	11:29:15.1	11:29:51.0	0	36s	+36	36°	29°																					
36	Tmp	85	5.858	11:29:43.8	11:31:35.2	0	1m51s	[+111]	47°	29°																					
37	Tmp	88	6.144	11:30:36.7	11:32:10.9	0	1m34s	[+94]	48°	28°																					
38	Tmp	91	6.398	11:31:25.0	11:32:43.0	0	1m18s	[+78]	46°	28°																					
39	Tmp	93	7.064	11:32:46.1	11:33:51.7	0	1m06s	[+66]	47°	30°																					
40	Tmp	96	7.692	11:34:19.5	11:35:21.3	0	1m02s	+62	47°	31°																					
41	Tmp	103	8.434	11:36:19.7	11:37:26.1	0	1m06s	[+66]	47°	33°																					
42	Tmp	111	9.126	11:38:54.3	11:40:07.1	0	1m13s	[+73]	51°	34°																					
43	Tmp	112	9.264	11:39:13.9	11:40:28.5	0	1m15s	[+75]	52°	37°																					
44	Tmp	118	0.839	12:33:52.0	12:33:47.4	0	5s	-5	32°	36°																					
45	Tmp	120	1.694	12:35:29.9	12:35:36.9	0	7s	+7	36°	34°																					
46	Tmp	122	1.963	12:36:02.9	12:36:17.3	0	14s	+14	41°	34°																					
47	Tmp	128	2.652	12:38:35.2	12:38:53.8	0	19s	+19	43°	34°																					
48	Tmp	129	2.965	12:39:09.5	12:39:37.7	0	28s	+28	45°	34°																					
49	Tmp	132	3.477	12:40:12.5	12:40:38.6	0	26s	+26	43°	35°																					
50	Tmp	134	3.736	12:40:43.8	12:41:03.0	0	19s	+19	38°	34°																					
51	Tmp	136	3.965	12:41:17.3	12:41:46.2	0	29s	+29	43°	33°																					
52	Tmp	137	4.163	12:41:44.9	12:42:09.1	0	24s	+24	39°	32°																					





SALVADOR - BA - Mitsubishi MotorSports 2023

Performance Individual

PC	Tp	Trc	DistPC	Ideal	Passagem	Pen	Erro	Pontos	NoPC	AtePC
N u m	66	66 / Thiago Carvalho Santos / David Mendonca								
		Cat / NL / Largada		LIGHT / 66 / 09:36:00						
		Salvador-BA				L200 TRITON 3.2 DIESEL A/T				
PC	Tp	Trc	DistPC	Ideal	Passagem	Pen	Erro	Pontos	NoPC	AtePC
1	Tmp	2	0.217	10:16:28.9	10:16:30.0	0	1s	+1	9°	7°
2	Tmp	5	0.963	10:18:02.2	10:18:02.3	0	0s	0	7°	4°
3	Tmp	7	1.734	10:19:31.6	10:19:28.7	0	3s	-3	28°	16°
4	Tmp	12	2.764	10:22:10.8	10:22:10.6	0	0s	0	4°	9°
5	Tmp	14	3.244	10:23:20.3	10:23:22.6	0	2s	+2	15°	9°
6	Tmp	16	3.966	10:25:05.0	10:25:01.7	0	3s	-3	21°	10°
7	Tmp	18	4.281	10:25:53.5	10:25:52.8	0	1s	-1	9°	8°
8	Tmp	21	0.235	10:29:43.1	10:29:45.1	0	2s	+2	14°	8°
9	Tmp	21	0.582	10:30:17.8	10:30:19.4	0	2s	+2	27°	10°
10	Tmp	25	1.107	10:31:12.7	10:31:15.9	0	3s	+3	27°	10°
11	Tmp	28	1.842	10:32:43.1	10:32:42.4	0	1s	-1	11°	10°
12	Tmp	30	2.073	10:33:14.6	10:33:16.8	0	2s	+2	16°	11°
13	Tmp	34	2.567	10:34:24.4	10:34:25.2	0	1s	+1	12°	10°
14	Tmp	38	0.156	10:46:23.0	10:46:34.1	0	11s	+11	37°	10°
15	Tmp	38	0.786	10:47:38.6	10:47:40.9	0	2s	+2	20°	9°
16	Tmp	41	1.717	10:49:39.1	10:49:42.2	0	3s	+3	27°	11°
17	Tmp	43	2.587	10:51:25.2	10:51:35.9	0	11s	+11	41°	12°
18	Tmp	45	0.304	11:02:32.8	11:02:31.6	0	1s	-1	12°	12°
19	Tmp	50	1.496	11:07:45.2	11:07:46.8	0	2s	+2	11°	12°
20	Tmp	52	1.919	11:09:15.3	11:09:14.9	0	0s	0	4°	10°
21	Tmp	53	2.144	11:09:47.0	11:09:45.7	0	1s	-1	9°	9°
22	Tmp	57	0.541	11:16:20.1	11:16:21.0	0	1s	+1	16°	9°
23	Tmp	59	1.174	11:17:39.3	11:17:40.9	0	2s	+2	25°	10°
24	Tmp	65	2.453	11:20:53.2	11:20:53.6	0	0s	0	4°	8°
25	Tmp	66	2.685	11:21:31.0	11:21:33.4	0	2s	+2	23°	8°
26	Tmp	69	3.056	11:22:37.6	11:22:39.5	0	2s	+2	18°	9°
27	Tmp	71	3.495	11:24:06.8	11:24:08.7	0	2s	+2	16°	10°
28	Tmp	73	3.987	11:25:23.3	11:25:29.1	0	6s	+6	29°	9°
29	Tmp	74	4.168	11:25:45.1	11:25:50.8	0	6s	+6	31°	9°
30	Tmp	77	4.548	11:26:58.7	11:27:02.0	0	3s	+3	21°	10°
31	Tmp	79	4.708	11:27:18.9	11:27:22.8	0	4s	+4	20°	10°
32	Tmp	81	4.896	11:27:56.4	11:27:54.0	0	2s	-2	10°	9°
33	Tmp	83	5.053	11:28:29.0	11:28:28.5	0	1s	-1	6°	9°
34	Tmp	83	5.190	11:28:49.5	11:28:50.8	0	1s	+1	6°	8°
35	Tmp	84	5.702	11:30:15.1	11:30:18.4	0	3s	+3	15°	8°
36	Tmp	85	5.858	11:30:43.8	11:30:46.2	0	2s	+2	13°	8°
37	Tmp	88	6.144	11:31:36.7	11:31:35.0	0	2s	-2	14°	8°
38	Tmp	91	6.398	11:32:25.0	11:32:24.4	0	1s	-1	8°	8°
39	Tmp	93	7.064	11:33:46.1	11:33:47.5	0	1s	+1	14°	8°
40	Tmp	96	7.692	11:35:19.5	11:35:16.7	0	3s	-3	23°	8°
41	Tmp	103	8.434	11:37:19.7	11:37:14.8	0	5s	-5	25°	8°
42	Tmp	111	9.126	11:39:54.3	11:39:50.2	0	4s	-4	16°	7°
43	Tmp	112	9.264	11:40:13.9	11:40:12.8	0	1s	-1	6°	7°
44	Tmp	118	0.839	12:34:52.0	12:36:02.2	0	1m10s	+70	54°	7°
45	Tmp	120	1.694	12:36:29.9	12:39:20.3	0	2m50s	[+170]	59°	8°
46	Tmp	122	1.963	12:37:02.9	12:39:41.0	0	2m38s	[+158]	58°	10°
47	Tmp	128	2.652	12:39:35.2	12:42:21.9	0	2m47s	[+167]	57°	12°
48	Tmp	129	2.965	12:40:09.5	12:42:47.1	0	2m38s	[+158]	57°	13°
49	Tmp	132	3.477	12:41:12.5	12:43:34.9	0	2m22s	[+142]	58°	15°
50	Tmp	134	3.736	12:41:43.8	12:43:57.1	0	2m13s	[+133]	56°	22°
51	Tmp	136	3.965	12:42:17.3	12:44:18.8	0	2m02s	[+122]	56°	22°
52	Tmp	137	4.163	12:42:44.9	12:44:39.1	0	1m54s	[+114]	56°	24°

PC	Tp	Trc	DistPC	Ideal	Passagem	Pen	Erro	Pontos	NoPC	AtePC
53	Tmp	142	4.786	12:44:23.4	12:46:06.2	0	1m43s	+103	55°	28°
54	Tmp	142	5.053	12:44:55.4	12:46:30.2	0	1m35s	+95	54°	29°
55	Tmp	143	5.309	12:45:28.0	12:46:55.8	0	1m28s	+88	54°	29°
56	Tmp	143	5.545	12:45:59.5	12:47:14.3	0	1m15s	+75	52°	29°
57	Tmp	146	0.116	12:47:33.9	12:47:56.6	0	23s	+23	41°	29°
58	Tmp	147	0.619	12:48:35.6	12:48:36.0	0	0s	0	5°	29°
59	Tmp	150	0.854	12:49:02.6	12:48:55.4	0	7s	-7	39°	29°
60	Tmp	155	1.579	12:50:30.2	12:50:25.3	0	5s	-5	31°	29°
61	Tmp	157	1.766	12:50:51.8	12:50:45.0	0	7s	-7	35°	29°
62	Tmp	159	2.216	12:51:54.8	12:51:34.4	0	20s	-20	46°	29°
63	Tmp	161	2.906	12:53:17.5	12:53:06.5	0	11s	-11	42°	29°
64	Tmp	163	3.209	12:53:54.6	12:53:40.7	0	14s	-14	44°	29°
65	Tmp	165	3.658	12:54:45.0	12:54:51.1	0	6s	+6	36°	29°
66	Tmp	165	4.098	12:55:25.7	12:55:19.5	0	6s	-6	35°	29°
67	Tmp	169	4.753	12:56:43.2	12:56:36.1	0	7s	-7	38°	29°
68	Tmp	170	4.982	12:57:04.4	12:57:00.1	0	4s	-4	28°	29°
69	Tmp	175	6.038	12:59:01.2	12:58:55.4	0	6s	-6	36°	29°
70	Tmp	175	6.412	12:59:42.0	12:59:36.3	0	6s	-6	38°	29°
71	Tmp	182	0.487	13:03:19.5	13:03:22.5	0	3s	+3	16°	29°
72	Tmp	185	0.853	13:04:17.9	13:04:23.2	0	5s	+5	30°	29°
73	Tmp	187	1.242	13:05:13.6	13:05:17.8	0	4s	+4	21°	29°
74	Tmp	189	1.515	13:05:55.8	13:05:59.0	0	3s	+3	28°	29°
75	Tmp	190	1.841	13:06:41.2	13:06:45.5	0	4s	+4	35°	29°
76	Tmp	192	2.080	13:07:19.1	13:07:23.9	0	5s	+5	33°	29°
77	Tmp	196	2.663	13:08:55.8	13:08:58.8	0	3s	+3	17°	29°
78	Tmp	199	3.567	13:10:38.9	13:10:43.1	0	4s	+4	17°	29°
79	Tmp	200	4.453	13:12:00.1	13:12:03.1	0	3s	+3	26°	29°
80	Tmp	203	4.998	13:13:01.1	13:13:03.4	0	2s	+2	21°	29°

Num **66** Pen **0** PCZ **5** Total PP **695** Col. Final **29°**





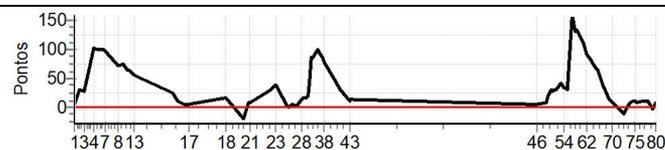
SALVADOR - BA - Mitsubishi MotorSports 2023

Performance Individual

PC	Tp	Trc	DistPC	Ideal	Passagem	Pen	Erro	Pontos	NoPC	AtePC
N u m	67	67 / Lourival de Souza Junior / Jorlene Ribeiro dos Santos								
		Cat / NL / Largada		LIGHT / 67 / 09:37:00						
		Salvador-BA			PAJERO SPORT HPE 2.4 DI-D 4X4 A					
PC	Tp	Trc	DistPC	Ideal	Passagem	Pen	Erro	Pontos	NoPC	AtePC
1	Tmp	2	0.217	10:17:28.9	10:17:35.2	0	6s	+6	34°	28°
2	Tmp	5	0.963	10:19:02.2	10:19:31.5	0	29s	+29	57°	42°
3	Tmp	7	1.734	10:20:31.6	10:21:00.0	0	28s	+28	53°	51°
4	Tmp	12	2.764	10:23:10.8	10:24:52.0	0	1m41s	[+101]	58°	54°
5	Tmp	14	3.244	10:24:20.3	10:25:58.5	0	1m38s	[+98]	56°	55°
6	Tmp	16	3.966	10:26:05.0	10:27:43.4	0	1m38s	+98	57°	56°
7	Tmp	18	4.281	10:26:53.5	10:28:28.9	0	1m35s	+95	53°	56°
8	Tmp	21	0.235	10:30:43.1	10:31:53.9	0	1m11s	+71	56°	56°
9	Tmp	21	0.582	10:31:17.8	10:32:29.8	0	1m12s	+72	57°	55°
10	Tmp	25	1.107	10:32:12.7	10:33:27.9	0	1m15s	+75	57°	55°
11	Tmp	28	1.842	10:33:43.1	10:34:47.1	0	1m04s	+64	54°	54°
12	Tmp	30	2.073	10:34:14.6	10:35:18.6	0	1m04s	+64	52°	55°
13	Tmp	34	2.567	10:35:24.4	10:36:20.8	0	56s	+56	52°	55°
14	Tmp	38	0.156	10:47:23.0	10:47:48.0	0	25s	+25	50°	54°
15	Tmp	38	0.786	10:48:38.6	10:48:48.8	0	10s	+10	39°	52°
16	Tmp	41	1.717	10:50:39.1	10:50:45.3	0	6s	+6	34°	52°
17	Tmp	43	2.587	10:52:25.2	10:52:31.5	0	6s	+6	32°	50°
18	Tmp	45	0.304	11:03:32.8	11:03:50.2	0	17s	+17	48°	50°
19	Tmp	50	1.496	11:08:45.2	11:08:25.1	0	20s	-20	45°	50°
20	Tmp	52	1.919	11:10:15.3	11:10:24.0	0	9s	+9	32°	50°
21	Tmp	53	2.144	11:10:47.0	11:10:54.3	0	7s	+7	32°	50°
22	Tmp	57	0.541	11:17:20.1	11:17:51.3	0	31s	+31	56°	50°
23	Tmp	59	1.174	11:18:39.3	11:19:18.5	0	39s	+39	54°	50°
24	Tmp	65	2.453	11:21:53.2	11:21:56.4	0	3s	+3	24°	50°
25	Tmp	66	2.685	11:22:31.0	11:22:31.4	0	0s	0	4°	48°
26	Tmp	69	3.056	11:23:37.6	11:23:41.3	0	4s	+4	30°	48°
27	Tmp	71	3.495	11:25:06.8	11:25:09.2	0	2s	+2	15°	48°
28	Tmp	73	3.987	11:26:23.3	11:26:35.3	0	12s	+12	38°	48°
29	Tmp	74	4.168	11:26:45.1	11:27:02.0	0	17s	+17	42°	48°
30	Tmp	77	4.548	11:27:58.7	11:28:14.0	0	15s	+15	42°	47°
31	Tmp	79	4.708	11:28:18.9	11:28:38.7	0	20s	+20	44°	46°
32	Tmp	81	4.896	11:28:56.4	11:29:42.8	0	46s	+46	42°	45°
33	Tmp	83	5.053	11:29:29.0	11:30:52.9	0	1m24s	+84	48°	45°
34	Tmp	83	5.190	11:29:49.5	11:31:13.4	0	1m24s	+84	48°	46°
35	Tmp	84	5.702	11:31:15.1	11:32:54.5	0	1m39s	[+99]	48°	47°
36	Tmp	85	5.858	11:31:43.8	11:33:17.8	0	1m34s	+94	46°	45°
37	Tmp	88	6.144	11:32:36.7	11:34:02.0	0	1m25s	+85	47°	45°
38	Tmp	91	6.398	11:33:25.0	11:34:41.4	0	1m16s	+76	45°	46°
39	Tmp	93	7.064	11:34:46.1	11:35:48.0	0	1m02s	+62	45°	45°
40	Tmp	96	7.692	11:36:19.5	11:37:07.7	0	48s	+48	44°	45°
41	Tmp	103	8.434	11:38:19.7	11:38:50.1	0	30s	+30	40°	45°
42	Tmp	111	9.126	11:40:54.3	11:41:05.4	0	11s	+11	27°	45°
43	Tmp	112	9.264	11:41:13.9	11:41:27.8	0	14s	+14	33°	44°
44	Tmp	118	0.839	12:35:52.0	12:35:56.6	0	5s	+5	31°	43°
45	Tmp	120	1.694	12:37:29.9	12:37:35.3	0	5s	+5	30°	43°
46	Tmp	122	1.963	12:38:02.9	12:38:07.9	0	5s	+5	31°	43°
47	Tmp	128	2.652	12:40:35.2	12:40:43.5	0	8s	+8	29°	43°
48	Tmp	129	2.965	12:41:09.5	12:41:28.3	0	19s	+19	41°	43°
49	Tmp	132	3.477	12:42:12.5	12:42:42.5	0	30s	+30	45°	41°
50	Tmp	134	3.736	12:42:43.8	12:43:10.0	0	26s	+26	42°	41°
51	Tmp	136	3.965	12:43:17.3	12:43:46.5	0	29s	+29	42°	42°
52	Tmp	137	4.163	12:43:44.9	12:44:15.2	0	30s	+30	43°	42°

PC	Tp	Trc	DistPC	Ideal	Passagem	Pen	Erro	Pontos	NoPC	AtePC
53	Tmp	142	4.786	12:45:23.4	12:46:04.3	0	41s	+41	45°	42°
54	Tmp	142	5.053	12:45:55.4	12:46:28.2	0	33s	+33	42°	41°
55	Tmp	143	5.309	12:46:28.0	12:47:00.4	0	32s	+32	40°	40°
56	Tmp	143	5.545	12:46:59.5	12:47:30.1	0	31s	+31	39°	40°
57	Tmp	146	0.116	12:48:33.9	12:51:11.2	0	2m37s	[+157]	57°	40°
58	Tmp	147	0.619	12:49:35.6	12:51:44.3	0	2m09s	[+129]	57°	40°
59	Tmp	150	0.854	12:50:02.6	12:52:14.6	0	2m12s	[+132]	57°	41°
60	Tmp	155	1.579	12:51:30.2	12:53:24.8	0	1m55s	[+115]	56°	41°
61	Tmp	157	1.766	12:51:51.8	12:53:42.1	0	1m50s	[+110]	56°	42°
62	Tmp	159	2.216	12:52:54.8	12:54:26.7	0	1m32s	+92	56°	42°
63	Tmp	161	2.906	12:54:17.5	12:55:36.0	0	1m19s	+79	55°	42°
64	Tmp	163	3.209	12:54:54.6	12:56:07.7	0	1m13s	+73	55°	42°
65	Tmp	165	3.658	12:55:45.0	12:56:52.0	0	1m07s	+67	52°	42°
66	Tmp	165	4.098	12:56:25.7	12:57:27.8	0	1m02s	+62	52°	43°
67	Tmp	169	4.753	12:57:43.2	12:58:20.6	0	37s	+37	50°	43°
68	Tmp	170	4.982	12:58:04.4	12:58:41.2	0	37s	+37	50°	42°
69	Tmp	175	6.038	13:00:01.2	13:00:13.3	0	12s	+12	42°	41°
70	Tmp	175	6.412	13:00:42.0	13:00:51.0	0	9s	+9	42°	41°
71	Tmp	182	0.487	13:04:19.5	13:04:07.9	0	12s	-12	39°	42°
72	Tmp	185	0.853	13:05:17.9	13:05:17.6	0	0s	0	2°	41°
73	Tmp	187	1.242	13:06:13.6	13:06:21.7	0	8s	+8	36°	41°
74	Tmp	189	1.515	13:06:55.8	13:07:07.1	0	11s	+11	46°	41°
75	Tmp	190	1.841	13:07:41.2	13:07:51.6	0	10s	+10	45°	41°
76	Tmp	192	2.080	13:08:19.1	13:08:28.3	0	9s	+9	43°	41°
77	Tmp	196	2.663	13:09:55.8	13:10:06.3	0	11s	+11	32°	41°
78	Tmp	199	3.567	13:11:38.9	13:11:49.7	0	11s	+11	35°	41°
79	Tmp	200	4.453	13:13:00.1	13:12:57.4	0	3s	-3	25°	41°
80	Tmp	203	4.998	13:14:01.1	13:14:08.3	0	7s	+7	35°	41°

Num 67 Pen 0 PCZ 2 Total PP 2379 Col. Final 41°





SALVADOR - BA - Mitsubishi MotorSports 2023

Performance Individual

PC	Tp	Trc	DistPC	Ideal	Passagem	Pen	Erro	Pontos	NoPC	AtePC
N u m	68	68 / Carlos Augusto Souza Silva / Carlos Augusto Souza Filho								
		Cat / NL / Largada LIGHT / 68 / 09:38:00								
		Salvador-BA L200 Sport HPES								
PC	Tp	Trc	DistPC	Ideal	Passagem	Pen	Erro	Pontos	NoPC	AtePC
1	Tmp	2	0.217	10:18:28.9	10:18:33.0	0	4s	+4	26°	20°
2	Tmp	5	0.963	10:20:02.2	10:20:01.9	0	0s	0	6°	7°
3	Tmp	7	1.734	10:21:31.6	10:21:30.5	0	1s	-1	13°	11°
4	Tmp	12	2.764	10:24:10.8	10:24:13.0	0	2s	+2	18°	11°
5	Tmp	14	3.244	10:25:20.3	10:25:23.2	0	3s	+3	18°	13°
6	Tmp	16	3.966	10:27:05.0	10:27:09.5	0	5s	+5	26°	15°
7	Tmp	18	4.281	10:27:53.5	10:27:57.6	0	4s	+4	23°	18°
8	Tmp	21	0.235	10:31:43.1	10:31:43.3	0	0s	0	2°	12°
9	Tmp	21	0.582	10:32:17.8	10:32:19.1	0	1s	+1	19°	12°
10	Tmp	25	1.107	10:33:12.7	10:33:13.0	0	0s	0	4°	11°
11	Tmp	28	1.842	10:34:43.1	10:34:40.2	0	3s	-3	32°	13°
12	Tmp	30	2.073	10:35:14.6	10:35:14.9	0	0s	0	6°	10°
13	Tmp	34	2.567	10:36:24.4	10:36:18.1	0	6s	-6	35°	15°
14	Tmp	38	0.156	10:48:23.0	10:48:24.4	0	1s	+1	12°	13°
15	Tmp	38	0.786	10:49:38.6	10:49:38.3	0	0s	0	2°	11°
16	Tmp	41	1.717	10:51:39.1	10:51:41.3	0	2s	+2	21°	10°
17	Tmp	43	2.587	10:53:25.2	10:53:26.5	0	1s	+1	11°	10°
18	Tmp	45	0.304	11:04:32.8	11:04:31.5	0	1s	-1	11°	10°
19	Tmp	50	1.496	11:09:45.2	11:09:41.6	0	4s	-4	22°	11°
20	Tmp	52	1.919	11:11:15.3	11:11:06.2	0	9s	-9	31°	13°
21	Tmp	53	2.144	11:11:47.0	11:11:43.9	0	3s	-3	23°	14°
22	Tmp	57	0.541	11:18:20.1	11:18:19.8	0	0s	0	7°	14°
23	Tmp	59	1.174	11:19:39.3	11:19:35.8	0	4s	-4	31°	14°
24	Tmp	65	2.453	11:22:53.2	11:22:47.4	0	6s	-6	39°	14°
25	Tmp	66	2.685	11:23:31.0	11:23:27.4	0	4s	-4	37°	14°
26	Tmp	69	3.056	11:24:37.6	11:25:47.0	0	1m09s	+69	57°	16°
27	Tmp	71	3.495	11:26:06.8	11:27:16.1	0	1m09s	+69	55°	15°
28	Tmp	73	3.987	11:27:23.3	11:28:12.6	0	49s	+49	52°	15°
29	Tmp	74	4.168	11:27:45.1	11:28:58.5	0	1m13s	+73	56°	22°
30	Tmp	77	4.548	11:28:58.7	11:29:53.2	0	55s	+55	52°	25°
31	Tmp	79	4.708	11:29:18.9	11:30:29.1	0	1m10s	+70	56°	26°
32	Tmp	81	4.896	11:29:56.4	11:31:05.1	0	1m09s	+69	47°	31°
33	Tmp	83	5.053	11:30:29.0	11:31:22.0	0	53s	+53	42°	32°
34	Tmp	83	5.190	11:30:49.5	11:31:43.7	0	54s	+54	42°	34°
35	Tmp	84	5.702	11:32:15.1	11:33:22.2	0	1m07s	+67	41°	34°
36	Tmp	85	5.858	11:32:43.8	11:33:44.8	0	1m01s	+61	39°	35°
37	Tmp	88	6.144	11:33:36.7	11:34:42.2	0	1m06s	+66	41°	37°
38	Tmp	91	6.398	11:34:25.0	11:35:09.6	0	45s	+45	39°	37°
39	Tmp	93	7.064	11:35:46.1	11:36:35.3	0	49s	+49	42°	37°
40	Tmp	96	7.692	11:37:19.5	11:38:05.8	0	46s	+46	43°	38°
41	Tmp	103	8.434	11:39:19.7	11:40:33.7	0	1m14s	+74	50°	39°
42	Tmp	111	9.126	11:41:54.3	11:43:09.1	0	1m15s	+75	52°	39°
43	Tmp	112	9.264	11:42:13.9	11:43:23.9	0	1m10s	+70	51°	39°
44	Tmp	118	0.839	12:36:52.0	13:19:39.6	0	42m48s	[+600]	69°	39°
45	Tmp	120	1.694	12:38:29.9	13:21:02.7	0	42m33s	[+600]	69°	39°
46	Tmp	122	1.963	12:39:02.9	13:21:38.1	0	42m35s	[+600]	69°	41°
47	Tmp	128	2.652	12:41:35.2	13:23:57.6	0	42m22s	[+600]	68°	41°
48	Tmp	129	2.965	12:42:09.5	13:24:42.1	0	42m33s	[+600]	68°	41°
49	Tmp	132	3.477	12:43:12.5	13:25:57.2	0	42m45s	[+600]	69°	45°
50	Tmp	134	3.736	12:43:43.8	13:26:38.4	0	42m55s	[+600]	69°	47°
51	Tmp	136	3.965	12:44:17.3	13:27:08.4	0	42m51s	[+600]	69°	48°
52	Tmp	137	4.163	12:44:44.9	13:27:42.3	0	42m57s	+600	69°	48°

PC	Tp	Trc	DistPC	Ideal	Passagem	Pen	Erro	Pontos	NoPC	AtePC
53	Tmp	142	4.786	12:46:23.4	13:29:34.8	0	43m11s	+600	69°	49°
54	Tmp	142	5.053	12:46:55.4	13:30:11.2	0	43m16s	+600	69°	51°
55	Tmp	143	5.309	12:47:28.0	13:30:47.5	0	43m20s	+600	69°	54°
56	Tmp	143	5.545	12:47:59.5	13:31:16.7	0	43m17s	+600	69°	54°
57	Tmp	146	0.116	12:49:33.9	13:32:24.1	0	42m50s	+600	68°	54°
58	Tmp	147	0.619	12:50:35.6	13:33:23.1	0	42m48s	+600	68°	58°
59	Tmp	150	0.854	12:51:02.6	13:33:48.6	0	42m46s	+600	68°	59°
60	Tmp	155	1.579	12:52:30.2	13:35:02.0	0	42m32s	+600	68°	60°
61	Tmp	157	1.766	12:52:51.8	13:35:22.4	0	42m31s	+600	68°	61°
62	Tmp	159	2.216	12:53:54.8	13:36:09.8	0	42m15s	+600	68°	62°
63	Tmp	161	2.906	12:55:17.5	13:37:19.7	0	42m02s	+600	68°	62°
64	Tmp	163	3.209	12:55:54.6	13:37:45.5	0	41m51s	+600	68°	62°
65	Tmp	165	3.658	12:56:45.0	13:38:29.1	0	41m44s	+600	68°	63°
66	Tmp	165	4.098	12:57:25.7	13:39:05.4	0	41m40s	+600	68°	63°
67	Tmp	169	4.753	12:58:43.2	13:40:08.0	0	41m25s	+600	68°	63°
68	Tmp	170	4.982	12:59:04.4	13:40:30.6	0	41m26s	+600	68°	63°
69	Tmp	175	6.038	13:01:01.2	13:43:08.2	0	42m07s	+600	68°	63°
70	Tmp	175	6.412	13:01:42.0	13:43:32.8	0	41m51s	+600	68°	64°
71	Tmp	182	0.487	13:05:19.5	13:47:25.0	0	42m06s	+600	68°	64°
72	Tmp	185	0.853	13:06:17.9	13:48:33.2	0	42m15s	+600	68°	64°
73	Tmp	187	1.242	13:07:13.6	13:49:24.4	0	42m11s	+600	68°	64°
74	Tmp	189	1.515	13:07:55.8	13:50:02.5	0	42m07s	+600	68°	65°
75	Tmp	190	1.841	13:08:41.2	13:50:43.5	0	42m02s	+600	68°	65°
76	Tmp	192	2.080	13:09:19.1	13:51:24.6	0	42m06s	+600	68°	65°
77	Tmp	196	2.663	13:10:55.8	13:53:04.0	0	42m08s	+600	68°	65°
78	Tmp	199	3.567	13:12:38.9	13:54:51.9	0	42m13s	+600	68°	65°
79	Tmp	200	4.453	13:14:00.1	13:56:23.3	0	42m23s	+600	68°	65°
80	Tmp	203	4.998	13:15:01.1	13:57:37.7	0	42m37s	+600	68°	65°

Num 68 Pen 0 PCZ 6 Total PP 18578 Col. Final 65°

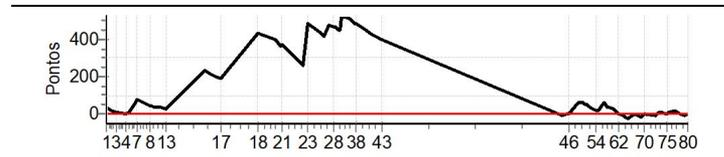




SALVADOR - BA - Mitsubishi MotorSports 2023

Performance Individual

PC	Tp	Trc	DistPC	Ideal	Passagem	Pen	Erro	Pontos	NoPC	AtePC	PC	Tp	Trc	DistPC	Ideal	Passagem	Pen	Erro	Pontos	NoPC	AtePC
N	u	69	69 / Kleber Soares Santos / Ingrid Magalhaes Soares																		
			Cat / NL / Largada		LIGHT / 69 / 09:39:00																
			m										58°								
Salvador-BA										TRITON SPORT HPE AT 2.4 DIESEL											
PC	Tp	Trc	DistPC	Ideal	Passagem	Pen	Erro	Pontos	NoPC	AtePC	PC	Tp	Trc	DistPC	Ideal	Passagem	Pen	Erro	Pontos	NoPC	AtePC
1	Tmp	2	0.217	10:19:28.9	10:20:02.1	0	33s	+33	61°	52°	53	Tmp	142	4.786	12:47:23.4	12:47:47.8	0	24s	+24	38°	64°
2	Tmp	5	0.963	10:21:02.2	10:21:21.5	0	19s	+19	50°	55°	54	Tmp	142	5.053	12:47:55.4	12:48:12.8	0	17s	+17	38°	64°
3	Tmp	7	1.734	10:22:31.6	10:22:37.6	0	6s	+6	35°	49°	55	Tmp	143	5.309	12:48:28.0	12:48:45.9	0	18s	+18	37°	64°
4	Tmp	12	2.764	10:25:10.8	10:25:14.2	0	3s	+3	25°	40°	56	Tmp	143	5.545	12:48:59.5	12:49:24.6	0	25s	+25	38°	63°
5	Tmp	14	3.244	10:26:20.3	10:26:29.7	0	9s	+9	30°	36°	57	Tmp	146	0.116	12:50:33.9	12:51:36.0	0	1m02s	+62	52°	63°
6	Tmp	16	3.966	10:28:05.0	10:29:05.2	0	1m00s	+60	47°	37°	58	Tmp	147	0.619	12:51:35.6	12:52:11.8	0	36s	+36	49°	63°
7	Tmp	18	4.281	10:28:53.5	10:30:11.2	0	1m18s	+78	50°	40°	59	Tmp	150	0.854	12:52:02.6	12:52:38.7	0	36s	+36	49°	63°
8	Tmp	21	0.235	10:32:43.1	10:33:31.3	0	48s	+48	49°	44°	60	Tmp	155	1.579	12:53:30.2	12:53:54.5	0	24s	+24	47°	63°
9	Tmp	21	0.582	10:33:17.8	10:34:04.7	0	47s	+47	51°	45°	61	Tmp	157	1.766	12:53:51.8	12:54:12.1	0	20s	+20	46°	63°
10	Tmp	25	1.107	10:34:12.7	10:34:51.6	0	39s	+39	46°	44°	62	Tmp	159	2.216	12:54:54.8	12:54:53.6	0	1s	-1	13°	63°
11	Tmp	28	1.842	10:35:43.1	10:36:15.8	0	33s	+33	47°	47°	63	Tmp	161	2.906	12:56:17.5	12:56:10.3	0	7s	-7	40°	63°
12	Tmp	30	2.073	10:36:14.6	10:36:45.4	0	31s	+31	46°	47°	64	Tmp	163	3.209	12:56:54.6	12:56:38.7	0	16s	-16	45°	63°
13	Tmp	34	2.567	10:37:24.4	10:37:51.7	0	27s	+27	45°	47°	65	Tmp	165	3.658	12:57:45.0	12:57:19.7	0	25s	-25	45°	62°
14	Tmp	38	0.156	10:49:23.0	10:53:16.4	0	3m53s	+233	66°	47°	66	Tmp	165	4.098	12:58:25.7	12:58:10.7	0	15s	-15	45°	62°
15	Tmp	38	0.786	10:50:38.6	10:54:16.9	0	3m38s	+218	66°	50°	67	Tmp	169	4.753	12:59:43.2	12:59:40.7	0	3s	-3	30°	62°
16	Tmp	41	1.717	10:52:39.1	10:55:57.8	0	3m19s	+199	64°	50°	68	Tmp	170	4.982	13:00:04.4	13:00:05.7	0	1s	+1	10°	61°
17	Tmp	43	2.587	10:54:25.2	10:57:31.6	0	3m06s	+186	64°	52°	69	Tmp	175	6.038	13:02:01.2	13:01:43.6	0	18s	-18	49°	61°
18	Tmp	45	0.304	11:05:32.8	11:12:41.7	0	7m09s	+429	69°	56°	70	Tmp	175	6.412	13:02:42.0	13:02:41.2	0	1s	-1	13°	59°
19	Tmp	50	1.496	11:10:45.2	11:17:20.2	0	6m35s	+395	69°	56°	71	Tmp	182	0.487	13:06:19.5	13:06:15.3	0	4s	-4	24°	58°
20	Tmp	52	1.919	11:12:15.3	11:18:18.0	0	6m03s	+363	69°	59°	72	Tmp	185	0.853	13:07:17.9	13:07:26.7	0	9s	+9	37°	58°
21	Tmp	53	2.144	11:12:47.0	11:18:54.3	0	6m07s	+367	69°	59°	73	Tmp	187	1.242	13:08:13.6	13:08:23.3	0	10s	+10	40°	58°
22	Tmp	57	0.541	11:19:20.1	11:23:39.5	0	4m19s	+259	64°	59°	74	Tmp	189	1.515	13:08:55.8	13:09:01.1	0	5s	+5	38°	58°
23	Tmp	59	1.174	11:20:39.3	11:28:42.1	0	8m03s	[+483]	67°	60°	75	Tmp	190	1.841	13:09:41.2	13:09:45.2	0	4s	+4	34°	58°
24	Tmp	65	2.453	11:23:53.2	11:31:11.8	0	7m19s	+439	67°	61°	76	Tmp	192	2.080	13:10:19.1	13:10:31.2	0	12s	+12	45°	58°
25	Tmp	66	2.685	11:24:31.0	11:31:41.3	0	7m10s	+430	67°	63°	77	Tmp	196	2.663	13:11:55.8	13:12:12.1	0	16s	+16	34°	58°
26	Tmp	69	3.056	11:25:37.6	11:32:32.0	0	6m54s	+414	68°	63°	78	Tmp	199	3.567	13:13:38.9	13:13:44.1	0	5s	+5	23°	58°
27	Tmp	71	3.495	11:27:06.8	11:35:03.9	0	7m57s	+477	66°	63°	79	Tmp	200	4.453	13:15:00.1	13:14:55.2	0	5s	-5	32°	58°
28	Tmp	73	3.987	11:28:23.3	11:36:11.4	0	7m48s	+468	66°	63°	80	Tmp	203	4.998	13:16:01.1	13:16:03.2	0	2s	+2	20°	58°
29	Tmp	74	4.168	11:28:45.1	11:36:28.4	0	7m43s	+463	66°	64°	Num 69 Pen 0 PCZ 0 Total PP 9579 Col. Final 58°										
30	Tmp	77	4.548	11:29:58.7	11:37:28.1	0	7m29s	+449	66°	64°											
31	Tmp	79	4.708	11:30:18.9	11:37:47.0	0	7m28s	+448	66°	64°											
32	Tmp	81	4.896	11:30:56.4	11:39:41.4	0	8m45s	[+525]	65°	66°											
33	Tmp	83	5.053	11:31:29.0	11:40:08.3	0	8m39s	[+519]	65°	66°											
34	Tmp	83	5.190	11:31:49.5	11:40:29.5	0	8m40s	[+520]	65°	66°											
35	Tmp	84	5.702	11:33:15.1	11:41:45.3	0	8m30s	[+510]	62°	67°											
36	Tmp	85	5.858	11:33:43.8	11:42:06.7	0	8m23s	[+503]	61°	67°											
37	Tmp	88	6.144	11:34:36.7	11:42:40.0	0	8m03s	[+483]	62°	68°											
38	Tmp	91	6.398	11:35:25.0	11:43:24.2	0	7m59s	[+479]	62°	68°											
39	Tmp	93	7.064	11:36:46.1	11:44:31.9	0	7m46s	+466	62°	67°											
40	Tmp	96	7.692	11:38:19.5	11:45:45.5	0	7m26s	+446	62°	67°											
41	Tmp	103	8.434	11:40:19.7	11:47:26.1	0	7m06s	+426	61°	67°											
42	Tmp	111	9.126	11:42:54.3	11:49:34.4	0	6m40s	+400	61°	67°											
43	Tmp	112	9.264	11:43:13.9	11:49:52.9	0	6m39s	+399	61°	67°											
44	Tmp	118	0.839	12:37:52.0	12:37:39.6	0	12s	-12	42°	67°											
45	Tmp	120	1.694	12:39:29.9	12:39:28.9	0	1s	-1	9°	67°											
46	Tmp	122	1.963	12:40:02.9	12:40:00.5	0	2s	-2	15°	66°											
47	Tmp	128	2.652	12:42:35.2	12:43:38.4	0	1m03s	+63	49°	66°											
48	Tmp	129	2.965	12:43:09.5	12:44:10.9	0	1m01s	+61	48°	66°											
49	Tmp	132	3.477	12:44:12.5	12:45:12.5	0	1m00s	+60	50°	66°											
50	Tmp	134	3.736	12:44:43.8	12:45:39.7	0	56s	+56	47°	65°											
51	Tmp	136	3.965	12:45:17.3	12:46:08.5	0	51s	+51	46°	64°											
52	Tmp	137	4.163	12:45:44.9	12:46:29.6	0	45s	+45	46°	64°											





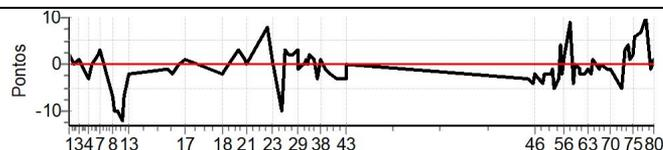
SALVADOR - BA - Mitsubishi MotorSports 2023

Performance Individual

PC	Tp	Trc	DistPC	Ideal	Passagem	Pen	Erro	Pontos	NoPC	AtePC
N u m	70	70 / Octavio Dias Melo / Bruno Souza Marinho da Cunha								
		Cat / NL / Largada		LIGHT / 70 / 09:40:00						
		Salvador-BA				L200 TRITON 3.2 DIESEL M/T				
PC	Tp	Trc	DistPC	Ideal	Passagem	Pen	Erro	Pontos	NoPC	AtePC
1	Tmp	2	0.217	10:20:28.9	10:20:30.8	0	2s	+2	12°	9°
2	Tmp	5	0.963	10:22:02.2	10:22:02.0	0	0s	0	5°	5°
3	Tmp	7	1.734	10:23:31.6	10:23:32.7	0	1s	+1	12°	6°
4	Tmp	12	2.764	10:26:10.8	10:26:07.9	0	3s	-3	24°	13°
5	Tmp	14	3.244	10:27:20.3	10:27:20.6	0	0s	0	5°	8°
6	Tmp	16	3.966	10:29:05.0	10:29:07.2	0	2s	+2	18°	8°
7	Tmp	18	4.281	10:29:53.5	10:29:56.6	0	3s	[+3]	21°	9°
8	Tmp	21	0.235	10:33:43.1	10:33:36.0	0	7s	-7	29°	14°
9	Tmp	21	0.582	10:34:17.8	10:34:08.2	0	10s	-10	38°	19°
10	Tmp	25	1.107	10:35:12.7	10:35:02.8	0	10s	-10	40°	19°
11	Tmp	28	1.842	10:36:43.1	10:36:31.3	0	12s	-12	41°	27°
12	Tmp	30	2.073	10:37:14.6	10:37:07.4	0	7s	-7	36°	28°
13	Tmp	34	2.567	10:38:24.4	10:38:22.7	0	2s	-2	23°	28°
14	Tmp	38	0.156	10:50:23.0	10:50:21.9	0	1s	-1	11°	27°
15	Tmp	38	0.786	10:51:38.6	10:51:36.8	0	2s	-2	19°	25°
16	Tmp	41	1.717	10:53:39.1	10:53:39.4	0	0s	0	10°	24°
17	Tmp	43	2.587	10:55:25.2	10:55:26.3	0	1s	+1	10°	23°
18	Tmp	45	0.304	11:06:32.8	11:06:31.2	0	2s	-2	21°	22°
19	Tmp	50	1.496	11:11:45.2	11:11:48.6	0	3s	+3	18°	19°
20	Tmp	52	1.919	11:13:15.3	11:13:16.7	0	1s	+1	11°	19°
21	Tmp	53	2.144	11:13:47.0	11:13:46.9	0	0s	0	4°	19°
22	Tmp	57	0.541	11:20:20.1	11:20:28.3	0	8s	[+8]	35°	20°
23	Tmp	59	1.174	11:21:39.3	11:21:40.2	0	1s	+1	23°	19°
24	Tmp	65	2.453	11:24:53.2	11:24:43.4	0	10s	-10	42°	20°
25	Tmp	66	2.685	11:25:31.0	11:25:34.4	0	3s	+3	32°	20°
26	Tmp	69	3.056	11:26:37.6	11:26:39.6	0	2s	+2	17°	20°
27	Tmp	71	3.495	11:28:06.8	11:28:09.1	0	2s	+2	14°	20°
28	Tmp	73	3.987	11:29:23.3	11:29:25.8	0	3s	+3	16°	20°
29	Tmp	74	4.168	11:29:45.1	11:29:44.2	0	1s	-1	13°	18°
30	Tmp	77	4.548	11:30:58.7	11:30:58.8	0	0s	0	2°	17°
31	Tmp	79	4.708	11:31:18.9	11:31:19.2	0	0s	0	2°	18°
32	Tmp	81	4.896	11:31:56.4	11:31:57.6	0	1s	+1	6°	17°
33	Tmp	83	5.053	11:32:29.0	11:32:29.3	0	0s	0	2°	16°
34	Tmp	83	5.190	11:32:49.5	11:32:51.1	0	2s	+2	11°	16°
35	Tmp	84	5.702	11:34:15.1	11:34:16.0	0	1s	+1	9°	15°
36	Tmp	85	5.858	11:34:43.8	11:34:42.7	0	1s	-1	8°	15°
37	Tmp	88	6.144	11:35:36.7	11:35:34.0	0	3s	-3	20°	15°
38	Tmp	91	6.398	11:36:25.0	11:36:26.2	0	1s	+1	7°	15°
39	Tmp	93	7.064	11:37:46.1	11:37:45.6	0	1s	-1	13°	15°
40	Tmp	96	7.692	11:39:19.5	11:39:17.4	0	2s	-2	20°	15°
41	Tmp	103	8.434	11:41:19.7	11:41:16.6	0	3s	-3	22°	14°
42	Tmp	111	9.126	11:43:54.3	11:43:51.8	0	3s	-3	14°	15°
43	Tmp	112	9.264	11:44:13.9	11:44:13.9	0	0s	0	1°	14°
44	Tmp	118	0.839	12:38:52.0	12:38:48.7	0	3s	-3	20°	13°
45	Tmp	120	1.694	12:40:29.9	12:40:26.4	0	4s	-4	25°	14°
46	Tmp	122	1.963	12:41:02.9	12:41:01.0	0	2s	-2	14°	14°
47	Tmp	128	2.652	12:43:35.2	12:43:31.7	0	4s	-4	18°	14°
48	Tmp	129	2.965	12:44:09.5	12:44:07.1	0	2s	-2	16°	14°
49	Tmp	132	3.477	12:45:12.5	12:45:10.7	0	2s	-2	13°	13°
50	Tmp	134	3.736	12:45:43.8	12:45:41.7	0	2s	-2	15°	13°
51	Tmp	136	3.965	12:46:17.3	12:46:16.0	0	1s	-1	12°	13°
52	Tmp	137	4.163	12:46:44.9	12:46:40.4	0	5s	-5	21°	13°

PC	Tp	Trc	DistPC	Ideal	Passagem	Pen	Erro	Pontos	NoPC	AtePC
53	Tmp	142	4.786	12:48:23.4	12:48:20.1	0	3s	-3	15°	13°
54	Tmp	142	5.053	12:48:55.4	12:48:59.7	0	4s	[+4]	25°	13°
55	Tmp	143	5.309	12:49:28.0	12:49:26.3	0	2s	-2	17°	13°
56	Tmp	143	5.545	12:49:59.5	12:50:00.7	0	1s	+1	10°	13°
57	Tmp	146	0.116	12:51:33.9	12:51:42.6	0	9s	[+9]	36°	13°
58	Tmp	147	0.619	12:52:35.6	12:52:31.5	0	4s	-4	31°	13°
59	Tmp	150	0.854	12:53:02.6	12:53:03.0	0	0s	0	5°	12°
60	Tmp	155	1.579	12:54:30.2	12:54:28.9	0	1s	-1	13°	12°
61	Tmp	157	1.766	12:54:51.8	12:54:50.1	0	2s	-2	19°	13°
62	Tmp	159	2.216	12:55:54.8	12:55:53.2	0	2s	-2	17°	13°
63	Tmp	161	2.906	12:57:17.5	12:57:16.4	0	1s	-1	17°	13°
64	Tmp	163	3.209	12:57:54.6	12:57:52.5	0	2s	-2	23°	13°
65	Tmp	165	3.658	12:58:45.0	12:58:46.2	0	1s	+1	12°	13°
66	Tmp	165	4.098	12:59:25.7	12:59:25.7	0	0s	0	8°	12°
67	Tmp	169	4.753	13:00:43.2	13:00:42.4	0	1s	-1	18°	11°
68	Tmp	170	4.982	13:01:04.4	13:01:04.1	0	0s	0	5°	11°
69	Tmp	175	6.038	13:03:01.2	13:03:00.3	0	1s	-1	15°	11°
70	Tmp	175	6.412	13:03:42.0	13:03:40.6	0	1s	-1	12°	11°
71	Tmp	182	0.487	13:07:19.5	13:07:14.8	0	5s	-5	29°	12°
72	Tmp	185	0.853	13:08:17.9	13:08:21.2	0	3s	+3	16°	12°
73	Tmp	187	1.242	13:09:13.6	13:09:17.8	0	4s	[+4]	20°	11°
74	Tmp	189	1.515	13:09:55.8	13:09:57.1	0	1s	+1	11°	11°
75	Tmp	190	1.841	13:10:41.2	13:10:43.3	0	2s	+2	18°	11°
76	Tmp	192	2.080	13:11:19.1	13:11:25.4	0	6s	[+6]	38°	11°
77	Tmp	196	2.663	13:12:55.8	13:13:02.3	0	7s	[+7]	26°	11°
78	Tmp	199	3.567	13:14:38.9	13:14:48.5	0	10s	[+10]	33°	11°
79	Tmp	200	4.453	13:16:00.1	13:15:59.1	0	1s	-1	10°	12°
80	Tmp	203	4.998	13:17:01.1	13:17:02.3	0	1s	+1	12°	12°

Num	70	Pen	0	PCZ	11	Total PP	166	Col. Final	12°
-----	----	-----	---	-----	----	----------	-----	------------	-----

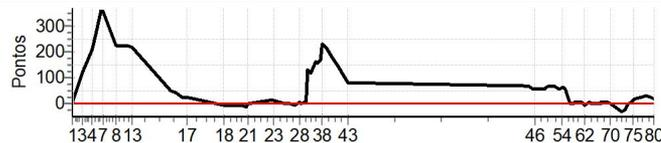




SALVADOR - BA - Mitsubishi MotorSports 2023

Performance Individual

PC	Tp	Trc	DistPC	Ideal	Passagem	Pen	Erro	Pontos	NoPC	AtePC	PC	Tp	Trc	DistPC	Ideal	Passagem	Pen	Erro	Pontos	NoPC	AtePC										
N u m	71	71 / Robson Oliveira Nunes / Alison Vinicius Santos																													
		Cat / NL / Largada			LIGHT / 71 / 09:41:00																										
		Salvador-BA									PAJERO TR4 FLEX 2.0 4X4 AT 5P																				
1	Tmp	2	0.217	10:21:28.9	10:21:38.3	0	9s	+9	45°	38°	53	Tmp	142	4.786	12:49:23.4	12:50:23.7	0	1m00s	+60	50°	51°										
2	Tmp	5	0.963	10:23:02.2	10:24:09.2	0	1m07s	+67	64°	49°	54	Tmp	142	5.053	12:49:55.4	12:51:02.1	0	1m07s	+67	50°	50°										
3	Tmp	7	1.734	10:24:31.6	10:26:29.4	0	1m58s	+118	67°	60°	55	Tmp	143	5.309	12:50:28.0	12:51:35.4	0	1m07s	+67	51°	49°										
4	Tmp	12	2.764	10:27:10.8	10:30:33.9	0	3m23s	+203	65°	61°	56	Tmp	143	5.545	12:50:59.5	12:52:00.6	0	1m01s	+61	48°	49°										
5	Tmp	14	3.244	10:28:20.3	10:32:36.3	0	4m16s	[+256]	65°	64°	57	Tmp	146	0.116	12:52:33.9	12:52:39.3	0	5s	+5	25°	49°										
6	Tmp	16	3.966	10:30:05.0	10:36:10.6	0	6m06s	[+366]	66°	65°	58	Tmp	147	0.619	12:53:35.6	12:53:35.7	0	0s	0	4°	49°										
7	Tmp	18	4.281	10:30:53.5	10:36:47.3	0	5m54s	[+354]	65°	65°	59	Tmp	150	0.854	12:54:02.6	12:54:09.0	0	6s	+6	37°	48°										
8	Tmp	21	0.235	10:34:43.1	10:38:28.1	0	3m45s	[+225]	64°	65°	60	Tmp	155	1.579	12:55:30.2	12:55:40.9	0	11s	+11	40°	48°										
9	Tmp	21	0.582	10:35:17.8	10:39:02.2	0	3m44s	[+224]	64°	65°	61	Tmp	157	1.766	12:55:51.8	12:56:03.4	0	12s	+12	40°	48°										
10	Tmp	25	1.107	10:36:12.7	10:39:59.0	0	3m46s	[+226]	64°	65°	62	Tmp	159	2.216	12:56:54.8	12:56:51.4	0	3s	-3	24°	48°										
11	Tmp	28	1.842	10:37:43.1	10:41:27.2	0	3m44s	[+224]	64°	65°	63	Tmp	161	2.906	12:58:17.5	12:58:23.0	0	6s	+6	36°	48°										
12	Tmp	30	2.073	10:38:14.6	10:41:58.0	0	3m43s	+223	63°	65°	64	Tmp	163	3.209	12:58:54.6	12:58:59.3	0	5s	+5	36°	48°										
13	Tmp	34	2.567	10:39:24.4	10:43:05.6	0	3m41s	+221	63°	63°	65	Tmp	165	3.658	12:59:45.0	12:59:48.1	0	3s	+3	21°	48°										
14	Tmp	38	0.156	10:51:23.0	10:52:13.3	0	50s	+50	56°	63°	66	Tmp	165	4.098	13:00:25.7	13:00:28.9	0	3s	+3	25°	48°										
15	Tmp	38	0.786	10:52:38.6	10:53:24.0	0	45s	+45	54°	63°	67	Tmp	169	4.753	13:01:43.2	13:01:45.4	0	2s	+2	24°	48°										
16	Tmp	41	1.717	10:54:39.1	10:55:06.4	0	27s	+27	54°	63°	68	Tmp	170	4.982	13:02:04.4	13:02:13.7	0	9s	+9	40°	48°										
17	Tmp	43	2.587	10:56:25.2	10:56:52.9	0	28s	+28	50°	62°	69	Tmp	175	6.038	13:04:01.2	13:04:11.5	0	10s	+10	40°	48°										
18	Tmp	45	0.304	11:07:32.8	11:07:27.5	0	5s	-5	37°	61°	70	Tmp	175	6.412	13:04:42.0	13:04:42.4	0	0s	0	4°	47°										
19	Tmp	50	1.496	11:12:45.2	11:12:42.5	0	3s	-3	17°	61°	71	Tmp	182	0.487	13:08:19.5	13:07:51.2	0	28s	-28	48°	47°										
20	Tmp	52	1.919	11:14:15.3	11:14:08.4	0	7s	-7	27°	61°	72	Tmp	185	0.853	13:09:17.9	13:08:58.3	0	20s	-20	47°	47°										
21	Tmp	53	2.144	11:14:47.0	11:14:47.9	0	1s	+1	8°	61°	73	Tmp	187	1.242	13:10:13.6	13:10:15.9	0	2s	+2	9°	47°										
22	Tmp	57	0.541	11:21:20.1	11:21:33.1	0	13s	+13	42°	60°	74	Tmp	189	1.515	13:10:55.8	13:11:03.2	0	7s	+7	40°	46°										
23	Tmp	59	1.174	11:22:39.3	11:22:55.7	0	16s	+16	42°	59°	75	Tmp	190	1.841	13:11:41.2	13:11:57.0	0	16s	+16	47°	46°										
24	Tmp	65	2.453	11:25:53.2	11:25:58.2	0	5s	+5	33°	59°	76	Tmp	192	2.080	13:12:19.1	13:12:38.3	0	19s	+19	47°	46°										
25	Tmp	66	2.685	11:26:31.0	11:26:32.2	0	1s	+1	11°	59°	77	Tmp	196	2.663	13:13:55.8	13:14:21.1	0	25s	+25	41°	46°										
26	Tmp	69	3.056	11:27:37.6	11:27:41.8	0	4s	+4	29°	58°	78	Tmp	199	3.567	13:15:38.9	13:16:14.7	0	36s	+36	43°	46°										
27	Tmp	71	3.495	11:29:06.8	11:29:04.2	0	3s	-3	23°	57°	79	Tmp	200	4.453	13:17:00.1	13:17:29.7	0	30s	+30	42°	46°										
28	Tmp	73	3.987	11:30:23.3	11:30:30.2	0	7s	+7	33°	56°	80	Tmp	203	4.998	13:18:01.1	13:18:25.5	0	24s	+24	44°	46°										
29	Tmp	74	4.168	11:30:45.1	11:30:49.9	0	5s	+5	30°	56°	<table border="1"> <tr> <td>Num</td><td>71</td><td>Pen</td><td>0</td><td>PCZ</td><td>2</td><td>Total PP</td><td>3770</td><td>Col. Final</td><td>46°</td> </tr> </table>											Num	71	Pen	0	PCZ	2	Total PP	3770	Col. Final	46°
Num	71	Pen	0	PCZ	2	Total PP	3770	Col. Final	46°																						
30	Tmp	77	4.548	11:31:58.7	11:32:05.0	0	6s	+6	29°	55°																					
31	Tmp	79	4.708	11:32:18.9	11:32:26.1	0	7s	+7	28°	54°																					
32	Tmp	81	4.896	11:32:56.4	11:35:08.6	0	2m12s	+132	55°	54°																					
33	Tmp	83	5.053	11:33:29.0	11:35:32.4	0	2m03s	+123	54°	54°																					
34	Tmp	83	5.190	11:33:49.5	11:35:49.1	0	2m00s	+120	54°	53°																					
35	Tmp	84	5.702	11:35:15.1	11:38:00.0	0	2m45s	+165	56°	53°																					
36	Tmp	85	5.858	11:35:43.8	11:38:19.6	0	2m36s	+156	54°	53°																					
37	Tmp	88	6.144	11:36:36.7	11:39:28.8	0	2m52s	+172	56°	52°																					
38	Tmp	91	6.398	11:37:25.0	11:41:13.2	0	3m48s	[+228]	56°	53°																					
39	Tmp	93	7.064	11:38:46.1	11:42:16.2	0	3m30s	+210	56°	54°																					
40	Tmp	96	7.692	11:40:19.5	11:43:22.6	0	3m03s	+183	56°	54°																					
41	Tmp	103	8.434	11:42:19.7	11:44:44.5	0	2m25s	+145	55°	54°																					
42	Tmp	111	9.126	11:44:54.3	11:46:17.5	0	1m23s	+83	53°	53°																					
43	Tmp	112	9.264	11:45:13.9	11:46:34.1	0	1m20s	+80	53°	52°																					
44	Tmp	118	0.839	12:39:52.0	12:41:04.2	0	1m12s	+72	55°	52°																					
45	Tmp	120	1.694	12:41:29.9	12:42:27.2	0	57s	+57	53°	52°																					
46	Tmp	122	1.963	12:42:02.9	12:42:59.3	0	56s	+56	53°	52°																					
47	Tmp	128	2.652	12:44:35.2	12:45:36.6	0	1m01s	+61	48°	50°																					
48	Tmp	129	2.965	12:45:09.5	12:46:13.7	0	1m04s	+64	49°	51°																					
49	Tmp	132	3.477	12:46:12.5	12:47:20.7	0	1m08s	+68	52°	51°																					
50	Tmp	134	3.736	12:46:43.8	12:47:55.8	0	1m12s	+72	53°	51°																					
51	Tmp	136	3.965	12:47:17.3	12:48:27.7	0	1m10s	+70	51°	51°																					
52	Tmp	137	4.163	12:47:44.9	12:48:54.9	0	1m10s	+70	51°	51°																					





SALVADOR - BA - Mitsubishi MotorSports 2023

Performance Individual

PC	Tp	Trc	DistPC	Ideal	Passagem	Pen	Erro	Pontos	NoPC	AtePC	PC	Tp	Trc	DistPC	Ideal	Passagem	Pen	Erro	Pontos	NoPC	AtePC										
N u m	72	72 / Jonael Cedraz de Oliveira Jr / Augusto Cezar Gois de Souza										53	Tmp	142	4.786	13:29:23.4	13:29:44.4	0	21s	+21	37°	44°									
	43°	Cat / NL / Largada		LIGHT / 111 / 10:21:00								54	Tmp	142	5.053	13:29:55.4	13:30:18.8	0	23s	+23	39°	44°									
	Salvador-BA					Mitsubishi Pajero HPE 3.2 2 portas						55	Tmp	143	5.309	13:30:28.0	13:30:52.3	0	24s	+24	38°	44°									
PC	Tp	Trc	DistPC	Ideal	Passagem	Pen	Erro	Pontos	NoPC	AtePC	PC	Tp	Trc	DistPC	Ideal	Passagem	Pen	Erro	Pontos	NoPC	AtePC										
1	Tmp	2	0.217	11:01:28.9	11:03:15.5	0	1m47s	+107	69°	59°	56	Tmp	143	5.545	13:30:59.5	13:31:22.7	0	23s	+23	36°	43°										
2	Tmp	5	0.963	11:03:02.2	11:04:28.2	0	1m26s	+86	66°	69°	57	Tmp	146	0.116	13:32:33.9	13:32:39.1	0	5s	+5	20°	42°										
3	Tmp	7	1.734	11:04:31.6	11:05:47.6	0	1m16s	+76	65°	68°	58	Tmp	147	0.619	13:33:35.6	13:33:27.6	0	8s	-8	37°	42°										
4	Tmp	12	2.764	11:07:10.8	11:07:56.2	0	45s	+45	47°	64°	59	Tmp	150	0.854	13:34:02.6	13:33:52.0	0	11s	-11	43°	42°										
5	Tmp	14	3.244	11:08:20.3	11:08:54.5	0	34s	+34	42°	58°	60	Tmp	155	1.579	13:35:30.2	13:35:08.0	0	22s	-22	45°	42°										
6	Tmp	16	3.966	11:10:05.0	11:10:07.4	0	2s	+2	15°	54°	61	Tmp	157	1.766	13:35:51.8	13:35:26.4	0	25s	-25	48°	41°										
7	Tmp	18	4.281	11:10:53.5	11:10:41.5	0	12s	-12	34°	49°	62	Tmp	159	2.216	13:36:54.8	13:36:14.2	0	41s	-41	51°	41°										
8	Tmp	21	0.235	11:14:43.1	11:14:47.3	0	4s	+4	20°	49°	63	Tmp	161	2.906	13:38:17.5	13:37:24.9	0	53s	-53	51°	41°										
9	Tmp	21	0.582	11:15:17.8	11:15:17.5	0	0s	0	3°	47°	64	Tmp	163	3.209	13:38:54.6	13:37:56.2	0	58s	-58	52°	41°										
10	Tmp	25	1.107	11:16:12.7	11:16:07.1	0	6s	-6	34°	45°	65	Tmp	165	3.658	13:39:45.0	13:38:35.9	0	1m09s	-69	54°	41°										
11	Tmp	28	1.842	11:17:43.1	11:17:52.5	0	9s	+9	38°	43°	66	Tmp	165	4.098	13:40:25.7	13:39:13.0	0	1m13s	-73	53°	41°										
12	Tmp	30	2.073	11:18:14.6	11:18:21.7	0	7s	+7	34°	42°	67	Tmp	169	4.753	13:41:43.2	13:40:16.4	0	1m27s	-87	55°	42°										
13	Tmp	34	2.567	11:19:24.4	11:19:15.5	0	9s	-9	39°	41°	68	Tmp	170	4.982	13:42:04.4	13:40:39.1	0	1m25s	-85	54°	43°										
14	Tmp	38	0.156	11:31:23.0	11:31:23.8	0	1s	+1	6°	40°	69	Tmp	175	6.038	13:44:01.2	13:43:12.6	0	49s	-49	52°	42°										
15	Tmp	38	0.786	11:32:38.6	11:32:30.6	0	8s	-8	35°	41°	70	Tmp	175	6.412	13:44:42.0	13:43:43.9	0	58s	-58	54°	42°										
16	Tmp	41	1.717	11:34:39.1	11:34:31.5	0	8s	-8	38°	41°	71	Tmp	182	0.487	13:48:19.5	13:47:46.4	0	33s	-33	50°	41°										
17	Tmp	43	2.587	11:36:25.2	11:36:36.0	0	11s	+11	39°	41°	72	Tmp	185	0.853	13:49:17.9	13:48:37.4	0	41s	-41	52°	42°										
18	Tmp	45	0.304	11:47:32.8	11:47:56.6	0	24s	+24	53°	42°	73	Tmp	187	1.242	13:50:13.6	13:49:28.7	0	45s	-45	53°	43°										
19	Tmp	50	1.496	11:52:45.2	11:52:14.4	0	31s	-31	50°	42°	74	Tmp	189	1.515	13:50:55.8	13:50:07.0	0	49s	-49	54°	43°										
20	Tmp	52	1.919	11:54:15.3	11:53:40.4	0	35s	-35	51°	42°	75	Tmp	190	1.841	13:51:41.2	13:50:51.8	0	49s	-49	53°	43°										
21	Tmp	53	2.144	11:54:47.0	11:54:21.2	0	26s	-26	47°	41°	76	Tmp	192	2.080	13:52:19.1	13:51:30.9	0	48s	-48	50°	43°										
22	Tmp	57	0.541	12:01:20.1	12:01:44.4	0	24s	+24	52°	40°	77	Tmp	196	2.663	13:53:55.8	13:53:17.4	0	38s	-38	47°	43°										
23	Tmp	59	1.174	12:02:39.3	12:03:11.1	0	32s	+32	52°	40°	78	Tmp	199	3.567	13:55:38.9	13:54:59.9	0	39s	-39	45°	43°										
24	Tmp	65	2.453	12:05:53.2	12:05:59.2	0	6s	+6	38°	39°	79	Tmp	200	4.453	13:57:00.1	13:56:26.7	0	33s	-33	43°	43°										
25	Tmp	66	2.685	12:06:31.0	12:06:42.1	0	11s	+11	46°	39°	80	Tmp	203	4.998	13:58:01.1	13:57:40.7	0	20s	-20	41°	43°										
26	Tmp	69	3.056	12:07:37.6	12:07:47.9	0	10s	+10	43°	39°	<table border="1" style="width: 100%; border-collapse: collapse; font-size: 8px;"> <tr> <td>Num</td><td>72</td><td>Pen</td><td>0</td><td>PCZ</td><td>1</td><td>Total PP</td><td>2670</td><td>Col. Final</td><td>43°</td> </tr> </table>											Num	72	Pen	0	PCZ	1	Total PP	2670	Col. Final	43°
Num	72	Pen	0	PCZ	1	Total PP	2670	Col. Final	43°																						
27	Tmp	71	3.495	12:09:06.8	12:10:32.5	0	1m26s	+86	58°	41°																					
28	Tmp	73	3.987	12:10:23.3	12:11:38.8	0	1m16s	+76	56°	43°																					
29	Tmp	74	4.168	12:10:45.1	12:11:55.7	0	1m11s	+71	55°	44°																					
30	Tmp	77	4.548	12:11:58.7	12:12:56.8	0	58s	+58	54°	43°																					
31	Tmp	79	4.708	12:12:18.9	12:13:30.5	0	1m12s	+72	57°	43°																					
32	Tmp	81	4.896	12:12:56.4	12:14:19.0	0	1m23s	+83	50°	43°																					
33	Tmp	83	5.053	12:13:29.0	12:14:54.1	0	1m25s	+85	49°	43°																					
34	Tmp	83	5.190	12:13:49.5	12:15:15.9	0	1m26s	+86	49°	44°																					
35	Tmp	84	5.702	12:15:15.1	12:18:16.1	0	3m01s	+181	57°	45°																					
36	Tmp	85	5.858	12:15:43.8	12:19:25.7	0	3m42s	[+222]	56°	44°																					
37	Tmp	88	6.144	12:16:36.7	12:20:23.8	0	3m47s	[+227]	57°	44°																					
38	Tmp	91	6.398	12:17:25.0	12:23:07.4	0	5m42s	[+342]	60°	45°																					
39	Tmp	93	7.064	12:18:46.1	12:24:04.5	0	5m18s	[+318]	59°	46°																					
40	Tmp	96	7.692	12:20:19.5	12:25:15.6	0	4m56s	[+296]	58°	46°																					
41	Tmp	103	8.434	12:22:19.7	12:26:42.1	0	4m22s	[+262]	58°	47°																					
42	Tmp	111	9.126	12:24:54.3	12:28:32.7	0	3m38s	[+218]	58°	48°																					
43	Tmp	112	9.264	12:25:13.9	12:28:57.1	0	3m43s	[+223]	58°	48°																					
44	Tmp	118	0.839	13:19:52.0	13:19:43.9	0	8s	-8	34°	48°																					
45	Tmp	120	1.694	13:21:29.9	13:21:10.4	0	20s	-20	44°	47°																					
46	Tmp	122	1.963	13:22:02.9	13:21:43.1	0	20s	-20	44°	47°																					
47	Tmp	128	2.652	13:24:35.2	13:24:07.0	0	28s	-28	45°	47°																					
48	Tmp	129	2.965	13:25:09.5	13:24:45.7	0	24s	-24	43°	47°																					
49	Tmp	132	3.477	13:26:12.5	13:26:10.6	0	2s	-2	9°	47°																					
50	Tmp	134	3.736	13:26:43.8	13:26:41.4	0	2s	-2	12°	46°																					
51	Tmp	136	3.965	13:27:17.3	13:27:16.3	0	1s	-1	7°	44°																					
52	Tmp	137	4.163	13:27:44.9	13:27:58.0	0	13s	+13	36°	44°																					





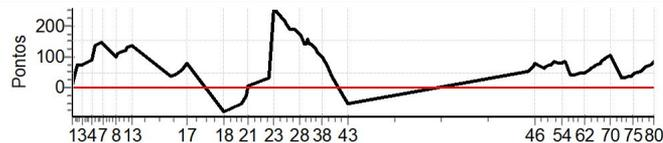
SALVADOR - BA - Mitsubishi MotorSports 2023

Performance Individual

PC	Tp	Trc	DistPC	Ideal	Passagem	Pen	Erro	Pontos	NoPC	AtePC
N u m	73	73 / Roberto da Silva Vanderlei / Joao Pedro de Souza								
		Cat / NL / Largada LIGHT / 73 / 09:43:00								
		Salvador-BA				Triton Sport HPEs				
PC	Tp	Trc	DistPC	Ideal	Passagem	Pen	Erro	Pontos	NoPC	AtePC
1	Tmp	2	0.217	10:23:28.9	10:23:39.4	0	11s	+11	50°	43°
2	Tmp	5	0.963	10:25:02.2	10:26:15.8	0	1m14s	+74	65°	51°
3	Tmp	7	1.734	10:26:31.6	10:27:45.7	0	1m14s	+74	64°	61°
4	Tmp	12	2.764	10:29:10.8	10:30:39.9	0	1m29s	+89	54°	60°
5	Tmp	14	3.244	10:30:20.3	10:32:38.5	0	2m18s	+138	60°	59°
6	Tmp	16	3.966	10:32:05.0	10:34:35.2	0	2m30s	+150	61°	60°
7	Tmp	18	4.281	10:32:53.5	10:35:18.9	0	2m25s	+145	61°	61°
8	Tmp	21	0.235	10:36:43.1	10:38:22.3	0	1m39s	+99	61°	62°
9	Tmp	21	0.582	10:37:17.8	10:39:08.5	0	1m51s	+111	61°	62°
10	Tmp	25	1.107	10:38:12.7	10:40:11.9	0	1m59s	+119	60°	61°
11	Tmp	28	1.842	10:39:43.1	10:41:45.1	0	2m02s	+122	58°	60°
12	Tmp	30	2.073	10:40:14.6	10:42:25.6	0	2m11s	+131	59°	60°
13	Tmp	34	2.567	10:41:24.4	10:43:40.4	0	2m16s	+136	59°	60°
14	Tmp	38	0.156	10:53:23.0	10:54:03.2	0	40s	+40	52°	60°
15	Tmp	38	0.786	10:54:38.6	10:55:25.0	0	46s	+46	56°	60°
16	Tmp	41	1.717	10:56:39.1	10:57:38.4	0	59s	+59	56°	59°
17	Tmp	43	2.587	10:58:25.2	10:59:45.3	0	1m20s	+80	56°	59°
18	Tmp	45	0.304	11:09:32.8	11:08:17.2	0	1m16s	-76	60°	59°
19	Tmp	50	1.496	11:14:45.2	11:13:56.3	0	49s	-49	59°	59°
20	Tmp	52	1.919	11:16:15.3	11:15:52.0	0	23s	-23	46°	58°
21	Tmp	53	2.144	11:16:47.0	11:16:56.8	0	10s	+10	36°	58°
22	Tmp	57	0.541	11:23:20.1	11:23:56.0	0	36s	+36	57°	57°
23	Tmp	59	1.174	11:24:39.3	11:28:57.7	0	4m18s	[+258]	62°	58°
24	Tmp	65	2.453	11:27:53.2	11:31:28.5	0	3m35s	[+215]	62°	58°
25	Tmp	66	2.685	11:28:31.0	11:31:57.0	0	3m26s	[+206]	62°	58°
26	Tmp	69	3.056	11:29:37.6	11:32:48.9	0	3m11s	[+191]	62°	59°
27	Tmp	71	3.495	11:31:06.8	11:34:15.2	0	3m08s	[+188]	60°	59°
28	Tmp	73	3.987	11:32:23.3	11:35:18.1	0	2m55s	[+175]	60°	58°
29	Tmp	74	4.168	11:32:45.1	11:35:32.5	0	2m47s	[+167]	59°	58°
30	Tmp	77	4.548	11:33:58.7	11:36:21.3	0	2m23s	+143	59°	58°
31	Tmp	79	4.708	11:34:18.9	11:36:39.6	0	2m21s	+141	59°	59°
32	Tmp	81	4.896	11:34:56.4	11:37:33.5	0	2m37s	[+157]	57°	58°
33	Tmp	83	5.053	11:35:29.0	11:37:53.1	0	2m24s	+144	56°	58°
34	Tmp	83	5.190	11:35:49.5	11:38:10.0	0	2m21s	+141	56°	58°
35	Tmp	84	5.702	11:37:15.1	11:39:20.0	0	2m05s	+125	49°	58°
36	Tmp	85	5.858	11:37:43.8	11:39:42.7	0	1m59s	+119	48°	56°
37	Tmp	88	6.144	11:38:36.7	11:40:26.0	0	1m49s	+109	49°	56°
38	Tmp	91	6.398	11:39:25.0	11:41:09.1	0	1m44s	+104	49°	55°
39	Tmp	93	7.064	11:40:46.1	11:42:00.3	0	1m14s	+74	49°	55°
40	Tmp	96	7.692	11:42:19.5	11:42:59.4	0	40s	+40	41°	55°
41	Tmp	103	8.434	11:44:19.7	11:44:23.5	0	4s	+4	24°	55°
42	Tmp	111	9.126	11:46:54.3	11:46:05.9	0	48s	-48	46°	55°
43	Tmp	112	9.264	11:47:13.9	11:46:22.9	0	51s	-51	47°	54°
44	Tmp	118	0.839	12:41:52.0	12:42:46.9	0	55s	+55	51°	54°
45	Tmp	120	1.694	12:43:29.9	12:44:42.2	0	1m12s	+72	55°	54°
46	Tmp	122	1.963	12:44:02.9	12:45:23.8	0	1m21s	+81	55°	54°
47	Tmp	128	2.652	12:46:35.2	12:47:39.6	0	1m04s	+64	50°	54°
48	Tmp	129	2.965	12:47:09.5	12:48:17.6	0	1m08s	+68	50°	52°
49	Tmp	132	3.477	12:48:12.5	12:49:25.8	0	1m13s	+73	54°	52°
50	Tmp	134	3.736	12:48:43.8	12:50:01.1	0	1m17s	+77	54°	52°
51	Tmp	136	3.965	12:49:17.3	12:50:38.4	0	1m21s	+81	54°	52°
52	Tmp	137	4.163	12:49:44.9	12:51:09.1	0	1m24s	+84	54°	52°

PC	Tp	Trc	DistPC	Ideal	Passagem	Pen	Erro	Pontos	NoPC	AtePC
53	Tmp	142	4.786	12:51:23.4	12:52:45.4	0	1m22s	+82	53°	52°
54	Tmp	142	5.053	12:51:55.4	12:53:18.5	0	1m23s	+83	53°	53°
55	Tmp	143	5.309	12:52:28.0	12:53:53.2	0	1m25s	+85	53°	52°
56	Tmp	143	5.545	12:52:59.5	12:54:26.7	0	1m27s	+87	53°	51°
57	Tmp	146	0.116	12:54:33.9	12:55:17.3	0	43s	+43	44°	51°
58	Tmp	147	0.619	12:55:35.6	12:56:19.0	0	43s	+43	50°	51°
59	Tmp	150	0.854	12:56:02.6	12:56:48.4	0	46s	+46	50°	51°
60	Tmp	155	1.579	12:57:30.2	12:58:21.0	0	51s	+51	52°	50°
61	Tmp	157	1.766	12:57:51.8	12:58:42.6	0	51s	+51	52°	51°
62	Tmp	159	2.216	12:58:54.8	12:59:44.9	0	50s	+50	54°	51°
63	Tmp	161	2.906	13:00:17.5	13:01:19.6	0	1m02s	+62	54°	51°
64	Tmp	163	3.209	13:00:54.6	13:01:59.7	0	1m05s	+65	54°	51°
65	Tmp	165	3.658	13:01:45.0	13:02:53.3	0	1m08s	+68	53°	51°
66	Tmp	165	4.098	13:02:25.7	13:03:40.1	0	1m14s	+74	54°	51°
67	Tmp	169	4.753	13:03:43.2	13:05:04.3	0	1m21s	+81	53°	51°
68	Tmp	170	4.982	13:04:04.4	13:05:29.6	0	1m25s	+85	55°	51°
69	Tmp	175	6.038	13:06:01.2	13:07:42.5	0	1m41s	+101	55°	51°
70	Tmp	175	6.412	13:06:42.0	13:08:28.2	0	1m46s	+106	55°	51°
71	Tmp	182	0.487	13:10:19.5	13:10:52.3	0	33s	+33	51°	51°
72	Tmp	185	0.853	13:11:17.9	13:11:51.9	0	34s	+34	50°	51°
73	Tmp	187	1.242	13:12:13.6	13:12:50.8	0	37s	+37	51°	51°
74	Tmp	189	1.515	13:12:55.8	13:13:36.0	0	40s	+40	52°	51°
75	Tmp	190	1.841	13:13:41.2	13:14:25.9	0	45s	+45	50°	51°
76	Tmp	192	2.080	13:14:19.1	13:15:07.3	0	48s	+48	51°	51°
77	Tmp	196	2.663	13:15:55.8	13:16:50.6	0	55s	+55	53°	51°
78	Tmp	199	3.567	13:17:38.9	13:18:47.7	0	1m09s	+69	54°	51°
79	Tmp	200	4.453	13:19:00.1	13:20:17.4	0	1m17s	+77	55°	51°
80	Tmp	203	4.998	13:20:01.1	13:21:27.1	0	1m26s	+86	55°	51°

Num 73 Pen 0 PCZ 0 Total PP 5503 Col. Final 51°



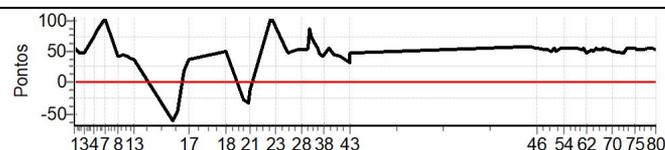


SALVADOR - BA - Mitsubishi MotorSports 2023

Performance Individual

PC	Tp	Trc	DistPC	Ideal	Passagem	Pen	Erro	Pontos	NoPC	AtePC	PC	Tp	Trc	DistPC	Ideal	Passagem	Pen	Erro	Pontos	NoPC	AtePC	
N u m	74	74 / Luis Carlos Caldeira Teixeira / Gustavo Andrade Santos																				
		Cat / NL / Largada			LIGHT / 74 / 09:44:00																	
		Salvador-BA									L200 TRITON HPE 3.2 DIESEL AT											
PC	Tp	Trc	DistPC	Ideal	Passagem	Pen	Erro	Pontos	NoPC	AtePC	PC	Tp	Trc	DistPC	Ideal	Passagem	Pen	Erro	Pontos	NoPC	AtePC	
1	Tmp	2	0.217	10:24:28.9	10:25:23.2	0	54s	+54	66°	56°	53	Tmp	142	4.786	12:52:23.4	12:53:18.5	0	55s	+55	48°	45°	
2	Tmp	5	0.963	10:26:02.2	10:26:50.5	0	48s	+48	60°	64°	54	Tmp	142	5.053	12:52:55.4	12:53:49.3	0	54s	+54	48°	45°	
3	Tmp	7	1.734	10:27:31.6	10:28:18.7	0	47s	+47	58°	62°	55	Tmp	143	5.309	12:53:28.0	12:54:21.7	0	54s	+54	48°	46°	
4	Tmp	12	2.764	10:30:10.8	10:31:22.6	0	1m12s	[+72]	50°	59°	56	Tmp	143	5.545	12:53:59.5	12:54:54.1	0	55s	+55	47°	46°	
5	Tmp	14	3.244	10:31:20.3	10:32:43.5	0	1m23s	[+83]	53°	57°	57	Tmp	146	0.116	12:55:33.9	12:56:29.9	0	56s	+56	50°	45°	
6	Tmp	16	3.966	10:33:05.0	10:34:44.7	0	1m40s	[+100]	58°	57°	58	Tmp	147	0.619	12:56:35.6	12:57:29.5	0	54s	+54	53°	45°	
7	Tmp	18	4.281	10:33:53.5	10:35:34.2	0	1m41s	[+101]	57°	57°	59	Tmp	150	0.854	12:57:02.6	12:57:57.6	0	55s	+55	53°	44°	
8	Tmp	21	0.235	10:37:43.1	10:38:25.4	0	42s	+42	48°	57°	60	Tmp	155	1.579	12:58:30.2	12:59:23.4	0	53s	+53	53°	44°	
9	Tmp	21	0.582	10:38:17.8	10:39:01.2	0	43s	+43	49°	54°	61	Tmp	157	1.766	12:58:51.8	12:59:45.9	0	54s	+54	53°	44°	
10	Tmp	25	1.107	10:39:12.7	10:39:57.8	0	45s	+45	48°	53°	62	Tmp	159	2.216	12:59:54.8	13:00:43.2	0	48s	+48	52°	44°	
11	Tmp	28	1.842	10:40:43.1	10:41:24.3	0	41s	+41	48°	53°	63	Tmp	161	2.906	13:01:17.5	13:02:10.9	0	53s	+53	52°	44°	
12	Tmp	30	2.073	10:41:14.6	10:41:53.7	0	39s	+39	48°	52°	64	Tmp	163	3.209	13:01:54.6	13:02:46.0	0	51s	+51	51°	44°	
13	Tmp	34	2.567	10:42:24.4	10:43:00.0	0	36s	+36	47°	52°	65	Tmp	165	3.658	13:02:45.0	13:03:40.2	0	55s	+55	50°	44°	
14	Tmp	38	0.156	10:54:23.0	10:53:22.4	0	1m01s	-61	57°	52°	66	Tmp	165	4.098	13:03:25.7	13:04:19.1	0	53s	+53	50°	45°	
15	Tmp	38	0.786	10:55:38.6	10:54:53.0	0	46s	-46	55°	51°	67	Tmp	169	4.753	13:04:43.2	13:05:36.3	0	53s	+53	52°	45°	
16	Tmp	41	1.717	10:57:39.1	10:57:59.4	0	20s	+20	49°	51°	68	Tmp	170	4.982	13:05:04.4	13:05:59.1	0	55s	+55	52°	45°	
17	Tmp	43	2.587	10:59:25.2	11:00:01.4	0	36s	+36	52°	51°	69	Tmp	175	6.038	13:07:01.2	13:07:53.3	0	52s	+52	53°	45°	
18	Tmp	45	0.304	11:10:32.8	11:11:22.2	0	49s	+49	58°	51°	70	Tmp	175	6.412	13:07:42.0	13:08:33.4	0	51s	+51	52°	46°	
19	Tmp	50	1.496	11:15:45.2	11:15:17.2	0	28s	-28	49°	51°	71	Tmp	182	0.487	13:11:19.5	13:12:05.8	0	46s	+46	54°	46°	
20	Tmp	52	1.919	11:17:15.3	11:16:42.0	0	33s	-33	50°	51°	72	Tmp	185	0.853	13:12:17.9	13:13:11.9	0	54s	+54	55°	46°	
21	Tmp	53	2.144	11:17:47.0	11:17:34.6	0	12s	-12	37°	51°	73	Tmp	187	1.242	13:13:13.6	13:14:08.6	0	55s	+55	56°	45°	
22	Tmp	57	0.541	11:24:20.1	11:26:04.3	0	1m44s	[+104]	61°	52°	74	Tmp	189	1.515	13:13:55.8	13:14:50.0	0	54s	+54	56°	45°	
23	Tmp	59	1.174	11:25:39.3	11:27:06.9	0	1m28s	[+88]	60°	53°	75	Tmp	190	1.841	13:14:41.2	13:15:35.8	0	55s	+55	55°	45°	
24	Tmp	65	2.453	11:28:53.2	11:29:43.6	0	50s	+50	55°	54°	76	Tmp	192	2.080	13:15:19.1	13:16:11.9	0	53s	+53	53°	45°	
25	Tmp	66	2.685	11:29:31.0	11:30:18.5	0	48s	+48	56°	52°	77	Tmp	196	2.663	13:16:55.8	13:17:49.2	0	53s	+53	52°	45°	
26	Tmp	69	3.056	11:30:37.6	11:31:28.8	0	51s	+51	55°	52°	78	Tmp	199	3.567	13:18:38.9	13:19:32.9	0	54s	+54	51°	45°	
27	Tmp	71	3.495	11:32:06.8	11:32:59.0	0	52s	+52	53°	52°	79	Tmp	200	4.453	13:20:00.1	13:20:53.6	0	54s	+54	51°	45°	
28	Tmp	73	3.987	11:33:23.3	11:34:16.3	0	53s	+53	54°	53°	80	Tmp	203	4.998	13:21:01.1	13:21:53.0	0	52s	+52	52°	45°	
29	Tmp	74	4.168	11:33:45.1	11:34:38.2	0	53s	+53	53°	53°												
30	Tmp	77	4.548	11:34:58.7	11:35:50.9	0	52s	+52	51°	53°												
31	Tmp	79	4.708	11:35:18.9	11:36:13.2	0	54s	+54	51°	53°												
32	Tmp	81	4.896	11:35:56.4	11:37:21.7	0	1m25s	[+85]	51°	52°												
33	Tmp	83	5.053	11:36:29.0	11:37:41.7	0	1m13s	[+73]	47°	51°												
34	Tmp	83	5.190	11:36:49.5	11:37:56.9	0	1m07s	+67	47°	51°												
35	Tmp	84	5.702	11:38:15.1	11:39:08.8	0	54s	+54	39°	50°												
36	Tmp	85	5.858	11:38:43.8	11:39:30.3	0	47s	+47	37°	49°												
37	Tmp	88	6.144	11:39:36.7	11:40:19.1	0	42s	+42	39°	49°												
38	Tmp	91	6.398	11:40:25.0	11:41:09.4	0	44s	+44	38°	48°												
39	Tmp	93	7.064	11:41:46.1	11:42:40.8	0	55s	+55	43°	48°												
40	Tmp	96	7.692	11:43:19.5	11:44:04.4	0	45s	+45	42°	48°												
41	Tmp	103	8.434	11:45:19.7	11:46:01.6	0	42s	+42	43°	48°												
42	Tmp	111	9.126	11:47:54.3	11:48:26.4	0	32s	+32	41°	47°												
43	Tmp	112	9.264	11:48:13.9	11:49:00.0	0	46s	+46	46°	47°												
44	Tmp	118	0.839	12:42:52.0	12:43:49.3	0	57s	+57	52°	47°												
45	Tmp	120	1.694	12:44:29.9	12:45:25.2	0	55s	+55	52°	46°												
46	Tmp	122	1.963	12:45:02.9	12:45:58.3	0	55s	+55	52°	46°												
47	Tmp	128	2.652	12:47:35.2	12:48:27.6	0	52s	+52	47°	46°												
48	Tmp	129	2.965	12:48:09.5	12:49:02.1	0	53s	+53	47°	46°												
49	Tmp	132	3.477	12:49:12.5	12:50:03.6	0	51s	+51	46°	46°												
50	Tmp	134	3.736	12:49:43.8	12:50:35.5	0	52s	+52	46°	45°												
51	Tmp	136	3.965	12:50:17.3	12:51:11.2	0	54s	+54	47°	46°												
52	Tmp	137	4.163	12:50:44.9	12:51:35.3	0	50s	+50	47°	45°												

Num **74** Pen **0** PCZ **0** Total PP **3537** Col. Final **45°**





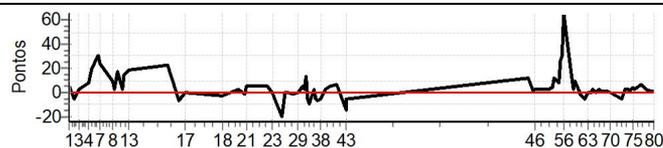
SALVADOR - BA - Mitsubishi MotorSports 2023

Performance Individual

PC	Tp	Trc	DistPC	Ideal	Passagem	Pen	Erro	Pontos	NoPC	AtePC
N u m	75	75 / Adalberto Alves Clementino / Mateus Silva de Sousa								
		Cat / NL / Largada		LIGHT / 75 / 09:45:00						
		Salvador-BA				L200 TRITON OUTDOOR GLX 2.4 D 4				
PC	Tp	Trc	DistPC	Ideal	Passagem	Pen	Erro	Pontos	NoPC	AtePC
1	Tmp	2	0.217	10:25:28.9	10:25:34.3	0	5s	+5	29°	23°
2	Tmp	5	0.963	10:27:02.2	10:26:56.4	0	6s	-6	38°	38°
3	Tmp	7	1.734	10:28:31.6	10:28:34.3	0	3s	+3	27°	34°
4	Tmp	12	2.764	10:31:10.8	10:31:18.9	0	8s	+8	33°	32°
5	Tmp	14	3.244	10:32:20.3	10:32:40.6	0	20s	[+20]	36°	29°
6	Tmp	16	3.966	10:34:05.0	10:34:36.0	0	31s	[+31]	38°	34°
7	Tmp	18	4.281	10:34:53.5	10:35:17.1	0	24s	[+24]	37°	34°
8	Tmp	21	0.235	10:38:43.1	10:38:51.8	0	9s	+9	34°	33°
9	Tmp	21	0.582	10:39:17.8	10:39:19.6	0	2s	+2	26°	31°
10	Tmp	25	1.107	10:40:12.7	10:40:29.9	0	17s	+17	44°	32°
11	Tmp	28	1.842	10:41:43.1	10:41:45.7	0	3s	+3	31°	32°
12	Tmp	30	2.073	10:42:14.6	10:42:29.0	0	14s	+14	43°	34°
13	Tmp	34	2.567	10:43:24.4	10:43:42.5	0	18s	+18	44°	34°
14	Tmp	38	0.156	10:55:23.0	10:55:44.7	0	22s	[+22]	46°	35°
15	Tmp	38	0.786	10:56:38.6	10:56:48.7	0	10s	+10	38°	35°
16	Tmp	41	1.717	10:58:39.1	10:58:32.4	0	7s	-7	37°	35°
17	Tmp	43	2.587	11:00:25.2	11:00:25.6	0	0s	0	5°	35°
18	Tmp	45	0.304	11:11:32.8	11:11:30.0	0	3s	-3	30°	35°
19	Tmp	50	1.496	11:16:45.2	11:16:48.4	0	3s	+3	16°	35°
20	Tmp	52	1.919	11:18:15.3	11:18:14.8	0	1s	-1	10°	33°
21	Tmp	53	2.144	11:18:47.0	11:18:52.0	0	5s	+5	27°	32°
22	Tmp	57	0.541	11:25:20.1	11:25:25.4	0	5s	+5	30°	30°
23	Tmp	59	1.174	11:26:39.3	11:26:39.0	0	0s	0	5°	29°
24	Tmp	65	2.453	11:29:53.2	11:29:32.8	0	20s	-20	51°	29°
25	Tmp	66	2.685	11:30:31.0	11:30:31.3	0	0s	0	3°	29°
26	Tmp	69	3.056	11:31:37.6	11:31:37.4	0	0s	0	5°	29°
27	Tmp	71	3.495	11:33:06.8	11:33:05.6	0	1s	-1	8°	28°
28	Tmp	73	3.987	11:34:23.3	11:34:23.5	0	0s	0	2°	28°
29	Tmp	74	4.168	11:34:45.1	11:34:45.0	0	0s	0	3°	27°
30	Tmp	77	4.548	11:35:58.7	11:36:04.0	0	5s	+5	26°	24°
31	Tmp	79	4.708	11:36:18.9	11:36:21.3	0	2s	+2	10°	24°
32	Tmp	81	4.896	11:36:56.4	11:37:09.2	0	13s	+13	22°	24°
33	Tmp	83	5.053	11:37:29.0	11:37:24.0	0	5s	-5	16°	23°
34	Tmp	83	5.190	11:37:49.5	11:37:40.8	0	9s	-9	21°	22°
35	Tmp	84	5.702	11:39:15.1	11:39:18.0	0	3s	+3	14°	21°
36	Tmp	85	5.858	11:39:43.8	11:39:38.0	0	6s	-6	21°	20°
37	Tmp	88	6.144	11:40:36.7	11:40:29.6	0	7s	-7	27°	20°
38	Tmp	91	6.398	11:41:25.0	11:41:19.5	0	6s	-6	24°	20°
39	Tmp	93	7.064	11:42:46.1	11:42:48.9	0	3s	+3	26°	21°
40	Tmp	96	7.692	11:44:19.5	11:44:24.4	0	5s	+5	26°	21°
41	Tmp	103	8.434	11:46:19.7	11:46:25.7	0	6s	+6	26°	21°
42	Tmp	111	9.126	11:48:54.3	11:48:39.0	0	15s	-15	31°	21°
43	Tmp	112	9.264	11:49:13.9	11:49:07.7	0	6s	-6	24°	21°
44	Tmp	118	0.839	12:43:52.0	12:44:03.5	0	12s	+12	41°	21°
45	Tmp	120	1.694	12:45:29.9	12:45:31.0	0	1s	+1	8°	21°
46	Tmp	122	1.963	12:46:02.9	12:46:05.6	0	3s	+3	23°	21°
47	Tmp	128	2.652	12:48:35.2	12:48:38.0	0	3s	+3	14°	21°
48	Tmp	129	2.965	12:49:09.5	12:49:11.5	0	2s	+2	15°	21°
49	Tmp	132	3.477	12:50:12.5	12:50:15.6	0	3s	+3	18°	21°
50	Tmp	134	3.736	12:50:43.8	12:50:48.1	0	4s	+4	20°	20°
51	Tmp	136	3.965	12:51:17.3	12:51:21.7	0	4s	+4	20°	20°
52	Tmp	137	4.163	12:51:44.9	12:51:56.9	0	12s	+12	34°	20°

PC	Tp	Trc	DistPC	Ideal	Passagem	Pen	Erro	Pontos	NoPC	AtePC
53	Tmp	142	4.786	12:53:23.4	12:53:31.6	0	8s	+8	29°	20°
54	Tmp	142	5.053	12:53:55.4	12:54:21.6	0	26s	[+26]	40°	20°
55	Tmp	143	5.309	12:54:28.0	12:54:58.3	0	30s	[+30]	39°	20°
56	Tmp	143	5.545	12:54:59.5	12:56:04.7	0	1m05s	[+65]	50°	20°
57	Tmp	146	0.116	12:56:33.9	12:56:57.3	0	23s	[+23]	40°	20°
58	Tmp	147	0.619	12:57:35.6	12:57:37.6	0	2s	+2	25°	20°
59	Tmp	150	0.854	12:58:02.6	12:58:11.5	0	9s	+9	42°	21°
60	Tmp	155	1.579	12:59:30.2	12:59:30.6	0	0s	0	5°	20°
61	Tmp	157	1.766	12:59:51.8	12:59:50.6	0	1s	-1	13°	20°
62	Tmp	159	2.216	13:00:54.8	13:00:49.7	0	5s	-5	32°	20°
63	Tmp	161	2.906	13:02:17.5	13:02:17.8	0	0s	0	10°	20°
64	Tmp	163	3.209	13:02:54.6	13:02:54.2	0	0s	0	3°	20°
65	Tmp	165	3.658	13:03:45.0	13:03:47.4	0	2s	+2	18°	20°
66	Tmp	165	4.098	13:04:25.7	13:04:26.1	0	0s	0	7°	20°
67	Tmp	169	4.753	13:05:43.2	13:05:46.5	0	3s	+3	29°	20°
68	Tmp	170	4.982	13:06:04.4	13:06:05.5	0	1s	+1	9°	20°
69	Tmp	175	6.038	13:08:01.2	13:08:02.2	0	1s	+1	14°	20°
70	Tmp	175	6.412	13:08:42.0	13:08:41.7	0	0s	0	3°	19°
71	Tmp	182	0.487	13:12:19.5	13:12:13.7	0	6s	-6	32°	20°
72	Tmp	185	0.853	13:13:17.9	13:13:20.7	0	3s	+3	15°	20°
73	Tmp	187	1.242	13:14:13.6	13:14:16.8	0	3s	+3	13°	20°
74	Tmp	189	1.515	13:14:55.8	13:14:57.2	0	1s	+1	10°	20°
75	Tmp	190	1.841	13:15:41.2	13:15:45.5	0	4s	+4	33°	20°
76	Tmp	192	2.080	13:16:19.1	13:16:21.5	0	2s	+2	16°	19°
77	Tmp	196	2.663	13:17:55.8	13:18:02.6	0	7s	+7	25°	18°
78	Tmp	199	3.567	13:19:38.9	13:19:41.9	0	3s	+3	14°	18°
79	Tmp	200	4.453	13:21:00.1	13:21:01.3	0	1s	+1	9°	18°
80	Tmp	203	4.998	13:22:01.1	13:22:02.4	0	1s	+1	11°	18°

Num 75 Pen 0 PCZ 11 Total PP 338 Col. Final 18°





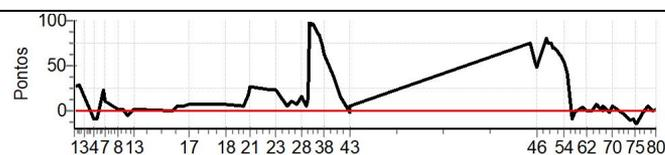
SALVADOR - BA - Mitsubishi MotorSports 2023

Performance Individual

PC	Tp	Trc	DistPC	Ideal	Passagem	Pen	Erro	Pontos	NoPC	AtePC
N u m	76	76 / Vitor Emanuel Santos Caldas / Neide Caldas								
		Cat / NL / Largada		LIGHT / 76 / 09:46:00						
		Salvador-BA				L200 TRITON 3.2 DIESEL AT				
PC	Tp	Trc	DistPC	Ideal	Passagem	Pen	Erro	Pontos	NoPC	AtePC
1	Tmp	2	0.217	10:26:28.9	10:26:54.6	0	26s	+26	59°	51°
2	Tmp	5	0.963	10:28:02.2	10:28:30.3	0	28s	+28	56°	50°
3	Tmp	7	1.734	10:29:31.6	10:29:47.5	0	16s	+16	48°	55°
4	Tmp	12	2.764	10:32:10.8	10:32:01.1	0	10s	-10	34°	49°
5	Tmp	14	3.244	10:33:20.3	10:33:10.6	0	10s	-10	31°	40°
6	Tmp	16	3.966	10:35:05.0	10:35:26.9	0	22s	+22	37°	38°
7	Tmp	18	4.281	10:35:53.5	10:36:03.6	0	10s	+10	33°	36°
8	Tmp	21	0.235	10:39:43.1	10:39:44.3	0	1s	+1	8°	34°
9	Tmp	21	0.582	10:40:17.8	10:40:19.8	0	2s	+2	25°	34°
10	Tmp	25	1.107	10:41:12.7	10:41:15.0	0	2s	+2	25°	33°
11	Tmp	28	1.842	10:42:43.1	10:42:37.3	0	6s	-6	37°	33°
12	Tmp	30	2.073	10:43:14.6	10:43:10.4	0	4s	-4	29°	32°
13	Tmp	34	2.567	10:44:24.4	10:44:26.8	0	2s	+2	22°	32°
14	Tmp	38	0.156	10:56:23.0	10:56:23.2	0	0s	0	4°	32°
15	Tmp	38	0.786	10:57:38.6	10:57:42.4	0	4s	+4	26°	31°
16	Tmp	41	1.717	10:59:39.1	10:59:43.0	0	4s	+4	29°	29°
17	Tmp	43	2.587	11:01:25.2	11:01:32.2	0	7s	+7	35°	29°
18	Tmp	45	0.304	11:12:32.8	11:12:38.8	0	6s	+6	38°	29°
19	Tmp	50	1.496	11:17:45.2	11:17:49.2	0	4s	+4	21°	28°
20	Tmp	52	1.919	11:19:15.3	11:19:33.7	0	18s	+18	43°	27°
21	Tmp	53	2.144	11:19:47.0	11:20:14.3	0	27s	+27	48°	30°
22	Tmp	57	0.541	11:26:20.1	11:26:42.5	0	22s	+22	50°	33°
23	Tmp	59	1.174	11:27:39.3	11:28:01.4	0	22s	+22	47°	33°
24	Tmp	65	2.453	11:30:53.2	11:30:57.4	0	4s	+4	27°	33°
25	Tmp	66	2.685	11:31:31.0	11:31:37.0	0	6s	+6	42°	33°
26	Tmp	69	3.056	11:32:37.6	11:32:47.7	0	10s	+10	45°	32°
27	Tmp	71	3.495	11:34:06.8	11:34:13.8	0	7s	+7	36°	31°
28	Tmp	73	3.987	11:35:23.3	11:35:38.0	0	15s	+15	41°	33°
29	Tmp	74	4.168	11:35:45.1	11:35:56.7	0	12s	+12	41°	34°
30	Tmp	77	4.548	11:36:58.7	11:37:03.9	0	5s	+5	25°	32°
31	Tmp	79	4.708	11:37:18.9	11:37:32.9	0	14s	+14	39°	33°
32	Tmp	81	4.896	11:37:56.4	11:39:36.8	0	1m40s	[+100]	52°	32°
33	Tmp	83	5.053	11:38:29.0	11:40:04.1	0	1m35s	[+95]	50°	31°
34	Tmp	83	5.190	11:38:49.5	11:40:25.8	0	1m36s	[+96]	50°	31°
35	Tmp	84	5.702	11:40:15.1	11:41:41.4	0	1m26s	[+86]	44°	31°
36	Tmp	85	5.858	11:40:43.8	11:42:06.4	0	1m23s	[+83]	42°	33°
37	Tmp	88	6.144	11:41:36.7	11:42:48.8	0	1m12s	+72	42°	34°
38	Tmp	91	6.398	11:42:25.0	11:43:26.8	0	1m02s	+62	41°	35°
39	Tmp	93	7.064	11:43:46.1	11:44:35.3	0	49s	+49	41°	35°
40	Tmp	96	7.692	11:45:19.5	11:45:56.1	0	37s	+37	40°	35°
41	Tmp	103	8.434	11:47:19.7	11:47:35.9	0	16s	+16	34°	34°
42	Tmp	111	9.126	11:49:54.3	11:49:52.8	0	2s	-2	12°	33°
43	Tmp	112	9.264	11:50:13.9	11:50:17.6	0	4s	+4	18°	33°
44	Tmp	118	0.839	12:44:52.0	12:46:07.2	0	1m15s	[+75]	56°	35°
45	Tmp	120	1.694	12:46:29.9	12:47:22.7	0	53s	+53	51°	37°
46	Tmp	122	1.963	12:47:02.9	12:47:50.8	0	48s	+48	51°	37°
47	Tmp	128	2.652	12:49:35.2	12:50:55.3	0	1m20s	[+80]	53°	37°
48	Tmp	129	2.965	12:50:09.5	12:51:24.4	0	1m15s	[+75]	52°	37°
49	Tmp	132	3.477	12:51:12.5	12:52:26.4	0	1m14s	+74	55°	37°
50	Tmp	134	3.736	12:51:43.8	12:52:53.2	0	1m09s	+69	51°	38°
51	Tmp	136	3.965	12:52:17.3	12:53:26.5	0	1m09s	+69	50°	38°
52	Tmp	137	4.163	12:52:44.9	12:53:52.4	0	1m08s	+68	50°	38°

PC	Tp	Trc	DistPC	Ideal	Passagem	Pen	Erro	Pontos	NoPC	AtePC
53	Tmp	142	4.786	12:54:23.4	12:55:23.8	0	1m00s	+60	49°	38°
54	Tmp	142	5.053	12:54:55.4	12:55:49.4	0	54s	+54	47°	37°
55	Tmp	143	5.309	12:55:28.0	12:56:14.8	0	47s	+47	46°	36°
56	Tmp	143	5.545	12:55:59.5	12:56:40.3	0	41s	+41	41°	35°
57	Tmp	146	0.116	12:57:33.9	12:57:25.0	0	9s	-9	35°	35°
58	Tmp	147	0.619	12:58:35.6	12:58:34.2	0	1s	-1	13°	35°
59	Tmp	150	0.854	12:59:02.6	12:59:03.0	0	0s	0	4°	35°
60	Tmp	155	1.579	13:00:30.2	13:00:33.3	0	3s	+3	25°	35°
61	Tmp	157	1.766	13:00:51.8	13:00:54.6	0	3s	+3	25°	35°
62	Tmp	159	2.216	13:01:54.8	13:01:53.4	0	1s	-1	12°	35°
63	Tmp	161	2.906	13:03:17.5	13:03:17.8	0	0s	0	9°	35°
64	Tmp	163	3.209	13:03:54.6	13:03:56.5	0	2s	+2	22°	35°
65	Tmp	165	3.658	13:04:45.0	13:04:51.0	0	6s	+6	35°	35°
66	Tmp	165	4.098	13:05:25.7	13:05:29.2	0	4s	+4	29°	35°
67	Tmp	169	4.753	13:06:43.2	13:06:42.7	0	1s	-1	17°	35°
68	Tmp	170	4.982	13:07:04.4	13:07:09.1	0	5s	+5	33°	35°
69	Tmp	175	6.038	13:09:01.2	13:08:59.0	0	2s	-2	26°	33°
70	Tmp	175	6.412	13:09:42.0	13:09:47.3	0	5s	+5	35°	33°
71	Tmp	182	0.487	13:13:19.5	13:13:15.9	0	4s	-4	23°	33°
72	Tmp	185	0.853	13:14:17.9	13:14:10.1	0	8s	-8	36°	33°
73	Tmp	187	1.242	13:15:13.6	13:15:02.7	0	11s	-11	44°	33°
74	Tmp	189	1.515	13:15:55.8	13:15:45.4	0	10s	-10	45°	33°
75	Tmp	190	1.841	13:16:41.2	13:16:26.8	0	14s	-14	46°	33°
76	Tmp	192	2.080	13:17:19.1	13:17:03.7	0	15s	-15	46°	33°
77	Tmp	196	2.663	13:18:55.8	13:18:52.8	0	3s	-3	16°	33°
78	Tmp	199	3.567	13:20:38.9	13:20:44.0	0	5s	+5	22°	33°
79	Tmp	200	4.453	13:22:00.1	13:22:00.4	0	0s	0	2°	33°
80	Tmp	203	4.998	13:23:01.1	13:23:03.0	0	2s	+2	19°	32°

Num **76** Pen **0** PCZ **4** Total PP **1265** Col. Final **32°**





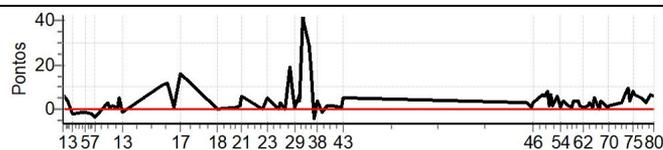
SALVADOR - BA - Mitsubishi MotorSports 2023

Performance Individual

PC	Tp	Trc	DistPC	Ideal	Passagem	Pen	Erro	Pontos	NoPC	AtePC
N u m	77	77 / Andre Luiz Paiva Vidal / Danilo Ferraz Sales								
		Cat / NL / Largada		LIGHT / 77 / 09:47:00						
		Salvador-BA				PAJERO DAKAR 3.2L D A/T MID				
PC	Tp	Trc	DistPC	Ideal	Passagem	Pen	Erro	Pontos	NoPC	AtePC
1	Tmp	2	0.217	10:27:28.9	10:27:35.4	0	7s	+7	37°	30°
2	Tmp	5	0.963	10:29:02.2	10:29:06.6	0	4s	+4	32°	33°
3	Tmp	7	1.734	10:30:31.6	10:30:30.0	0	2s	-2	22°	26°
4	Tmp	12	2.764	10:33:10.8	10:33:10.1	0	1s	-1	11°	20°
5	Tmp	14	3.244	10:34:20.3	10:34:19.3	0	1s	-1	11°	18°
6	Tmp	16	3.966	10:36:05.0	10:36:03.1	0	2s	-2	17°	16°
7	Tmp	18	4.281	10:36:53.5	10:36:50.4	0	3s	-3	20°	17°
8	Tmp	21	0.235	10:40:43.1	10:40:45.8	0	3s	+3	18°	16°
9	Tmp	21	0.582	10:41:17.8	10:41:18.6	0	1s	+1	18°	15°
10	Tmp	25	1.107	10:42:12.7	10:42:14.8	0	2s	+2	24°	15°
11	Tmp	28	1.842	10:43:43.1	10:43:44.3	0	1s	+1	10°	15°
12	Tmp	30	2.073	10:44:14.6	10:44:19.6	0	5s	+5	30°	17°
13	Tmp	34	2.567	10:45:24.4	10:45:23.4	0	1s	-1	11°	16°
14	Tmp	38	0.156	10:57:23.0	10:57:34.0	0	11s	+11	36°	17°
15	Tmp	38	0.786	10:58:38.6	10:58:50.1	0	12s	[+12]	43°	17°
16	Tmp	41	1.717	11:00:39.1	11:00:40.2	0	1s	+1	17°	17°
17	Tmp	43	2.587	11:02:25.2	11:02:41.6	0	16s	[+16]	44°	18°
18	Tmp	45	0.304	11:13:32.8	11:13:32.7	0	0s	0	4°	18°
19	Tmp	50	1.496	11:18:45.2	11:18:46.0	0	1s	+1	6°	16°
20	Tmp	52	1.919	11:20:15.3	11:20:17.7	0	2s	+2	17°	15°
21	Tmp	53	2.144	11:20:47.0	11:20:53.4	0	6s	+6	30°	15°
22	Tmp	57	0.541	11:27:20.1	11:27:20.5	0	0s	0	6°	15°
23	Tmp	59	1.174	11:28:39.3	11:28:44.5	0	5s	+5	35°	16°
24	Tmp	65	2.453	11:31:53.2	11:31:52.9	0	0s	0	3°	15°
25	Tmp	66	2.685	11:32:31.0	11:32:33.8	0	3s	+3	31°	15°
26	Tmp	69	3.056	11:33:37.6	11:33:38.0	0	0s	0	4°	14°
27	Tmp	71	3.495	11:35:06.8	11:35:26.1	0	19s	[+19]	45°	16°
28	Tmp	73	3.987	11:36:23.3	11:36:29.5	0	6s	+6	28°	18°
29	Tmp	74	4.168	11:36:45.1	11:36:46.0	0	1s	+1	12°	16°
30	Tmp	77	4.548	11:37:58.7	11:38:05.4	0	7s	+7	33°	15°
31	Tmp	79	4.708	11:38:18.9	11:38:23.1	0	4s	+4	19°	16°
32	Tmp	81	4.896	11:38:56.4	11:39:38.8	0	42s	[+42]	40°	16°
33	Tmp	83	5.053	11:39:29.0	11:40:05.9	0	37s	[+37]	39°	17°
34	Tmp	83	5.190	11:39:49.5	11:40:27.5	0	38s	[+38]	39°	18°
35	Tmp	84	5.702	11:41:15.1	11:41:42.6	0	28s	[+28]	34°	18°
36	Tmp	85	5.858	11:41:43.8	11:42:03.2	0	19s	[+19]	32°	18°
37	Tmp	88	6.144	11:42:36.7	11:42:33.2	0	4s	-4	21°	17°
38	Tmp	91	6.398	11:43:25.0	11:43:29.0	0	4s	+4	19°	17°
39	Tmp	93	7.064	11:44:46.1	11:44:45.2	0	1s	-1	12°	17°
40	Tmp	96	7.692	11:46:19.5	11:46:21.3	0	2s	+2	19°	16°
41	Tmp	103	8.434	11:48:19.7	11:48:21.5	0	2s	+2	13°	16°
42	Tmp	111	9.126	11:50:54.3	11:50:55.4	0	1s	+1	6°	16°
43	Tmp	112	9.264	11:51:13.9	11:51:19.1	0	5s	+5	22°	16°
44	Tmp	118	0.839	12:45:52.0	12:45:55.2	0	3s	+3	19°	15°
45	Tmp	120	1.694	12:47:29.9	12:47:31.3	0	1s	+1	7°	15°
46	Tmp	122	1.963	12:48:02.9	12:48:05.7	0	3s	+3	22°	15°
47	Tmp	128	2.652	12:50:35.2	12:50:41.9	0	7s	+7	25°	15°
48	Tmp	129	2.965	12:51:09.5	12:51:15.4	0	6s	+6	25°	15°
49	Tmp	132	3.477	12:52:12.5	12:52:20.9	0	8s	+8	32°	14°
50	Tmp	134	3.736	12:52:43.8	12:52:46.2	0	2s	+2	14°	14°
51	Tmp	136	3.965	12:53:17.3	12:53:24.2	0	7s	+7	27°	14°
52	Tmp	137	4.163	12:53:44.9	12:53:47.0	0	2s	+2	8°	14°

PC	Tp	Trc	DistPC	Ideal	Passagem	Pen	Erro	Pontos	NoPC	AtePC
53	Tmp	142	4.786	12:55:23.4	12:55:29.2	0	6s	+6	27°	14°
54	Tmp	142	5.053	12:55:55.4	12:55:56.5	0	1s	+1	12°	14°
55	Tmp	143	5.309	12:56:28.0	12:56:30.8	0	3s	+3	21°	14°
56	Tmp	143	5.545	12:56:59.5	12:57:03.1	0	4s	+4	22°	14°
57	Tmp	146	0.116	12:58:33.9	12:58:36.2	0	2s	+2	10°	14°
58	Tmp	147	0.619	12:59:35.6	12:59:37.0	0	1s	+1	12°	14°
59	Tmp	150	0.854	13:00:02.6	13:00:06.5	0	4s	+4	29°	14°
60	Tmp	155	1.579	13:01:30.2	13:01:34.3	0	4s	+4	29°	14°
61	Tmp	157	1.766	13:01:51.8	13:01:53.9	0	2s	+2	18°	14°
62	Tmp	159	2.216	13:02:54.8	13:02:55.6	0	1s	+1	11°	14°
63	Tmp	161	2.906	13:04:17.5	13:04:19.8	0	2s	+2	24°	14°
64	Tmp	163	3.209	13:04:54.6	13:04:57.9	0	3s	+3	31°	14°
65	Tmp	165	3.658	13:05:45.0	13:05:46.0	0	1s	+1	11°	14°
66	Tmp	165	4.098	13:06:25.7	13:06:30.6	0	5s	+5	33°	14°
67	Tmp	169	4.753	13:07:43.2	13:07:43.4	0	0s	0	4°	14°
68	Tmp	170	4.982	13:08:04.4	13:08:08.8	0	4s	+4	27°	14°
69	Tmp	175	6.038	13:10:01.2	13:10:01.9	0	1s	+1	13°	14°
70	Tmp	175	6.412	13:10:42.0	13:10:43.7	0	2s	+2	21°	14°
71	Tmp	182	0.487	13:14:19.5	13:14:22.7	0	3s	+3	15°	14°
72	Tmp	185	0.853	13:15:17.9	13:15:24.8	0	7s	+7	34°	14°
73	Tmp	187	1.242	13:16:13.6	13:16:23.6	0	10s	+10	39°	14°
74	Tmp	189	1.515	13:16:55.8	13:16:59.9	0	4s	+4	34°	14°
75	Tmp	190	1.841	13:17:41.2	13:17:49.4	0	8s	+8	43°	14°
76	Tmp	192	2.080	13:18:19.1	13:18:26.3	0	7s	+7	39°	14°
77	Tmp	196	2.663	13:19:55.8	13:20:01.0	0	5s	+5	21°	14°
78	Tmp	199	3.567	13:21:38.9	13:21:42.1	0	3s	+3	13°	14°
79	Tmp	200	4.453	13:23:00.1	13:23:07.5	0	7s	+7	36°	14°
80	Tmp	203	4.998	13:24:01.1	13:24:07.3	0	6s	+6	34°	14°

Num	77	Pen	0	PCZ	5	Total PP	244	Col. Final	14°
-----	----	-----	---	-----	---	----------	-----	------------	-----





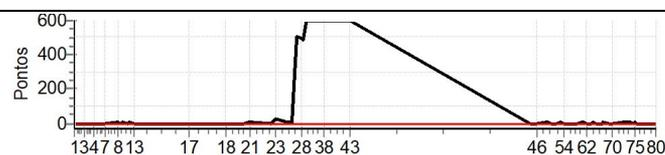
SALVADOR - BA - Mitsubishi MotorSports 2023

Performance Individual

PC	Tp	Trc	DistPC	Ideal	Passagem	Pen	Erro	Pontos	NoPC	AtePC
N u m	79	79 / Luiz Meireles Paolino Filho / Elisio Reis Maciel Junior								
		Cat / NL / Largada		LIGHT / 79 / 09:49:00						
		Salvador-BA				PAJERO 4X4 HPE D 3.2L A/T				
PC	Tp	Trc	DistPC	Ideal	Passagem	Pen	Erro	Pontos	NoPC	AtePC
1	Tmp	2	0.217	10:29:28.9	10:29:29.9	0	1s	+1	8°	6°
2	Tmp	5	0.963	10:31:02.2	10:31:02.3	0	0s	0	4°	3°
3	Tmp	7	1.734	10:32:31.6	10:32:31.3	0	0s	0	7°	2°
4	Tmp	12	2.764	10:35:10.8	10:35:11.2	0	0s	0	3°	1°
5	Tmp	14	3.244	10:36:20.3	10:36:21.3	0	1s	+1	10°	2°
6	Tmp	16	3.966	10:38:05.0	10:38:05.4	0	0s	0	4°	1°
7	Tmp	18	4.281	10:38:53.5	10:38:53.8	0	0s	0	4°	1°
8	Tmp	21	0.235	10:42:43.1	10:42:47.6	0	5s	+5	25°	1°
9	Tmp	21	0.582	10:43:17.8	10:43:18.0	0	0s	0	10°	1°
10	Tmp	25	1.107	10:44:12.7	10:44:15.1	0	2s	+2	23°	2°
11	Tmp	28	1.842	10:45:43.1	10:45:40.7	0	2s	-2	24°	3°
12	Tmp	30	2.073	10:46:14.6	10:46:16.3	0	2s	+2	15°	5°
13	Tmp	34	2.567	10:47:24.4	10:47:22.6	0	2s	-2	21°	4°
14	Tmp	38	0.156	10:59:23.0	10:59:23.8	0	1s	+1	10°	3°
15	Tmp	38	0.786	11:00:38.6	11:00:39.7	0	1s	+1	13°	4°
16	Tmp	41	1.717	11:02:39.1	11:02:38.9	0	0s	0	9°	4°
17	Tmp	43	2.587	11:04:25.2	11:04:25.8	0	1s	+1	9°	3°
18	Tmp	45	0.304	11:15:32.8	11:15:32.5	0	0s	0	3°	3°
19	Tmp	50	1.496	11:20:45.2	11:20:45.3	0	0s	0	2°	2°
20	Tmp	52	1.919	11:22:15.3	11:22:20.6	0	5s	+5	25°	2°
21	Tmp	53	2.144	11:22:47.0	11:22:50.1	0	3s	+3	22°	2°
22	Tmp	57	0.541	11:29:20.1	11:29:20.4	0	0s	0	5°	1°
23	Tmp	59	1.174	11:30:39.3	11:31:01.2	0	22s	+22	46°	3°
24	Tmp	65	2.453	11:33:53.2	11:34:03.9	0	11s	+11	43°	7°
25	Tmp	66	2.685	11:34:31.0	11:34:33.4	0	2s	+2	22°	7°
26	Tmp	69	3.056	11:35:37.6	11:35:44.5	0	7s	+7	40°	7°
27	Tmp	71	3.495	11:37:06.8	11:45:31.3	0	8m25s	+505	68°	9°
28	Tmp	73	3.987	11:38:23.3	11:46:38.4	0	8m15s	+495	68°	11°
29	Tmp	74	4.168	11:38:45.1	11:46:53.2	0	8m08s	+488	67°	15°
30	Tmp	77	4.548	11:39:58.7	11:54:27.5	0	14m29s	[+600]	72°	41°
31	Tmp	79	4.708	11:40:18.9	11:54:41.7	0	14m23s	[+600]	72°	41°
32	Tmp	81	4.896	11:40:56.4	11:58:11.4	0	17m15s	[+600]	70°	50°
33	Tmp	83	5.053	11:41:29.0	11:58:33.5	0	17m05s	[+600]	70°	52°
34	Tmp	83	5.190	11:41:49.5	11:58:52.3	0	17m03s	[+600]	70°	54°
35	Tmp	84	5.702	11:43:15.1	11:59:50.4	0	16m35s	[+600]	67°	56°
36	Tmp	85	5.858	11:43:43.8	12:00:10.5	0	16m27s	[+600]	67°	57°
37	Tmp	88	6.144	11:44:36.7	12:00:45.9	0	16m09s	[+600]	67°	58°
38	Tmp	91	6.398	11:45:25.0	12:01:17.4	0	15m52s	+600	67°	59°
39	Tmp	93	7.064	11:46:46.1	12:02:07.7	0	15m22s	+600	67°	61°
40	Tmp	96	7.692	11:48:19.5	12:03:05.5	0	14m46s	+600	67°	61°
41	Tmp	103	8.434	11:50:19.7	12:04:19.9	0	14m00s	+600	67°	61°
42	Tmp	111	9.126	11:52:54.3	12:06:35.8	0	13m42s	+600	67°	61°
43	Tmp	112	9.264	11:53:13.9	12:06:48.5	0	13m35s	+600	67°	61°
44	Tmp	118	0.839	12:47:52.0	12:47:53.1	0	1s	+1	7°	60°
45	Tmp	120	1.694	12:49:29.9	12:49:29.8	0	0s	0	1°	60°
46	Tmp	122	1.963	12:50:02.9	12:50:02.7	0	0s	0	1°	60°
47	Tmp	128	2.652	12:52:35.2	12:52:37.5	0	2s	+2	8°	60°
48	Tmp	129	2.965	12:53:09.5	12:53:12.9	0	3s	+3	20°	60°
49	Tmp	132	3.477	12:54:12.5	12:54:12.4	0	0s	0	4°	59°
50	Tmp	134	3.736	12:54:43.8	12:54:43.2	0	1s	-1	7°	59°
51	Tmp	136	3.965	12:55:17.3	12:55:17.7	0	0s	0	3°	59°
52	Tmp	137	4.163	12:55:44.9	12:55:41.6	0	3s	-3	16°	59°

PC	Tp	Trc	DistPC	Ideal	Passagem	Pen	Erro	Pontos	NoPC	AtePC
53	Tmp	142	4.786	12:57:23.4	12:57:25.0	0	2s	+2	12°	59°
54	Tmp	142	5.053	12:57:55.4	12:57:55.5	0	0s	0	1°	59°
55	Tmp	143	5.309	12:58:28.0	12:58:26.1	0	2s	-2	16°	58°
56	Tmp	143	5.545	12:58:59.5	12:59:00.8	0	1s	+1	9°	58°
57	Tmp	146	0.116	13:00:33.9	13:00:34.2	0	0s	0	3°	56°
58	Tmp	147	0.619	13:01:35.6	13:01:36.7	0	1s	+1	11°	55°
59	Tmp	150	0.854	13:02:02.6	13:02:03.8	0	1s	+1	16°	54°
60	Tmp	155	1.579	13:03:30.2	13:03:33.2	0	3s	+3	24°	53°
61	Tmp	157	1.766	13:03:51.8	13:03:54.0	0	2s	+2	17°	53°
62	Tmp	159	2.216	13:04:54.8	13:04:52.0	0	3s	-3	23°	53°
63	Tmp	161	2.906	13:06:17.5	13:06:16.4	0	1s	-1	16°	52°
64	Tmp	163	3.209	13:06:54.6	13:06:56.6	0	2s	+2	21°	52°
65	Tmp	165	3.658	13:07:45.0	13:07:46.1	0	1s	+1	10°	52°
66	Tmp	165	4.098	13:08:25.7	13:08:27.1	0	1s	+1	17°	52°
67	Tmp	169	4.753	13:09:43.2	13:09:44.3	0	1s	+1	16°	52°
68	Tmp	170	4.982	13:10:04.4	13:10:06.4	0	2s	+2	19°	52°
69	Tmp	175	6.038	13:12:01.2	13:12:02.6	0	1s	+1	12°	52°
70	Tmp	175	6.412	13:12:42.0	13:12:40.7	0	1s	-1	11°	52°
71	Tmp	182	0.487	13:16:19.5	13:16:22.4	0	3s	+3	14°	52°
72	Tmp	185	0.853	13:17:17.9	13:17:22.9	0	5s	+5	29°	52°
73	Tmp	187	1.242	13:18:13.6	13:18:17.2	0	4s	+4	19°	52°
74	Tmp	189	1.515	13:18:55.8	13:18:53.9	0	2s	-2	21°	52°
75	Tmp	190	1.841	13:19:41.2	13:19:43.1	0	2s	+2	17°	52°
76	Tmp	192	2.080	13:20:19.1	13:20:19.1	0	0s	0	5°	50°
77	Tmp	196	2.663	13:21:55.8	13:21:54.9	0	1s	-1	6°	50°
78	Tmp	199	3.567	13:23:38.9	13:23:39.2	0	0s	0	1°	50°
79	Tmp	200	4.453	13:25:00.1	13:24:58.4	0	2s	-2	19°	50°
80	Tmp	203	4.998	13:26:01.1	13:26:01.0	0	0s	0	4°	50°

Num **79** Pen **0** PCZ **19** Total PP **5210** Col. Final **50°**





SALVADOR - BA - Mitsubishi MotorSports 2023

Performance Individual

PC	Tp	Trc	DistPC	Ideal	Passagem	Pen	Erro	Pontos	NoPC	AtePC	PC	Tp	Trc	DistPC	Ideal	Passagem	Pen	Erro	Pontos	NoPC	AtePC										
N u m	80	80 / Gautama Almeida Carvalho / Marcio Pereira Guedes																													
		Cat / NL / Largada		LIGHT / 80 / 09:50:00																											
		Salvador-BA										PAJERO DAKAR 3.2L D A/T																			
1	Tmp	2	0.217	10:30:28.9	10:30:46.3	0	17s	+17	56°	48°	53	Tmp	142	4.786	12:58:23.4	12:59:37.6	0	1m14s	+74	52°	61°										
2	Tmp	5	0.963	10:32:02.2	10:32:54.6	0	52s	+52	61°	54°	54	Tmp	142	5.053	12:58:55.4	13:00:08.2	0	1m13s	+73	52°	61°										
3	Tmp	7	1.734	10:33:31.6	10:34:35.1	0	1m04s	+64	62°	58°	55	Tmp	143	5.309	12:59:28.0	13:00:38.0	0	1m10s	+70	52°	61°										
4	Tmp	12	2.764	10:36:10.8	10:41:22.0	0	5m11s	+311	66°	58°	56	Tmp	143	5.545	12:59:59.5	13:01:06.9	0	1m07s	+67	51°	61°										
5	Tmp	14	3.244	10:37:20.3	10:42:30.2	0	5m10s	+310	66°	65°	57	Tmp	146	0.116	13:01:33.9	13:01:39.1	0	5s	+5	24°	61°										
6	Tmp	16	3.966	10:39:05.0	10:45:08.3	0	6m03s	+363	65°	66°	58	Tmp	147	0.619	13:02:35.6	13:02:21.2	0	14s	-14	44°	61°										
7	Tmp	18	4.281	10:39:53.5	10:46:14.6	0	6m21s	[+381]	66°	66°	59	Tmp	150	0.854	13:03:02.6	13:02:46.4	0	16s	-16	44°	61°										
8	Tmp	21	0.235	10:43:43.1	10:50:47.0	0	7m04s	[+424]	68°	66°	60	Tmp	155	1.579	13:04:30.2	13:03:56.4	0	34s	-34	49°	61°										
9	Tmp	21	0.582	10:44:17.8	10:51:24.5	0	7m07s	[+427]	68°	66°	61	Tmp	157	1.766	13:04:51.8	13:04:12.6	0	39s	-39	50°	59°										
10	Tmp	25	1.107	10:45:12.7	10:52:23.0	0	7m10s	[+430]	68°	66°	62	Tmp	159	2.216	13:05:54.8	13:05:04.8	0	50s	-50	53°	58°										
11	Tmp	28	1.842	10:46:43.1	10:53:53.5	0	7m10s	[+430]	67°	66°	63	Tmp	161	2.906	13:07:17.5	13:06:18.9	0	59s	-59	53°	57°										
12	Tmp	30	2.073	10:47:14.6	10:54:34.4	0	7m20s	[+440]	67°	66°	64	Tmp	163	3.209	13:07:54.6	13:06:50.8	0	1m04s	-64	53°	57°										
13	Tmp	34	2.567	10:48:24.4	10:55:40.7	0	7m16s	[+436]	67°	67°	65	Tmp	165	3.658	13:08:45.0	13:07:28.5	0	1m17s	-77	55°	57°										
14	Tmp	38	0.156	11:00:23.0	11:06:31.1	0	6m08s	+368	68°	67°	66	Tmp	165	4.098	13:09:25.7	13:08:01.4	0	1m24s	-84	55°	56°										
15	Tmp	38	0.786	11:01:38.6	11:07:40.0	0	6m01s	+361	68°	67°	67	Tmp	169	4.753	13:10:43.2	13:09:19.8	0	1m23s	-83	54°	55°										
16	Tmp	41	1.717	11:03:39.1	11:09:46.3	0	6m07s	+367	68°	67°	68	Tmp	170	4.982	13:11:04.4	13:09:43.0	0	1m21s	-81	53°	55°										
17	Tmp	43	2.587	11:05:25.2	11:11:52.4	0	6m27s	[+387]	68°	67°	69	Tmp	175	6.038	13:13:01.2	13:11:42.1	0	1m19s	-79	54°	56°										
18	Tmp	45	0.304	11:16:32.8	11:19:32.9	0	3m00s	+180	64°	67°	70	Tmp	175	6.412	13:13:42.0	13:12:48.5	0	54s	-54	53°	56°										
19	Tmp	50	1.496	11:21:45.2	11:24:50.8	0	3m06s	+186	65°	67°	71	Tmp	182	0.487	13:17:19.5	13:16:26.0	0	54s	-54	55°	55°										
20	Tmp	52	1.919	11:23:15.3	11:25:52.0	0	2m37s	+157	64°	67°	72	Tmp	185	0.853	13:18:17.9	13:17:27.3	0	51s	-51	54°	55°										
21	Tmp	53	2.144	11:23:47.0	11:26:31.3	0	2m44s	+164	65°	67°	73	Tmp	187	1.242	13:19:13.6	13:18:22.7	0	51s	-51	55°	55°										
22	Tmp	57	0.541	11:30:20.1	11:33:39.5	0	3m19s	+199	62°	67°	74	Tmp	189	1.515	13:19:55.8	13:19:02.3	0	54s	-54	55°	55°										
23	Tmp	59	1.174	11:31:39.3	11:34:43.3	0	3m04s	+184	61°	67°	75	Tmp	190	1.841	13:20:41.2	13:19:47.7	0	54s	-54	54°	55°										
24	Tmp	65	2.453	11:34:53.2	11:37:53.9	0	3m01s	+181	61°	67°	76	Tmp	192	2.080	13:21:19.1	13:20:25.4	0	54s	-54	54°	56°										
25	Tmp	66	2.685	11:35:31.0	11:38:36.0	0	3m05s	+185	61°	67°	77	Tmp	196	2.663	13:22:55.8	13:22:10.5	0	45s	-45	50°	56°										
26	Tmp	69	3.056	11:36:37.6	11:39:46.4	0	3m09s	+189	61°	67°	78	Tmp	199	3.567	13:24:38.9	13:23:53.6	0	45s	-45	48°	56°										
27	Tmp	71	3.495	11:38:06.8	11:41:13.8	0	3m07s	+187	59°	67°	79	Tmp	200	4.453	13:26:00.1	13:25:10.2	0	50s	-50	50°	56°										
28	Tmp	73	3.987	11:39:23.3	11:42:15.9	0	2m53s	+173	59°	67°	80	Tmp	203	4.998	13:27:01.1	13:26:12.3	0	49s	-49	49°	56°										
29	Tmp	74	4.168	11:39:45.1	11:42:33.5	0	2m48s	+168	60°	67°	<table border="1"> <tr> <td>Num</td><td>80</td><td>Pen</td><td>0</td><td>PCZ</td><td>0</td><td>Total PP</td><td>8201</td><td>Col. Final</td><td>56°</td> </tr> </table>											Num	80	Pen	0	PCZ	0	Total PP	8201	Col. Final	56°
Num	80	Pen	0	PCZ	0	Total PP	8201	Col. Final	56°																						
30	Tmp	77	4.548	11:40:58.7	11:43:27.7	0	2m29s	+149	60°	67°																					
31	Tmp	79	4.708	11:41:18.9	11:43:47.0	0	2m28s	+148	60°	67°																					
32	Tmp	81	4.896	11:41:56.4	11:44:38.0	0	2m42s	+162	58°	67°																					
33	Tmp	83	5.053	11:42:29.0	11:45:04.3	0	2m35s	+155	57°	67°																					
34	Tmp	83	5.190	11:42:49.5	11:45:26.4	0	2m37s	+157	57°	67°																					
35	Tmp	84	5.702	11:44:15.1	11:46:24.3	0	2m09s	+129	50°	66°																					
36	Tmp	85	5.858	11:44:43.8	11:47:01.9	0	2m18s	+138	49°	65°																					
37	Tmp	88	6.144	11:45:36.7	11:47:48.5	0	2m12s	+132	50°	64°																					
38	Tmp	91	6.398	11:46:25.0	11:48:25.1	0	2m00s	+120	51°	63°																					
39	Tmp	93	7.064	11:47:46.1	11:49:26.9	0	1m41s	+101	52°	63°																					
40	Tmp	96	7.692	11:49:19.5	11:50:39.2	0	1m20s	+80	51°	63°																					
41	Tmp	103	8.434	11:51:19.7	11:52:24.6	0	1m05s	+65	46°	63°																					
42	Tmp	111	9.126	11:53:54.3	11:54:48.0	0	54s	+54	50°	63°																					
43	Tmp	112	9.264	11:54:13.9	11:55:17.3	0	1m03s	+63	50°	62°																					
44	Tmp	118	0.839	12:48:52.0	12:50:15.0	0	1m23s	+83	57°	62°																					
45	Tmp	120	1.694	12:50:29.9	12:51:34.8	0	1m05s	+65	54°	62°																					
46	Tmp	122	1.963	12:51:02.9	12:52:10.8	0	1m08s	+68	54°	62°																					
47	Tmp	128	2.652	12:53:35.2	12:54:48.0	0	1m13s	+73	52°	61°																					
48	Tmp	129	2.965	12:54:09.5	12:55:20.4	0	1m11s	+71	51°	61°																					
49	Tmp	132	3.477	12:55:12.5	12:56:24.3	0	1m12s	+72	53°	61°																					
50	Tmp	134	3.736	12:55:43.8	12:56:51.7	0	1m08s	+68	50°	61°																					
51	Tmp	136	3.965	12:56:17.3	12:57:35.6	0	1m18s	+78	53°	61°																					
52	Tmp	137	4.163	12:56:44.9	12:57:59.2	0	1m14s	+74	52°	61°																					





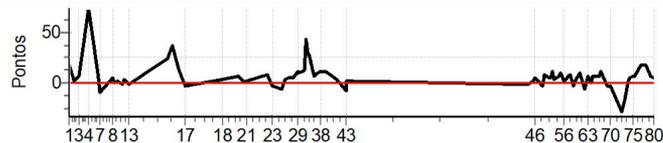
SALVADOR - BA - Mitsubishi MotorSports 2023

Performance Individual

PC	Tp	Trc	DistPC	Ideal	Passagem	Pen	Erro	Pontos	NoPC	AtePC
N u m	81	81 / Glauber Nery de Almeida / Manuela Silva Nery de Almeida								
		Cat / NL / Largada		LIGHT / 81 / 09:51:00						
		Salvador-BA				L200 TRITON SPORT HPE				
PC	Tp	Trc	DistPC	Ideal	Passagem	Pen	Erro	Pontos	NoPC	AtePC
1	Tmp	2	0.217	10:31:28.9	10:31:47.0	0	18s	[+18]	57°	49°
2	Tmp	5	0.963	10:33:02.2	10:33:04.5	0	2s	+2	20°	25°
3	Tmp	7	1.734	10:34:31.6	10:34:37.4	0	6s	+6	34°	33°
4	Tmp	12	2.764	10:37:10.8	10:38:25.1	0	1m14s	[+74]	52°	39°
5	Tmp	14	3.244	10:38:20.3	10:39:12.4	0	52s	[+52]	48°	45°
6	Tmp	16	3.966	10:40:05.0	10:40:12.4	0	7s	+7	29°	39°
7	Tmp	18	4.281	10:40:53.5	10:40:43.3	0	10s	-10	32°	38°
8	Tmp	21	0.235	10:44:43.1	10:44:48.4	0	5s	+5	24°	35°
9	Tmp	21	0.582	10:45:17.8	10:45:17.4	0	0s	0	9°	35°
10	Tmp	25	1.107	10:46:12.7	10:46:14.8	0	2s	+2	22°	34°
11	Tmp	28	1.842	10:47:43.1	10:47:40.9	0	2s	-2	23°	30°
12	Tmp	30	2.073	10:48:14.6	10:48:17.8	0	3s	+3	22°	29°
13	Tmp	34	2.567	10:49:24.4	10:49:22.9	0	2s	-2	20°	29°
14	Tmp	38	0.156	11:01:23.0	11:01:47.2	0	24s	[+24]	49°	31°
15	Tmp	38	0.786	11:02:38.6	11:03:15.5	0	37s	[+37]	51°	33°
16	Tmp	41	1.717	11:04:39.1	11:04:51.7	0	13s	+13	44°	34°
17	Tmp	43	2.587	11:06:25.2	11:06:22.2	0	3s	-3	25°	34°
18	Tmp	45	0.304	11:17:32.8	11:17:36.0	0	3s	+3	29°	34°
19	Tmp	50	1.496	11:22:45.2	11:22:52.4	0	7s	+7	32°	33°
20	Tmp	52	1.919	11:24:15.3	11:24:15.1	0	0s	0	3°	32°
21	Tmp	53	2.144	11:24:47.0	11:24:48.1	0	1s	+1	7°	27°
22	Tmp	57	0.541	11:31:20.1	11:31:28.2	0	8s	+8	34°	28°
23	Tmp	59	1.174	11:32:39.3	11:32:36.1	0	3s	-3	29°	27°
24	Tmp	65	2.453	11:35:53.2	11:35:46.7	0	7s	-7	41°	27°
25	Tmp	66	2.685	11:36:31.0	11:36:33.9	0	3s	+3	30°	27°
26	Tmp	69	3.056	11:37:37.6	11:37:42.7	0	5s	+5	32°	27°
27	Tmp	71	3.495	11:39:06.8	11:39:11.9	0	5s	+5	31°	27°
28	Tmp	73	3.987	11:40:23.3	11:40:35.5	0	12s	+12	37°	27°
29	Tmp	74	4.168	11:40:45.1	11:40:54.5	0	9s	+9	33°	28°
30	Tmp	77	4.548	11:41:58.7	11:42:09.8	0	11s	+11	37°	26°
31	Tmp	79	4.708	11:42:18.9	11:42:32.3	0	13s	+13	38°	25°
32	Tmp	81	4.896	11:42:56.4	11:43:39.7	0	43s	[+43]	41°	25°
33	Tmp	83	5.053	11:43:29.0	11:44:00.3	0	31s	[+31]	37°	26°
34	Tmp	83	5.190	11:43:49.5	11:44:16.5	0	27s	[+27]	36°	28°
35	Tmp	84	5.702	11:45:15.1	11:45:22.1	0	7s	+7	22°	27°
36	Tmp	85	5.858	11:45:43.8	11:45:51.5	0	8s	+8	24°	24°
37	Tmp	88	6.144	11:46:36.7	11:46:45.9	0	9s	+9	30°	24°
38	Tmp	91	6.398	11:47:25.0	11:47:37.0	0	12s	+12	32°	23°
39	Tmp	93	7.064	11:48:46.1	11:48:56.6	0	11s	+11	35°	23°
40	Tmp	96	7.692	11:50:19.5	11:50:27.1	0	8s	+8	33°	23°
41	Tmp	103	8.434	11:52:19.7	11:52:22.4	0	3s	+3	21°	23°
42	Tmp	111	9.126	11:54:54.3	11:54:46.0	0	8s	-8	22°	22°
43	Tmp	112	9.264	11:55:13.9	11:55:14.4	0	1s	+1	5°	22°
44	Tmp	118	0.839	12:49:52.0	12:49:51.5	0	1s	-1	6°	22°
45	Tmp	120	1.694	12:51:29.9	12:51:32.2	0	2s	+2	16°	22°
46	Tmp	122	1.963	12:52:02.9	12:52:07.8	0	5s	+5	30°	22°
47	Tmp	128	2.652	12:54:35.2	12:54:31.4	0	4s	-4	17°	22°
48	Tmp	129	2.965	12:55:09.5	12:55:17.7	0	8s	+8	33°	22°
49	Tmp	132	3.477	12:56:12.5	12:56:16.7	0	4s	+4	20°	22°
50	Tmp	134	3.736	12:56:43.8	12:56:49.1	0	5s	+5	21°	21°
51	Tmp	136	3.965	12:57:17.3	12:57:28.3	0	11s	+11	32°	21°
52	Tmp	137	4.163	12:57:44.9	12:57:47.6	0	3s	+3	15°	21°

PC	Tp	Trc	DistPC	Ideal	Passagem	Pen	Erro	Pontos	NoPC	AtePC
53	Tmp	142	4.786	12:59:23.4	12:59:29.6	0	6s	+6	26°	21°
54	Tmp	142	5.053	12:59:55.4	13:00:05.7	0	10s	+10	31°	21°
55	Tmp	143	5.309	13:00:28.0	13:00:33.9	0	6s	+6	26°	21°
56	Tmp	143	5.545	13:00:59.5	13:01:00.8	0	1s	+1	8°	21°
57	Tmp	146	0.116	13:02:33.9	13:02:42.1	0	8s	+8	32°	21°
58	Tmp	147	0.619	13:03:35.6	13:03:31.3	0	4s	-4	30°	21°
59	Tmp	150	0.854	13:04:02.6	13:04:03.9	0	1s	+1	15°	20°
60	Tmp	155	1.579	13:05:30.2	13:05:40.3	0	10s	+10	38°	21°
61	Tmp	157	1.766	13:05:51.8	13:06:00.7	0	9s	+9	38°	22°
62	Tmp	159	2.216	13:06:54.8	13:06:47.5	0	7s	-7	39°	22°
63	Tmp	161	2.906	13:08:17.5	13:08:24.1	0	7s	+7	39°	22°
64	Tmp	163	3.209	13:08:54.6	13:08:54.7	0	0s	0	2°	22°
65	Tmp	165	3.658	13:09:45.0	13:09:52.0	0	7s	+7	38°	22°
66	Tmp	165	4.098	13:10:25.7	13:10:32.7	0	7s	+7	37°	22°
67	Tmp	169	4.753	13:11:43.2	13:11:48.7	0	6s	+6	35°	22°
68	Tmp	170	4.982	13:12:04.4	13:12:15.7	0	11s	+11	43°	22°
69	Tmp	175	6.038	13:14:01.2	13:13:57.2	0	4s	-4	31°	22°
70	Tmp	175	6.412	13:14:42.0	13:14:38.0	0	4s	-4	31°	22°
71	Tmp	182	0.487	13:18:19.5	13:17:50.3	0	29s	-29	49°	23°
72	Tmp	185	0.853	13:19:17.9	13:19:02.4	0	16s	-16	45°	23°
73	Tmp	187	1.242	13:20:13.6	13:20:14.3	0	1s	+1	5°	23°
74	Tmp	189	1.515	13:20:55.8	13:20:59.5	0	4s	+4	33°	23°
75	Tmp	190	1.841	13:21:41.2	13:21:48.4	0	7s	+7	41°	23°
76	Tmp	192	2.080	13:22:19.1	13:22:25.0	0	6s	+6	37°	23°
77	Tmp	196	2.663	13:23:55.8	13:24:12.6	0	17s	+17	36°	23°
78	Tmp	199	3.567	13:25:38.9	13:25:56.1	0	17s	+17	36°	23°
79	Tmp	200	4.453	13:27:00.1	13:27:06.4	0	6s	+6	34°	23°
80	Tmp	203	4.998	13:28:01.1	13:28:04.9	0	4s	+4	30°	22°

Num	81	Pen	0	PCZ	3	Total PP	467	Col. Final	22°
-----	----	-----	---	-----	---	----------	-----	------------	-----





SALVADOR - BA - Mitsubishi MotorSports 2023

Performance Individual

PC	Tp	Trc	DistPC	Ideal	Passagem	Pen	Erro	Pontos	NoPC	AtePC	PC	Tp	Trc	DistPC	Ideal	Passagem	Pen	Erro	Pontos	NoPC	AtePC										
N u m	83	83 / Leonel Chacon Assuncao Neto / Luciano Correia da Mota Neto																													
		Cat / NL / Largada LIGHT / 83 / 09:53:00																													
		Salvador-BA L200 TRITON SPORT 4X4																													
1	Tmp	2	0.217	10:33:28.9	10:33:26.0	0	3s	-3	18 °	64 °	53	Tmp	142	4.786	13:01:23.4	13:06:42.4	0	5m19s	+319	63 °	63 °										
2	Tmp	5	0.963	10:35:02.2	10:35:06.6	0	4s	+4	31 °	26 °	54	Tmp	142	5.053	13:01:55.4	13:07:08.3	0	5m13s	+313	63 °	63 °										
3	Tmp	7	1.734	10:36:31.6	10:36:29.2	0	2s	-2	21 °	23 °	55	Tmp	143	5.309	13:02:28.0	13:07:32.1	0	5m04s	+304	62 °	63 °										
4	Tmp	12	2.764	10:39:10.8	10:39:14.6	0	4s	+4	27 °	26 °	56	Tmp	143	5.545	13:02:59.5	13:07:53.2	0	4m54s	+294	61 °	64 °										
5	Tmp	14	3.244	10:40:20.3	10:40:24.5	0	4s	+4	19 °	23 °	57	Tmp	146	0.116	13:04:33.9	13:08:40.9	0	4m07s	+247	60 °	64 °										
6	Tmp	16	3.966	10:42:05.0	10:42:03.2	0	2s	-2	16 °	22 °	58	Tmp	147	0.619	13:05:35.6	13:09:16.0	0	3m40s	+220	60 °	64 °										
7	Tmp	18	4.281	10:42:53.5	10:42:48.9	0	5s	-5	27 °	24 °	59	Tmp	150	0.854	13:06:02.6	13:10:05.9	0	4m03s	+243	60 °	64 °										
8	Tmp	21	0.235	10:46:43.1	10:46:44.1	0	1s	+1	7 °	20 °	60	Tmp	155	1.579	13:07:30.2	13:11:34.0	0	4m04s	+244	60 °	64 °										
9	Tmp	21	0.582	10:47:17.8	10:47:16.3	0	2s	-2	24 °	18 °	61	Tmp	157	1.766	13:07:51.8	13:11:54.7	0	4m03s	+243	60 °	64 °										
10	Tmp	25	1.107	10:48:12.7	10:48:13.7	0	1s	+1	14 °	18 °	62	Tmp	159	2.216	13:08:54.8	13:12:58.6	0	4m04s	+244	60 °	64 °										
11	Tmp	28	1.842	10:49:43.1	10:49:39.7	0	3s	-3	30 °	18 °	63	Tmp	161	2.906	13:10:17.5	13:14:20.6	0	4m03s	+243	60 °	64 °										
12	Tmp	30	2.073	10:50:14.6	10:50:16.9	0	2s	+2	14 °	18 °	64	Tmp	163	3.209	13:10:54.6	13:14:57.8	0	4m03s	+243	60 °	64 °										
13	Tmp	34	2.567	10:51:24.4	10:51:19.6	0	5s	-5	34 °	18 °	65	Tmp	165	3.658	13:11:45.0	13:15:47.6	0	4m03s	+243	59 °	64 °										
14	Tmp	38	0.156	11:03:23.0	11:03:26.6	0	4s	+4	28 °	18 °	66	Tmp	165	4.098	13:12:25.7	13:16:29.1	0	4m03s	+243	59 °	64 °										
15	Tmp	38	0.786	11:04:38.6	11:04:52.5	0	14s	+14	46 °	18 °	67	Tmp	169	4.753	13:13:43.2	13:17:45.9	0	4m03s	+243	59 °	64 °										
16	Tmp	41	1.717	11:06:39.1	11:06:53.5	0	14s	+14	45 °	19 °	68	Tmp	170	4.982	13:14:04.4	13:18:07.5	0	4m03s	+243	59 °	64 °										
17	Tmp	43	2.587	11:08:25.2	11:08:36.0	0	11s	+11	40 °	20 °	69	Tmp	175	6.038	13:16:01.2	13:19:34.1	0	3m33s	+213	60 °	64 °										
18	Tmp	45	0.304	11:19:32.8	11:19:31.7	0	1s	-1	10 °	20 °	70	Tmp	175	6.412	13:16:42.0	13:19:58.3	0	3m16s	+196	60 °	63 °										
19	Tmp	50	1.496	11:24:45.2	11:24:34.6	0	11s	-11	38 °	21 °	71	Tmp	182	0.487	13:20:19.5	13:22:38.3	0	2m19s	+139	60 °	63 °										
20	Tmp	52	1.919	11:26:15.3	11:25:50.8	0	25s	-25	48 °	25 °	72	Tmp	185	0.853	13:21:17.9	13:23:20.8	0	2m03s	+123	60 °	63 °										
21	Tmp	53	2.144	11:26:47.0	11:26:29.9	0	17s	-17	42 °	25 °	73	Tmp	187	1.242	13:22:13.6	13:23:59.1	0	1m46s	+106	60 °	63 °										
22	Tmp	57	0.541	11:33:20.1	11:33:24.1	0	4s	+4	28 °	25 °	74	Tmp	189	1.515	13:22:55.8	13:24:27.7	0	1m32s	+92	60 °	63 °										
23	Tmp	59	1.174	11:34:39.3	11:34:40.7	0	1s	+1	22 °	24 °	75	Tmp	190	1.841	13:23:41.2	13:24:58.4	0	1m17s	+77	58 °	63 °										
24	Tmp	65	2.453	11:37:53.2	11:37:51.7	0	2s	-2	17 °	24 °	76	Tmp	192	2.080	13:24:19.1	13:25:24.0	0	1m05s	+65	58 °	62 °										
25	Tmp	66	2.685	11:38:31.0	11:38:33.3	0	2s	+2	21 °	24 °	77	Tmp	196	2.663	13:25:55.8	13:26:32.1	0	36s	+36	46 °	61 °										
26	Tmp	69	3.056	11:39:37.6	11:39:43.2	0	6s	+6	37 °	24 °	78	Tmp	199	3.567	13:27:38.9	13:27:49.7	0	11s	+11	34 °	60 °										
27	Tmp	71	3.495	11:41:06.8	11:55:10.1	0	14m03s	[+600]	72 °	25 °	79	Tmp	200	4.453	13:29:00.1	13:28:58.0	0	2s	-2	18 °	60 °										
28	Tmp	73	3.987	11:42:23.3	11:56:13.5	0	13m50s	[+600]	72 °	26 °	80	Tmp	203	4.998	13:30:01.1	13:30:04.7	0	4s	+4	29 °	60 °										
29	Tmp	74	4.168	11:42:45.1	11:56:27.6	0	13m43s	[+600]	72 °	26 °	<table border="1"> <tr> <td>Num</td><td>83</td><td>Pen</td><td>0</td><td>PCZ</td><td>0</td><td>Total PP</td><td>13166</td><td>Col. Final</td><td>60°</td> </tr> </table>											Num	83	Pen	0	PCZ	0	Total PP	13166	Col. Final	60°
Num	83	Pen	0	PCZ	0	Total PP	13166	Col. Final	60°																						
30	Tmp	77	4.548	11:43:58.7	11:57:22.7	0	13m24s	[+600]	71 °	46 °																					
31	Tmp	79	4.708	11:44:18.9	11:57:39.5	0	13m21s	[+600]	71 °	47 °																					
32	Tmp	81	4.896	11:44:56.4	11:58:30.0	0	13m34s	[+600]	69 °	53 °																					
33	Tmp	83	5.053	11:45:29.0	11:58:46.9	0	13m18s	[+600]	69 °	53 °																					
34	Tmp	83	5.190	11:45:49.5	11:59:01.0	0	13m12s	[+600]	69 °	56 °																					
35	Tmp	84	5.702	11:47:15.1	11:59:57.5	0	12m42s	+600	66 °	57 °																					
36	Tmp	85	5.858	11:47:43.8	12:00:20.2	0	12m36s	+600	66 °	59 °																					
37	Tmp	88	6.144	11:48:36.7	12:01:00.2	0	12m24s	+600	66 °	60 °																					
38	Tmp	91	6.398	11:49:25.0	12:01:31.2	0	12m06s	+600	66 °	61 °																					
39	Tmp	93	7.064	11:50:46.1	12:02:23.0	0	11m37s	+600	66 °	62 °																					
40	Tmp	96	7.692	11:52:19.5	12:03:18.5	0	10m59s	+600	66 °	62 °																					
41	Tmp	103	8.434	11:54:19.7	12:04:25.2	0	10m06s	+600	66 °	62 °																					
42	Tmp	111	9.126	11:56:54.3	12:06:45.4	0	9m51s	+591	63 °	62 °																					
43	Tmp	112	9.264	11:57:13.9	12:07:03.2	0	9m49s	+589	63 °	63 °																					
44	Tmp	118	0.839	12:51:52.0	12:52:11.4	0	19s	+19	45 °	63 °																					
45	Tmp	120	1.694	12:53:29.9	12:53:30.7	0	1s	+1	6 °	61 °																					
46	Tmp	122	1.963	12:54:02.9	12:54:07.3	0	4s	+4	28 °	61 °																					
47	Tmp	128	2.652	12:56:35.2	--:--:--	0		+600	67 °	62 °																					
48	Tmp	129	2.965	12:57:09.5	--:--:--	0		+600	67 °	63 °																					
49	Tmp	132	3.477	12:58:12.5	--:--:--	0		+600	68 °	63 °																					
50	Tmp	134	3.736	12:58:43.8	13:02:04.6	0	3m21s	+201	61 °	63 °																					
51	Tmp	136	3.965	12:59:17.3	13:02:43.3	0	3m26s	+206	60 °	63 °																					
52	Tmp	137	4.163	12:59:44.9	13:03:17.3	0	3m32s	+212	59 °	63 °																					





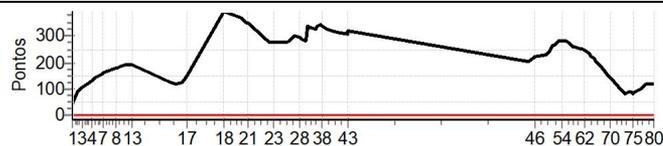
SALVADOR - BA - Mitsubishi MotorSports 2023

Performance Individual

PC	Tp	Trc	DistPC	Ideal	Passagem	Pen	Erro	Pontos	NoPC	AtePC
N u m	84	84 / Edmilson Sales dos Santos / Luzimar Nascimento da Silva								
		Cat / NL / Largada		LIGHT / 84 / 09:54:00						
		Salvador-BA				L200 TRITON SPORT HPE 2.4 D 4X4				
PC	Tp	Trc	DistPC	Ideal	Passagem	Pen	Erro	Pontos	NoPC	AtePC
1	Tmp	2	0.217	10:34:28.9	10:35:11.1	0	42s	+42	62°	53°
2	Tmp	5	0.963	10:36:02.2	10:37:29.4	0	1m27s	+87	67°	62°
3	Tmp	7	1.734	10:37:31.6	10:39:18.1	0	1m47s	+107	66°	62°
4	Tmp	12	2.764	10:40:10.8	10:42:22.2	0	2m11s	+131	60°	65°
5	Tmp	14	3.244	10:41:20.3	10:43:40.1	0	2m20s	+140	61°	63°
6	Tmp	16	3.966	10:43:05.0	10:45:38.7	0	2m34s	+154	62°	63°
7	Tmp	18	4.281	10:43:53.5	10:46:30.5	0	2m37s	+157	63°	63°
8	Tmp	21	0.235	10:47:43.1	10:50:38.8	0	2m56s	+176	63°	63°
9	Tmp	21	0.582	10:48:17.8	10:51:16.7	0	2m59s	+179	63°	64°
10	Tmp	25	1.107	10:49:12.7	10:52:20.1	0	3m07s	+187	63°	63°
11	Tmp	28	1.842	10:50:43.1	10:53:51.5	0	3m08s	+188	62°	63°
12	Tmp	30	2.073	10:51:14.6	10:54:28.0	0	3m13s	+193	62°	62°
13	Tmp	34	2.567	10:52:24.4	10:55:34.7	0	3m10s	+190	62°	62°
14	Tmp	38	0.156	11:04:23.0	11:06:27.7	0	2m05s	+125	62°	62°
15	Tmp	38	0.786	11:05:38.6	11:07:38.0	0	1m59s	+119	62°	62°
16	Tmp	41	1.717	11:07:39.1	11:09:44.2	0	2m05s	+125	61°	61°
17	Tmp	43	2.587	11:09:25.2	11:11:55.5	0	2m30s	+150	62°	61°
18	Tmp	45	0.304	11:20:32.8	11:27:06.6	0	6m34s	[+394]	68°	62°
19	Tmp	50	1.496	11:25:45.2	11:31:52.6	0	6m07s	[+367]	68°	62°
20	Tmp	52	1.919	11:27:15.3	11:33:06.7	0	5m51s	[+351]	68°	62°
21	Tmp	53	2.144	11:27:47.0	11:33:38.2	0	5m51s	[+351]	68°	63°
22	Tmp	57	0.541	11:34:20.1	11:38:58.5	0	4m38s	+278	65°	65°
23	Tmp	59	1.174	11:35:39.3	11:40:16.7	0	4m37s	+277	64°	65°
24	Tmp	65	2.453	11:38:53.2	11:43:33.6	0	4m40s	+280	63°	65°
25	Tmp	66	2.685	11:39:31.0	11:44:08.8	0	4m38s	+278	63°	65°
26	Tmp	69	3.056	11:40:37.6	11:45:22.5	0	4m45s	+285	64°	65°
27	Tmp	71	3.495	11:42:06.8	11:47:06.2	0	4m59s	+299	62°	66°
28	Tmp	73	3.987	11:43:23.3	11:48:16.4	0	4m53s	+293	62°	66°
29	Tmp	74	4.168	11:43:45.1	11:48:33.0	0	4m48s	+288	61°	66°
30	Tmp	77	4.548	11:44:58.7	11:49:40.0	0	4m41s	+281	61°	66°
31	Tmp	79	4.708	11:45:18.9	11:50:00.6	0	4m42s	+282	61°	65°
32	Tmp	81	4.896	11:45:56.4	11:51:36.2	0	5m40s	[+340]	63°	64°
33	Tmp	83	5.053	11:46:29.0	11:52:00.1	0	5m31s	+331	63°	64°
34	Tmp	83	5.190	11:46:49.5	11:52:23.3	0	5m34s	+334	63°	64°
35	Tmp	84	5.702	11:48:15.1	11:53:43.4	0	5m28s	+328	60°	64°
36	Tmp	85	5.858	11:48:43.8	11:54:21.2	0	5m37s	[+337]	59°	64°
37	Tmp	88	6.144	11:49:36.7	11:55:22.9	0	5m46s	[+346]	60°	65°
38	Tmp	91	6.398	11:50:25.0	11:56:02.6	0	5m38s	[+338]	59°	65°
39	Tmp	93	7.064	11:51:46.1	11:57:10.3	0	5m24s	+324	60°	65°
40	Tmp	96	7.692	11:53:19.5	11:58:41.1	0	5m22s	+322	60°	65°
41	Tmp	103	8.434	11:55:19.7	12:00:33.9	0	5m14s	+314	60°	65°
42	Tmp	111	9.126	11:57:54.3	12:03:04.6	0	5m10s	+310	60°	65°
43	Tmp	112	9.264	11:58:13.9	12:03:32.1	0	5m18s	+318	60°	65°
44	Tmp	118	0.839	12:52:52.0	12:56:13.1	0	3m21s	+201	60°	65°
45	Tmp	120	1.694	12:54:29.9	12:58:03.3	0	3m33s	+213	61°	65°
46	Tmp	122	1.963	12:55:02.9	12:58:45.6	0	3m43s	+223	62°	65°
47	Tmp	128	2.652	12:57:35.2	13:01:21.4	0	3m46s	+226	60°	65°
48	Tmp	129	2.965	12:58:09.5	13:01:56.9	0	3m47s	+227	60°	65°
49	Tmp	132	3.477	12:59:12.5	13:03:15.7	0	4m03s	+243	62°	65°
50	Tmp	134	3.736	12:59:43.8	13:03:58.2	0	4m14s	+254	63°	64°
51	Tmp	136	3.965	13:00:17.3	13:04:40.6	0	4m23s	+263	63°	65°
52	Tmp	137	4.163	13:00:44.9	13:05:12.3	0	4m27s	+267	63°	65°

PC	Tp	Trc	DistPC	Ideal	Passagem	Pen	Erro	Pontos	NoPC	AtePC
53	Tmp	142	4.786	13:02:23.4	13:07:05.5	0	4m42s	+282	60°	65°
54	Tmp	142	5.053	13:02:55.4	13:07:38.9	0	4m44s	+284	60°	65°
55	Tmp	143	5.309	13:03:28.0	13:08:12.8	0	4m45s	+285	60°	65°
56	Tmp	143	5.545	13:03:59.5	13:08:45.2	0	4m46s	+286	60°	65°
57	Tmp	146	0.116	13:05:33.9	13:10:04.8	0	4m31s	+271	62°	65°
58	Tmp	147	0.619	13:06:35.6	13:10:52.8	0	4m17s	+257	61°	65°
59	Tmp	150	0.854	13:07:02.6	13:11:21.5	0	4m19s	+259	61°	65°
60	Tmp	155	1.579	13:08:30.2	13:12:44.6	0	4m14s	+254	61°	65°
61	Tmp	157	1.766	13:08:51.8	13:13:03.0	0	4m11s	+251	61°	65°
62	Tmp	159	2.216	13:09:54.8	13:14:02.2	0	4m07s	+247	61°	65°
63	Tmp	161	2.906	13:11:17.5	13:15:11.9	0	3m54s	+234	59°	65°
64	Tmp	163	3.209	13:11:54.6	13:15:38.6	0	3m44s	+224	59°	65°
65	Tmp	165	3.658	13:12:45.0	13:16:19.0	0	3m34s	+214	58°	65°
66	Tmp	165	4.098	13:13:25.7	13:16:49.1	0	3m23s	+203	58°	65°
67	Tmp	169	4.753	13:14:43.2	13:17:48.2	0	3m05s	+185	58°	65°
68	Tmp	170	4.982	13:15:04.4	13:18:10.8	0	3m06s	+186	58°	65°
69	Tmp	175	6.038	13:17:01.2	13:19:36.3	0	2m35s	+155	58°	65°
70	Tmp	175	6.412	13:17:42.0	13:20:00.9	0	2m19s	+139	57°	65°
71	Tmp	182	0.487	13:21:19.5	13:22:50.9	0	1m31s	+91	57°	65°
72	Tmp	185	0.853	13:22:17.9	13:23:38.2	0	1m20s	+80	58°	65°
73	Tmp	187	1.242	13:23:13.6	13:24:39.4	0	1m26s	+86	58°	65°
74	Tmp	189	1.515	13:23:55.8	13:25:19.9	0	1m24s	+84	59°	64°
75	Tmp	190	1.841	13:24:41.2	13:26:04.3	0	1m23s	+83	60°	64°
76	Tmp	192	2.080	13:25:19.1	13:26:44.0	0	1m25s	+85	60°	64°
77	Tmp	196	2.663	13:26:55.8	13:28:34.8	0	1m39s	+99	58°	64°
78	Tmp	199	3.567	13:28:38.9	13:30:34.2	0	1m55s	+115	58°	64°
79	Tmp	200	4.453	13:30:00.1	13:31:55.3	0	1m55s	+115	58°	63°
80	Tmp	203	4.998	13:31:01.1	13:32:54.9	0	1m54s	+114	57°	62°

Num 84 Pen 0 PCZ 0 Total PP 15157 Col. Final 62°





SALVADOR - BA - Mitsubishi MotorSports 2023

Performance Individual

PC	Tp	Trc	DistPC	Ideal	Passagem	Pen	Erro	Pontos	NoPC	AtePC
N u m	85	85 / Alexandre Martins Matos / Larissa de Brito Oliveira								
		Cat / NL / Largada		LIGHT / 85 / 09:55:00						
		Salvador-BA				PAJERO TR4 FLEX 2.0 4X4 MT 5P				
PC	Tp	Trc	DistPC	Ideal	Passagem	Pen	Erro	Pontos	NoPC	AtePC
1	Tmp	2	0.217	10:35:28.9	10:35:35.0	0	6s	+6	33°	27°
2	Tmp	5	0.963	10:37:02.2	10:37:17.9	0	16s	+16	46°	41°
3	Tmp	7	1.734	10:38:31.6	10:38:31.2	0	0s	0	6°	27°
4	Tmp	12	2.764	10:41:10.8	10:41:17.0	0	6s	+6	28°	30°
5	Tmp	14	3.244	10:42:20.3	10:42:27.3	0	7s	+7	25°	27°
6	Tmp	16	3.966	10:44:05.0	10:45:04.0	0	59s	+59	46°	29°
7	Tmp	18	4.281	10:44:53.5	10:46:59.4	0	2m06s	[+126]	59°	37°
8	Tmp	21	0.235	10:48:43.1	10:49:52.9	0	1m10s	[+70]	55°	41°
9	Tmp	21	0.582	10:49:17.8	10:50:15.7	0	58s	+58	53°	44°
10	Tmp	25	1.107	10:50:12.7	10:50:58.4	0	46s	+46	49°	47°
11	Tmp	28	1.842	10:51:43.1	10:51:59.5	0	16s	+16	43°	46°
12	Tmp	30	2.073	10:52:14.6	10:52:25.7	0	11s	+11	41°	45°
13	Tmp	34	2.567	10:53:24.4	10:53:17.9	0	7s	-7	37°	43°
14	Tmp	38	0.156	11:05:23.0	11:06:46.3	0	1m23s	[+83]	59°	46°
15	Tmp	38	0.786	11:06:38.6	11:07:43.3	0	1m05s	[+65]	59°	47°
16	Tmp	41	1.717	11:08:39.1	11:09:50.2	0	1m11s	[+71]	58°	49°
17	Tmp	43	2.587	11:10:25.2	11:11:50.9	0	1m26s	[+86]	57°	49°
18	Tmp	45	0.304	11:21:32.8	11:21:34.2	0	1s	+1	9°	49°
19	Tmp	50	1.496	11:26:45.2	11:26:49.3	0	4s	+4	20°	49°
20	Tmp	52	1.919	11:28:15.3	11:28:16.8	0	2s	+2	16°	49°
21	Tmp	53	2.144	11:28:47.0	11:28:45.6	0	1s	-1	6°	45°
22	Tmp	57	0.541	11:35:20.1	11:35:23.1	0	3s	+3	25°	45°
23	Tmp	59	1.174	11:36:39.3	11:36:39.1	0	0s	0	4°	45°
24	Tmp	65	2.453	11:39:53.2	11:39:51.0	0	2s	-2	16°	44°
25	Tmp	66	2.685	11:40:31.0	11:40:37.2	0	6s	+6	41°	43°
26	Tmp	69	3.056	11:41:37.6	11:41:40.5	0	3s	+3	24°	43°
27	Tmp	71	3.495	11:43:06.8	11:43:10.0	0	3s	+3	22°	43°
28	Tmp	73	3.987	11:44:23.3	11:44:25.4	0	2s	+2	12°	42°
29	Tmp	74	4.168	11:44:45.1	11:44:46.5	0	1s	+1	11°	41°
30	Tmp	77	4.548	11:45:58.7	11:46:00.4	0	2s	+2	13°	39°
31	Tmp	79	4.708	11:46:18.9	11:46:21.6	0	3s	+3	15°	39°
32	Tmp	81	4.896	11:46:56.4	11:47:02.5	0	6s	+6	15°	38°
33	Tmp	83	5.053	11:47:29.0	11:47:30.9	0	2s	+2	9°	37°
34	Tmp	83	5.190	11:47:49.5	11:47:51.4	0	2s	+2	10°	36°
35	Tmp	84	5.702	11:49:15.1	11:49:24.5	0	9s	+9	24°	35°
36	Tmp	85	5.858	11:49:43.8	11:49:46.2	0	2s	+2	12°	34°
37	Tmp	88	6.144	11:50:36.7	11:50:37.7	0	1s	+1	5°	31°
38	Tmp	91	6.398	11:51:25.0	11:51:24.5	0	1s	-1	6°	31°
39	Tmp	93	7.064	11:52:46.1	11:52:47.4	0	1s	+1	11°	29°
40	Tmp	96	7.692	11:54:19.5	11:54:19.6	0	0s	0	5°	28°
41	Tmp	103	8.434	11:56:19.7	11:56:22.3	0	3s	+3	20°	26°
42	Tmp	111	9.126	11:58:54.3	11:58:52.7	0	2s	-2	11°	26°
43	Tmp	112	9.264	11:59:13.9	11:59:16.0	0	2s	+2	11°	26°
44	Tmp	118	0.839	12:53:52.0	12:53:51.6	0	0s	0	2°	26°
45	Tmp	120	1.694	12:55:29.9	12:55:49.6	0	20s	+20	45°	27°
46	Tmp	122	1.963	12:56:02.9	12:56:10.3	0	7s	+7	34°	27°
47	Tmp	128	2.652	12:58:35.2	12:58:49.5	0	14s	+14	40°	26°
48	Tmp	129	2.965	12:59:09.5	12:59:17.6	0	8s	+8	32°	26°
49	Tmp	132	3.477	13:00:12.5	13:00:19.2	0	7s	+7	28°	25°
50	Tmp	134	3.736	13:00:43.8	13:00:46.0	0	2s	+2	13°	25°
51	Tmp	136	3.965	13:01:17.3	13:01:24.6	0	7s	+7	26°	23°
52	Tmp	137	4.163	13:01:44.9	13:01:44.3	0	1s	-1	4°	22°

PC	Tp	Trc	DistPC	Ideal	Passagem	Pen	Erro	Pontos	NoPC	AtePC
53	Tmp	142	4.786	13:03:23.4	13:03:24.2	0	1s	+1	9°	22°
54	Tmp	142	5.053	13:03:55.4	13:03:54.8	0	1s	-1	11°	22°
55	Tmp	143	5.309	13:04:28.0	13:04:29.0	0	1s	+1	10°	22°
56	Tmp	143	5.545	13:04:59.5	13:05:01.3	0	2s	+2	17°	22°
57	Tmp	146	0.116	13:06:33.9	13:06:34.6	0	1s	+1	6°	22°
58	Tmp	147	0.619	13:07:35.6	13:07:38.0	0	2s	+2	24°	22°
59	Tmp	150	0.854	13:08:02.6	13:08:04.0	0	1s	+1	14°	22°
60	Tmp	155	1.579	13:09:30.2	13:09:31.6	0	1s	+1	12°	22°
61	Tmp	157	1.766	13:09:51.8	13:09:56.1	0	4s	+4	29°	21°
62	Tmp	159	2.216	13:10:54.8	13:10:52.3	0	3s	-3	22°	21°
63	Tmp	161	2.906	13:12:17.5	13:12:18.6	0	1s	+1	15°	21°
64	Tmp	163	3.209	13:12:54.6	13:12:55.6	0	1s	+1	16°	21°
65	Tmp	165	3.658	13:13:45.0	13:13:45.9	0	1s	+1	9°	21°
66	Tmp	165	4.098	13:14:25.7	13:14:26.8	0	1s	+1	16°	21°
67	Tmp	169	4.753	13:15:43.2	13:15:46.3	0	3s	+3	28°	21°
68	Tmp	170	4.982	13:16:04.4	13:16:06.8	0	2s	+2	18°	21°
69	Tmp	175	6.038	13:18:01.2	13:18:02.4	0	1s	+1	11°	21°
70	Tmp	175	6.412	13:18:42.0	13:18:43.7	0	2s	+2	20°	20°
71	Tmp	182	0.487	13:22:19.5	13:22:24.6	0	5s	+5	28°	18°
72	Tmp	185	0.853	13:23:17.9	13:23:22.5	0	5s	+5	28°	18°
73	Tmp	187	1.242	13:24:13.6	13:24:19.0	0	5s	+5	26°	18°
74	Tmp	189	1.515	13:24:55.8	13:24:57.1	0	1s	+1	9°	18°
75	Tmp	190	1.841	13:25:41.2	13:25:44.6	0	3s	+3	27°	18°
76	Tmp	192	2.080	13:26:19.1	13:26:19.2	0	0s	0	4°	18°
77	Tmp	196	2.663	13:27:55.8	13:28:39.5	0	44s	+44	49°	19°
78	Tmp	199	3.567	13:29:38.9	13:30:48.8	0	1m10s	[+70]	55°	22°
79	Tmp	200	4.453	13:31:00.1	13:32:02.5	0	1m02s	[+62]	54°	22°
80	Tmp	203	4.998	13:32:01.1	13:32:43.4	0	42s	+42	48°	24°

Num	85	Pen	0	PCZ	5	Total PP	496	Col. Final	24°
-----	----	-----	---	-----	---	----------	-----	------------	-----





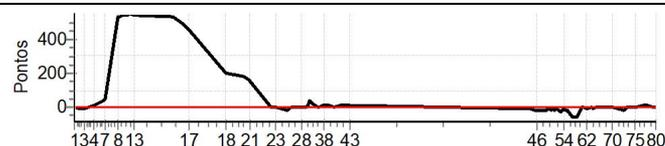
SALVADOR - BA - Mitsubishi MotorSports 2023

Performance Individual

PC	Tp	Trc	DistPC	Ideal	Passagem	Pen	Erro	Pontos	NoPC	AtePC
N u m	86	86 / Alexandre Hinain Mehmeri / Alex Reuter Paiva								
		Cat / NL / Largada		LIGHT / 86 / 09:56:00						
		Salvador-BA				PAJERO TR4 FLEX 2.0 4X4 AT				
PC	Tp	Trc	DistPC	Ideal	Passagem	Pen	Erro	Pontos	NoPC	AtePC
1	Tmp	2	0.217	10:36:28.9	10:36:34.7	0	6s	+6	32°	26°
2	Tmp	5	0.963	10:38:02.2	10:37:57.0	0	5s	-5	35°	35°
3	Tmp	7	1.734	10:39:31.6	10:39:20.2	0	11s	-11	39°	40°
4	Tmp	12	2.764	10:42:10.8	10:42:24.9	0	14s	+14	38°	35°
5	Tmp	14	3.244	10:43:20.3	10:43:41.9	0	22s	+22	37°	35°
6	Tmp	16	3.966	10:45:05.0	10:45:40.4	0	35s	+35	40°	35°
7	Tmp	18	4.281	10:45:53.5	10:46:37.4	0	44s	+44	41°	35°
8	Tmp	21	0.235	10:49:43.1	10:58:32.5	0	8m49s	[+529]	69°	38°
9	Tmp	21	0.582	10:50:17.8	10:59:10.1	0	8m52s	[+532]	69°	61°
10	Tmp	25	1.107	10:51:12.7	11:00:06.9	0	8m54s	[+534]	69°	64°
11	Tmp	28	1.842	10:52:43.1	11:01:45.1	0	9m02s	[+542]	68°	64°
12	Tmp	30	2.073	10:53:14.6	11:02:22.7	0	9m08s	[+548]	68°	64°
13	Tmp	34	2.567	10:54:24.4	11:03:26.7	0	9m02s	[+542]	68°	64°
14	Tmp	38	0.156	11:06:23.0	11:15:10.0	0	8m47s	[+527]	69°	65°
15	Tmp	38	0.786	11:07:38.6	11:16:11.0	0	8m32s	[+512]	69°	66°
16	Tmp	41	1.717	11:09:39.1	11:17:39.0	0	8m00s	+480	69°	66°
17	Tmp	43	2.587	11:11:25.2	11:19:00.9	0	7m36s	+456	69°	66°
18	Tmp	45	0.304	11:22:32.8	11:25:49.2	0	3m16s	+196	65°	66°
19	Tmp	50	1.496	11:27:45.2	11:30:48.5	0	3m03s	+183	64°	66°
20	Tmp	52	1.919	11:29:15.3	11:31:58.3	0	2m43s	+163	65°	66°
21	Tmp	53	2.144	11:29:47.0	11:32:18.0	0	2m31s	+151	63°	66°
22	Tmp	57	0.541	11:36:20.1	11:36:20.0	0	0s	0	4°	66°
23	Tmp	59	1.174	11:37:39.3	11:37:36.6	0	3s	-3	28°	66°
24	Tmp	65	2.453	11:40:53.2	11:40:33.2	0	20s	-20	50°	66°
25	Tmp	66	2.685	11:41:31.0	11:41:27.2	0	4s	-4	36°	66°
26	Tmp	69	3.056	11:42:37.6	11:42:35.2	0	2s	-2	16°	66°
27	Tmp	71	3.495	11:44:06.8	11:44:11.4	0	5s	+5	30°	65°
28	Tmp	73	3.987	11:45:23.3	11:45:23.4	0	0s	0	1°	64°
29	Tmp	74	4.168	11:45:45.1	11:45:47.4	0	2s	+2	18°	63°
30	Tmp	77	4.548	11:46:58.7	11:47:00.7	0	2s	+2	12°	62°
31	Tmp	79	4.708	11:47:18.9	11:47:25.9	0	7s	+7	27°	62°
32	Tmp	81	4.896	11:47:56.4	11:48:36.8	0	40s	+40	39°	61°
33	Tmp	83	5.053	11:48:29.0	11:48:57.9	0	29s	+29	36°	61°
34	Tmp	83	5.190	11:48:49.5	11:49:14.3	0	25s	+25	34°	61°
35	Tmp	84	5.702	11:50:15.1	11:50:19.4	0	4s	+4	18°	61°
36	Tmp	85	5.858	11:50:43.8	11:50:47.3	0	4s	+4	20°	60°
37	Tmp	88	6.144	11:51:36.7	11:51:44.1	0	7s	+7	26°	59°
38	Tmp	91	6.398	11:52:25.0	11:52:31.9	0	7s	+7	25°	58°
39	Tmp	93	7.064	11:53:46.1	11:53:55.3	0	9s	+9	33°	56°
40	Tmp	96	7.692	11:55:19.5	11:55:25.6	0	6s	+6	29°	56°
41	Tmp	103	8.434	11:57:19.7	11:57:28.1	0	8s	+8	30°	56°
42	Tmp	111	9.126	11:59:54.3	12:00:06.0	0	12s	+12	28°	56°
43	Tmp	112	9.264	12:00:13.9	12:00:28.9	0	15s	+15	34°	53°
44	Tmp	118	0.839	12:54:52.0	12:54:39.7	0	12s	-12	40°	53°
45	Tmp	120	1.694	12:56:29.9	12:56:16.7	0	13s	-13	41°	53°
46	Tmp	122	1.963	12:57:02.9	12:56:48.9	0	14s	-14	40°	53°
47	Tmp	128	2.652	12:59:35.2	12:59:22.2	0	13s	-13	37°	52°
48	Tmp	129	2.965	13:00:09.5	12:59:58.2	0	11s	-11	37°	50°
49	Tmp	132	3.477	13:01:12.5	13:00:58.3	0	14s	-14	37°	50°
50	Tmp	134	3.736	13:01:43.8	13:01:32.0	0	12s	-12	34°	50°
51	Tmp	136	3.965	13:02:17.3	13:02:00.7	0	17s	-17	37°	49°
52	Tmp	137	4.163	13:02:44.9	13:02:34.9	0	10s	-10	30°	49°

PC	Tp	Trc	DistPC	Ideal	Passagem	Pen	Erro	Pontos	NoPC	AtePC
53	Tmp	142	4.786	13:04:23.4	13:03:58.8	0	25s	-25	39°	47°
54	Tmp	142	5.053	13:04:55.4	13:04:44.7	0	11s	-11	33°	47°
55	Tmp	143	5.309	13:05:28.0	13:05:14.4	0	14s	-14	32°	47°
56	Tmp	143	5.545	13:05:59.5	13:05:45.9	0	14s	-14	33°	47°
57	Tmp	146	0.116	13:07:33.9	13:06:38.5	0	55s	-55	49°	47°
58	Tmp	147	0.619	13:08:35.6	13:07:42.3	0	53s	-53	52°	46°
59	Tmp	150	0.854	13:09:02.6	13:08:11.1	0	52s	-52	52°	46°
60	Tmp	155	1.579	13:10:30.2	13:10:31.8	0	2s	+2	16°	46°
61	Tmp	157	1.766	13:10:51.8	13:10:50.6	0	1s	-1	12°	46°
62	Tmp	159	2.216	13:11:54.8	13:11:47.4	0	7s	-7	38°	46°
63	Tmp	161	2.906	13:13:17.5	13:13:16.6	0	1s	-1	14°	45°
64	Tmp	163	3.209	13:13:54.6	13:13:44.5	0	10s	-10	41°	45°
65	Tmp	165	3.658	13:14:45.0	13:14:46.3	0	1s	+1	8°	45°
66	Tmp	165	4.098	13:15:25.7	13:15:23.5	0	2s	-2	21°	44°
67	Tmp	169	4.753	13:16:43.2	13:16:42.0	0	1s	-1	15°	44°
68	Tmp	170	4.982	13:17:04.4	13:17:04.6	0	0s	0	4°	44°
69	Tmp	175	6.038	13:19:01.2	13:19:03.6	0	2s	+2	25°	44°
70	Tmp	175	6.412	13:19:42.0	13:19:39.7	0	2s	-2	19°	44°
71	Tmp	182	0.487	13:23:19.5	13:23:05.1	0	14s	-14	42°	43°
72	Tmp	185	0.853	13:24:17.9	13:24:23.8	0	6s	+6	33°	43°
73	Tmp	187	1.242	13:25:13.6	13:25:14.8	0	1s	+1	4°	42°
74	Tmp	189	1.515	13:25:55.8	13:25:56.6	0	1s	+1	8°	42°
75	Tmp	190	1.841	13:26:41.2	13:26:42.3	0	1s	+1	6°	42°
76	Tmp	192	2.080	13:27:19.1	13:27:20.4	0	1s	+1	10°	42°
77	Tmp	196	2.663	13:28:55.8	13:29:03.6	0	8s	+8	27°	42°
78	Tmp	199	3.567	13:30:38.9	13:30:47.0	0	8s	+8	30°	42°
79	Tmp	200	4.453	13:32:00.1	13:32:01.4	0	1s	+1	8°	42°
80	Tmp	203	4.998	13:33:01.1	13:33:04.1	0	3s	+3	24°	42°

Num	86	Pen	0	PCZ	3	Total PP	2390	Col. Final	42°
-----	----	-----	---	-----	---	----------	------	------------	-----





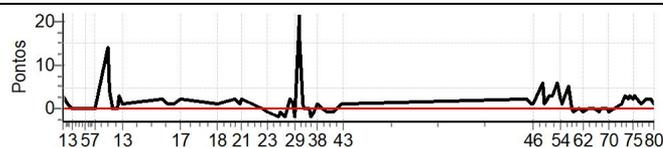
SALVADOR - BA - Mitsubishi MotorSports 2023

Performance Individual

PC	Tp	Trc	DistPC	Ideal	Passagem	Pen	Erro	Pontos	NoPC	AtePC
N u m	87	87 / Daniel Marcos Silva dos Santos / Tyago Henrique Marques Melo								
		Cat / NL / Largada		LIGHT / 87 / 09:57:00						
		Salvador-BA				L200 TRITON 3.2 DIESEL MT				
PC	Tp	Trc	DistPC	Ideal	Passagem	Pen	Erro	Pontos	NoPC	AtePC
1	Tmp	2	0.217	10:37:28.9	10:37:32.2	0	3s	[+3]	17°	14°
2	Tmp	5	0.963	10:39:02.2	10:39:03.0	0	1s	+1	12°	14°
3	Tmp	7	1.734	10:40:31.6	10:40:31.5	0	0s	0	5°	7°
4	Tmp	12	2.764	10:43:10.8	10:43:10.5	0	0s	0	2°	3°
5	Tmp	14	3.244	10:44:20.3	10:44:20.0	0	0s	0	4°	3°
6	Tmp	16	3.966	10:46:05.0	10:46:05.1	0	0s	0	3°	2°
7	Tmp	18	4.281	10:46:53.5	10:46:53.9	0	0s	0	3°	2°
8	Tmp	21	0.235	10:50:43.1	10:50:57.0	0	14s	[+14]	40°	4°
9	Tmp	21	0.582	10:51:17.8	10:51:22.0	0	4s	[+4]	31°	7°
10	Tmp	25	1.107	10:52:12.7	10:52:13.0	0	0s	0	3°	6°
11	Tmp	28	1.842	10:53:43.1	10:53:43.5	0	0s	0	2°	4°
12	Tmp	30	2.073	10:54:14.6	10:54:17.9	0	3s	+3	21°	6°
13	Tmp	34	2.567	10:55:24.4	10:55:25.6	0	1s	+1	10°	6°
14	Tmp	38	0.156	11:07:23.0	11:07:24.8	0	2s	+2	22°	6°
15	Tmp	38	0.786	11:08:38.6	11:08:40.0	0	1s	+1	12°	6°
16	Tmp	41	1.717	11:10:39.1	11:10:39.9	0	1s	+1	16°	6°
17	Tmp	43	2.587	11:12:25.2	11:12:26.9	0	2s	+2	21°	6°
18	Tmp	45	0.304	11:23:32.8	11:23:34.2	0	1s	+1	8°	6°
19	Tmp	50	1.496	11:28:45.2	11:28:47.2	0	2s	+2	10°	6°
20	Tmp	52	1.919	11:30:15.3	11:30:16.7	0	1s	+1	9°	6°
21	Tmp	53	2.144	11:30:47.0	11:30:49.4	0	2s	+2	12°	6°
22	Tmp	57	0.541	11:37:20.1	11:37:20.5	0	0s	0	3°	6°
23	Tmp	59	1.174	11:38:39.3	11:38:38.8	0	1s	-1	21°	6°
24	Tmp	65	2.453	11:41:53.2	11:41:51.2	0	2s	-2	15°	4°
25	Tmp	66	2.685	11:42:31.0	11:42:30.2	0	1s	-1	10°	4°
26	Tmp	69	3.056	11:43:37.6	11:43:36.1	0	2s	-2	15°	4°
27	Tmp	71	3.495	11:45:06.8	11:45:08.5	0	2s	+2	13°	4°
28	Tmp	73	3.987	11:46:23.3	11:46:23.9	0	1s	+1	5°	4°
29	Tmp	74	4.168	11:46:45.1	11:46:43.5	0	2s	-2	17°	4°
30	Tmp	77	4.548	11:47:58.7	11:48:20.9	0	22s	[+22]	45°	4°
31	Tmp	79	4.708	11:48:18.9	11:48:34.7	0	16s	[+16]	41°	4°
32	Tmp	81	4.896	11:48:56.4	11:48:57.8	0	1s	+1	5°	4°
33	Tmp	83	5.053	11:49:29.0	11:49:29.1	0	0s	0	1°	4°
34	Tmp	83	5.190	11:49:49.5	11:49:49.6	0	0s	0	2°	4°
35	Tmp	84	5.702	11:51:15.1	11:51:14.8	0	0s	0	2°	3°
36	Tmp	85	5.858	11:51:43.8	11:51:42.1	0	2s	-2	11°	3°
37	Tmp	88	6.144	11:52:36.7	11:52:35.7	0	1s	-1	4°	3°
38	Tmp	91	6.398	11:53:25.0	11:53:26.3	0	1s	+1	5°	2°
39	Tmp	93	7.064	11:54:46.1	11:54:46.2	0	0s	0	6°	2°
40	Tmp	96	7.692	11:56:19.5	11:56:19.0	0	1s	-1	14°	2°
41	Tmp	103	8.434	11:58:19.7	11:58:19.0	0	1s	-1	8°	2°
42	Tmp	111	9.126	12:00:54.3	12:00:55.2	0	1s	+1	5°	2°
43	Tmp	112	9.264	12:01:13.9	12:01:15.0	0	1s	+1	4°	2°
44	Tmp	118	0.839	12:55:52.0	12:55:54.3	0	2s	+2	11°	2°
45	Tmp	120	1.694	12:57:29.9	12:57:31.2	0	1s	+1	5°	2°
46	Tmp	122	1.963	12:58:02.9	12:58:04.1	0	1s	+1	8°	2°
47	Tmp	128	2.652	13:00:35.2	13:00:41.2	0	6s	[+6]	21°	2°
48	Tmp	129	2.965	13:01:09.5	13:01:10.9	0	1s	+1	10°	2°
49	Tmp	132	3.477	13:02:12.5	13:02:14.9	0	2s	+2	12°	2°
50	Tmp	134	3.736	13:02:43.8	13:02:46.8	0	3s	+3	18°	2°
51	Tmp	136	3.965	13:03:17.3	13:03:20.3	0	3s	+3	18°	2°
52	Tmp	137	4.163	13:03:44.9	13:03:48.0	0	3s	+3	14°	3°

PC	Tp	Trc	DistPC	Ideal	Passagem	Pen	Erro	Pontos	NoPC	AtePC
53	Tmp	142	4.786	13:05:23.4	13:05:29.5	0	6s	[+6]	25°	3°
54	Tmp	142	5.053	13:05:55.4	13:05:57.3	0	2s	+2	16°	3°
55	Tmp	143	5.309	13:06:28.0	13:06:29.1	0	1s	+1	9°	3°
56	Tmp	143	5.545	13:06:59.5	13:07:01.2	0	2s	+2	16°	3°
57	Tmp	146	0.116	13:08:33.9	13:08:38.7	0	5s	[+5]	23°	4°
58	Tmp	147	0.619	13:09:35.6	13:09:35.8	0	0s	0	3°	4°
59	Tmp	150	0.854	13:10:02.6	13:10:02.1	0	1s	-1	13°	4°
60	Tmp	155	1.579	13:11:30.2	13:11:30.4	0	0s	0	4°	4°
61	Tmp	157	1.766	13:11:51.8	13:11:51.9	0	0s	0	3°	4°
62	Tmp	159	2.216	13:12:54.8	13:12:54.2	0	1s	-1	10°	4°
63	Tmp	161	2.906	13:14:17.5	13:14:17.9	0	0s	0	8°	4°
64	Tmp	163	3.209	13:14:54.6	13:14:54.8	0	0s	0	1°	4°
65	Tmp	165	3.658	13:15:45.0	13:15:45.3	0	0s	0	5°	3°
66	Tmp	165	4.098	13:16:25.7	13:16:25.3	0	0s	0	6°	3°
67	Tmp	169	4.753	13:17:43.2	13:17:42.6	0	1s	-1	14°	3°
68	Tmp	170	4.982	13:18:04.4	13:18:04.7	0	0s	0	3°	3°
69	Tmp	175	6.038	13:20:01.2	13:20:00.8	0	0s	0	4°	3°
70	Tmp	175	6.412	13:20:42.0	13:20:40.8	0	1s	-1	10°	3°
71	Tmp	182	0.487	13:24:19.5	13:24:20.8	0	1s	+1	4°	3°
72	Tmp	185	0.853	13:25:17.9	13:25:20.5	0	3s	+3	14°	3°
73	Tmp	187	1.242	13:26:13.6	13:26:16.0	0	2s	+2	8°	3°
74	Tmp	189	1.515	13:26:55.8	13:26:58.9	0	3s	+3	27°	3°
75	Tmp	190	1.841	13:27:41.2	13:27:43.2	0	2s	+2	16°	3°
76	Tmp	192	2.080	13:28:19.1	13:28:22.5	0	3s	+3	22°	3°
77	Tmp	196	2.663	13:29:55.8	13:29:56.7	0	1s	+1	5°	3°
78	Tmp	199	3.567	13:31:38.9	13:31:40.9	0	2s	+2	9°	3°
79	Tmp	200	4.453	13:33:00.1	13:33:01.6	0	2s	+2	17°	3°
80	Tmp	203	4.998	13:34:01.1	13:34:02.5	0	1s	+1	10°	3°

Num	87	Pen	0	PCZ	21	Total PP	82	Col. Final	3°
-----	----	-----	---	-----	----	----------	----	------------	----

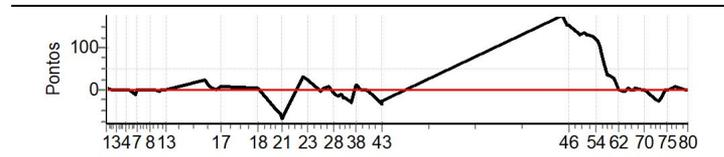




SALVADOR - BA - Mitsubishi MotorSports 2023

Performance Individual

PC	Tp	Trc	DistPC	Ideal	Passagem	Pen	Erro	Pontos	NoPC	AtePC	PC	Tp	Trc	DistPC	Ideal	Passagem	Pen	Erro	Pontos	NoPC	AtePC										
N u m	88	88 / Rafael Sanches Silva / Neyandra Santos Sanches																													
		Cat / NL / Largada			LIGHT / 115 / 10:25:00																										
		Salvador-BA									L200 TRITON SPORT GL 2.4 D 4X4 M																				
1	Tmp	2	0.217	11:05:28.9	11:05:33.2	0	4s	+4	22°	17°	53	Tmp	142	4.786	13:33:23.4	13:35:30.1	0	2m07s	+127	56°	37°										
2	Tmp	5	0.963	11:07:02.2	11:07:01.3	0	1s	-1	10°	15°	54	Tmp	142	5.053	13:33:55.4	13:35:55.5	0	2m00s	+120	56°	36°										
3	Tmp	7	1.734	11:08:31.6	11:08:31.5	0	0s	0	1°	9°	55	Tmp	143	5.309	13:34:28.0	13:36:25.3	0	1m57s	+117	56°	38°										
4	Tmp	12	2.764	11:11:10.8	11:11:09.9	0	1s	-1	7°	8°	56	Tmp	143	5.545	13:34:59.5	13:36:49.9	0	1m50s	+110	56°	38°										
5	Tmp	14	3.244	11:12:20.3	11:12:22.6	0	2s	+2	13°	10°	57	Tmp	146	0.116	13:36:33.9	13:37:34.8	0	1m01s	+61	51°	37°										
6	Tmp	16	3.966	11:14:05.0	11:13:55.2	0	10s	-10	31°	20°	58	Tmp	147	0.619	13:37:35.6	13:38:11.6	0	36s	+36	48°	37°										
7	Tmp	18	4.281	11:14:53.5	11:14:54.6	0	1s	+1	6°	19°	59	Tmp	150	0.854	13:38:02.6	13:38:37.9	0	35s	+35	48°	38°										
8	Tmp	21	0.235	11:18:43.1	11:18:45.5	0	2s	+2	9°	18°	60	Tmp	155	1.579	13:39:30.2	13:39:55.8	0	26s	+26	48°	38°										
9	Tmp	21	0.582	11:19:17.8	11:19:17.9	0	0s	0	2°	14°	61	Tmp	157	1.766	13:39:51.8	13:40:11.1	0	19s	+19	45°	38°										
10	Tmp	25	1.107	11:20:12.7	11:20:13.7	0	1s	+1	11°	14°	62	Tmp	159	2.216	13:40:54.8	13:40:53.6	0	1s	-1	8°	38°										
11	Tmp	28	1.842	11:21:43.1	11:21:41.4	0	2s	-2	18°	17°	63	Tmp	161	2.906	13:42:17.5	13:42:15.9	0	2s	-2	21°	38°										
12	Tmp	30	2.073	11:22:14.6	11:22:14.9	0	0s	0	2°	13°	64	Tmp	163	3.209	13:42:54.6	13:42:51.6	0	3s	-3	29°	38°										
13	Tmp	34	2.567	11:23:24.4	11:23:23.4	0	1s	-1	6°	12°	65	Tmp	165	3.658	13:43:45.0	13:43:47.9	0	3s	+3	19°	38°										
14	Tmp	38	0.156	11:35:23.0	11:35:45.7	0	23s	+23	48°	14°	66	Tmp	165	4.098	13:44:25.7	13:44:27.1	0	1s	+1	12°	38°										
15	Tmp	38	0.786	11:36:38.6	11:36:48.8	0	10s	+10	37°	16°	67	Tmp	169	4.753	13:45:43.2	13:45:44.5	0	1s	+1	8°	38°										
16	Tmp	41	1.717	11:38:39.1	11:38:38.1	0	1s	-1	14°	15°	68	Tmp	170	4.982	13:46:04.4	13:46:07.1	0	3s	+3	22°	38°										
17	Tmp	43	2.587	11:40:25.2	11:40:34.4	0	9s	+9	37°	16°	69	Tmp	175	6.038	13:48:01.2	13:48:01.3	0	0s	0	1°	38°										
18	Tmp	45	0.304	11:51:32.8	11:51:37.2	0	4s	+4	33°	17°	70	Tmp	175	6.412	13:48:42.0	13:48:41.6	0	0s	0	1°	37°										
19	Tmp	50	1.496	11:56:45.2	11:56:00.1	0	45s	-45	58°	26°	71	Tmp	182	0.487	13:52:19.5	13:51:57.2	0	22s	-22	45°	37°										
20	Tmp	52	1.919	11:58:15.3	11:57:18.8	0	57s	-57	60°	31°	72	Tmp	185	0.853	13:53:17.9	13:52:53.4	0	25s	-25	49°	37°										
21	Tmp	53	2.144	11:58:47.0	11:57:38.1	0	1m09s	-69	59°	39°	73	Tmp	187	1.242	13:54:13.6	13:54:00.9	0	13s	-13	47°	37°										
22	Tmp	57	0.541	12:05:20.1	12:05:49.8	0	30s	+30	55°	37°	74	Tmp	189	1.515	13:54:55.8	13:54:56.7	0	1s	+1	7°	36°										
23	Tmp	59	1.174	12:06:39.3	12:07:03.0	0	24s	+24	50°	37°	75	Tmp	190	1.841	13:55:41.2	13:55:41.3	0	0s	0	1°	36°										
24	Tmp	65	2.453	12:09:53.2	12:09:53.5	0	0s	0	1°	37°	76	Tmp	192	2.080	13:56:19.1	13:56:21.0	0	2s	+2	14°	36°										
25	Tmp	66	2.685	12:10:31.0	12:10:29.4	0	2s	-2	17°	37°	77	Tmp	196	2.663	13:57:55.8	13:58:05.1	0	9s	+9	29°	35°										
26	Tmp	69	3.056	12:11:37.6	12:11:42.0	0	4s	+4	27°	37°	78	Tmp	199	3.567	13:59:38.9	13:59:43.7	0	5s	+5	21°	35°										
27	Tmp	71	3.495	12:13:06.8	12:13:14.8	0	8s	+8	40°	36°	79	Tmp	200	4.453	14:01:00.1	14:01:00.0	0	0s	0	1°	35°										
28	Tmp	73	3.987	12:14:23.3	12:14:16.3	0	7s	-7	32°	36°	80	Tmp	203	4.998	14:02:01.1	14:02:03.0	0	2s	+2	18°	35°										
29	Tmp	74	4.168	12:14:45.1	12:14:33.7	0	11s	-11	36°	36°	<table border="1"> <tr> <td>Num</td><td>88</td><td>Pen</td><td>0</td><td>PCZ</td><td>9</td><td>Total PP</td><td>1422</td><td>Col. Final</td><td>35°</td> </tr> </table>											Num	88	Pen	0	PCZ	9	Total PP	1422	Col. Final	35°
Num	88	Pen	0	PCZ	9	Total PP	1422	Col. Final	35°																						
30	Tmp	77	4.548	12:15:58.7	12:15:44.0	0	15s	-15	41°	35°																					
31	Tmp	79	4.708	12:16:18.9	12:16:07.1	0	12s	-12	37°	35°																					
32	Tmp	81	4.896	12:16:56.4	12:16:45.8	0	11s	-11	21°	34°																					
33	Tmp	83	5.053	12:17:29.0	12:17:10.9	0	18s	-18	31°	33°																					
34	Tmp	83	5.190	12:17:49.5	12:17:31.5	0	18s	-18	28°	32°																					
35	Tmp	84	5.702	12:19:15.1	12:18:47.5	0	28s	-28	33°	33°																					
36	Tmp	85	5.858	12:19:43.8	12:19:14.5	0	29s	-29	34°	32°																					
37	Tmp	88	6.144	12:20:36.7	12:20:38.8	0	2s	+2	9°	30°																					
38	Tmp	91	6.398	12:21:25.0	12:21:37.0	0	12s	+12	30°	29°																					
39	Tmp	93	7.064	12:22:46.1	12:22:45.9	0	0s	0	2°	27°																					
40	Tmp	96	7.692	12:24:19.5	12:24:19.0	0	1s	-1	11°	27°																					
41	Tmp	103	8.434	12:26:19.7	12:26:08.7	0	11s	-11	33°	28°																					
42	Tmp	111	9.126	12:28:54.3	12:28:21.1	0	33s	-33	42°	29°																					
43	Tmp	112	9.264	12:29:13.9	12:28:46.3	0	28s	-28	40°	29°																					
44	Tmp	118	0.839	13:23:52.0	13:26:51.4	0	2m59s	[+179]	59°	29°																					
45	Tmp	120	1.694	13:25:29.9	13:28:07.1	0	2m37s	[+157]	58°	29°																					
46	Tmp	122	1.963	13:26:02.9	13:28:37.2	0	2m34s	[+154]	57°	30°																					
47	Tmp	128	2.652	13:28:35.2	13:30:52.9	0	2m18s	[+138]	55°	30°																					
48	Tmp	129	2.965	13:29:09.5	13:31:21.7	0	2m12s	[+132]	55°	30°																					
49	Tmp	132	3.477	13:30:12.5	13:32:30.2	0	2m18s	[+138]	57°	33°																					
50	Tmp	134	3.736	13:30:43.8	13:32:59.1	0	2m15s	[+135]	57°	35°																					
51	Tmp	136	3.965	13:31:17.3	13:33:28.4	0	2m11s	+131	57°	35°																					
52	Tmp	137	4.163	13:31:44.9	13:33:57.2	0	2m12s	[+132]	57°	36°																					





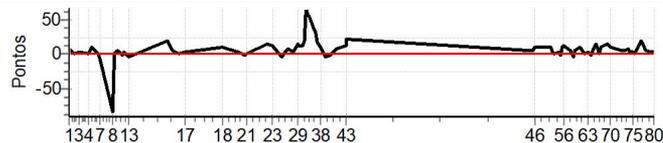
SALVADOR - BA - Mitsubishi MotorSports 2023

Performance Individual

PC	Tp	Trc	DistPC	Ideal	Passagem	Pen	Erro	Pontos	NoPC	AtePC
N u m	89	89 / Alex Mendes dos Reis / Fleuris Batista Gusmão								
		Cat / NL / Largada		LIGHT / 89 / 09:59:00						
		Salvador-BA				PAJERO DAKAR 3.2L D A/T				
PC	Tp	Trc	DistPC	Ideal	Passagem	Pen	Erro	Pontos	NoPC	AtePC
1	Tmp	2	0.217	10:39:28.9	10:39:36.7	0	8s	+8	39°	32°
2	Tmp	5	0.963	10:41:02.2	10:41:02.5	0	0s	0	3°	9°
3	Tmp	7	1.734	10:42:31.6	10:42:35.8	0	4s	+4	31°	21°
4	Tmp	12	2.764	10:45:10.8	10:45:10.7	0	0s	0	1°	15°
5	Tmp	14	3.244	10:46:20.3	10:46:29.4	0	9s	+9	29°	22°
6	Tmp	16	3.966	10:48:05.0	10:48:06.1	0	1s	+1	7°	19°
7	Tmp	18	4.281	10:48:53.5	10:48:48.0	0	6s	-6	29°	23°
8	Tmp	21	0.235	10:52:43.1	10:51:19.8	0	1m23s	-83	57°	36°
9	Tmp	21	0.582	10:53:17.8	10:53:19.2	0	1s	+1	17°	36°
10	Tmp	25	1.107	10:54:12.7	10:54:17.7	0	5s	+5	31°	35°
11	Tmp	28	1.842	10:55:43.1	10:55:42.0	0	1s	-1	9°	35°
12	Tmp	30	2.073	10:56:14.6	10:56:16.9	0	2s	+2	13°	35°
13	Tmp	34	2.567	10:57:24.4	10:57:21.7	0	3s	-3	27°	35°
14	Tmp	38	0.156	11:09:23.0	11:09:43.4	0	20s	[+20]	44°	34°
15	Tmp	38	0.786	11:10:38.6	11:10:44.3	0	6s	+6	32°	34°
16	Tmp	41	1.717	11:12:39.1	11:12:39.1	0	0s	0	8°	33°
17	Tmp	43	2.587	11:14:25.2	11:14:26.7	0	2s	+2	20°	33°
18	Tmp	45	0.304	11:25:32.8	11:25:43.2	0	10s	+10	41°	32°
19	Tmp	50	1.496	11:30:45.2	11:30:47.3	0	2s	+2	9°	31°
20	Tmp	52	1.919	11:32:15.3	11:32:13.9	0	1s	-1	8°	29°
21	Tmp	53	2.144	11:32:47.0	11:32:47.1	0	0s	0	3°	29°
22	Tmp	57	0.541	11:39:20.1	11:39:35.2	0	15s	+15	44°	29°
23	Tmp	59	1.174	11:40:39.3	11:40:52.2	0	13s	+13	40°	30°
24	Tmp	65	2.453	11:43:53.2	11:43:47.8	0	5s	-5	32°	28°
25	Tmp	66	2.685	11:44:31.0	11:44:33.0	0	2s	+2	20°	28°
26	Tmp	69	3.056	11:45:37.6	11:45:44.4	0	7s	+7	39°	28°
27	Tmp	71	3.495	11:47:06.8	11:47:10.2	0	3s	+3	21°	29°
28	Tmp	73	3.987	11:48:23.3	11:48:37.4	0	14s	+14	40°	29°
29	Tmp	74	4.168	11:48:45.1	11:48:56.8	0	12s	+12	40°	29°
30	Tmp	77	4.548	11:49:58.7	11:50:11.7	0	13s	+13	39°	27°
31	Tmp	79	4.708	11:50:18.9	11:50:37.9	0	19s	[+19]	42°	29°
32	Tmp	81	4.896	11:50:56.4	11:52:02.2	0	1m06s	[+66]	46°	28°
33	Tmp	83	5.053	11:51:29.0	11:52:25.7	0	57s	[+57]	43°	30°
34	Tmp	83	5.190	11:51:49.5	11:52:44.2	0	55s	[+55]	43°	30°
35	Tmp	84	5.702	11:53:15.1	11:53:51.5	0	36s	[+36]	35°	30°
36	Tmp	85	5.858	11:53:43.8	11:54:13.5	0	30s	[+30]	35°	28°
37	Tmp	88	6.144	11:54:36.7	11:54:54.4	0	18s	+18	35°	26°
38	Tmp	91	6.398	11:55:25.0	11:55:34.3	0	9s	+9	27°	25°
39	Tmp	93	7.064	11:56:46.1	11:56:42.8	0	3s	-3	25°	24°
40	Tmp	96	7.692	11:58:19.5	11:58:18.3	0	1s	-1	13°	24°
41	Tmp	103	8.434	12:00:19.7	12:00:27.1	0	7s	+7	28°	24°
42	Tmp	111	9.126	12:02:54.3	12:03:07.4	0	13s	+13	30°	24°
43	Tmp	112	9.264	12:03:13.9	12:03:35.0	0	21s	[+21]	38°	24°
44	Tmp	118	0.839	12:57:52.0	12:57:57.2	0	5s	+5	30°	24°
45	Tmp	120	1.694	12:59:29.9	12:59:35.7	0	6s	+6	31°	24°
46	Tmp	122	1.963	13:00:02.9	13:00:11.9	0	9s	+9	35°	24°
47	Tmp	128	2.652	13:02:35.2	13:02:44.5	0	9s	+9	32°	24°
48	Tmp	129	2.965	13:03:09.5	13:03:18.9	0	9s	+9	35°	23°
49	Tmp	132	3.477	13:04:12.5	13:04:22.8	0	10s	+10	34°	23°
50	Tmp	134	3.736	13:04:43.8	13:04:53.5	0	10s	+10	33°	23°
51	Tmp	136	3.965	13:05:17.3	13:05:21.6	0	4s	+4	19°	24°
52	Tmp	137	4.163	13:05:44.9	13:05:44.9	0	0s	0	1°	23°

PC	Tp	Trc	DistPC	Ideal	Passagem	Pen	Erro	Pontos	NoPC	AtePC
53	Tmp	142	4.786	13:07:23.4	13:07:25.2	0	2s	+2	11°	23°
54	Tmp	142	5.053	13:07:55.4	13:07:53.8	0	2s	-2	15°	23°
55	Tmp	143	5.309	13:08:28.0	13:08:37.0	0	9s	+9	30°	23°
56	Tmp	143	5.545	13:08:59.5	13:09:12.3	0	13s	+13	32°	23°
57	Tmp	146	0.116	13:10:33.9	13:10:38.5	0	5s	+5	22°	23°
58	Tmp	147	0.619	13:11:35.6	13:11:32.4	0	3s	-3	28°	23°
59	Tmp	150	0.854	13:12:02.6	13:12:07.9	0	5s	+5	32°	23°
60	Tmp	155	1.579	13:13:30.2	13:13:40.5	0	10s	+10	37°	23°
61	Tmp	157	1.766	13:13:51.8	13:14:02.5	0	11s	+11	39°	24°
62	Tmp	159	2.216	13:14:54.8	13:14:54.7	0	0s	0	4°	24°
63	Tmp	161	2.906	13:16:17.5	13:16:19.9	0	2s	+2	23°	24°
64	Tmp	163	3.209	13:16:54.6	13:16:54.1	0	1s	-1	15°	24°
65	Tmp	165	3.658	13:17:45.0	13:17:50.2	0	5s	+5	29°	24°
66	Tmp	165	4.098	13:18:25.7	13:18:41.0	0	15s	+15	44°	25°
67	Tmp	169	4.753	13:19:43.2	13:19:44.0	0	1s	+1	13°	24°
68	Tmp	170	4.982	13:20:04.4	13:20:13.7	0	9s	+9	39°	25°
69	Tmp	175	6.038	13:22:01.2	13:22:15.1	0	14s	+14	45°	25°
70	Tmp	175	6.412	13:22:42.0	13:22:52.9	0	11s	+11	45°	26°
71	Tmp	182	0.487	13:26:19.5	13:26:25.0	0	6s	+6	31°	27°
72	Tmp	185	0.853	13:27:17.9	13:27:24.3	0	6s	+6	32°	27°
73	Tmp	187	1.242	13:28:13.6	13:28:20.9	0	7s	+7	34°	27°
74	Tmp	189	1.515	13:28:55.8	13:28:58.7	0	3s	+3	26°	27°
75	Tmp	190	1.841	13:29:41.2	13:29:44.4	0	3s	+3	26°	27°
76	Tmp	192	2.080	13:30:19.1	13:30:19.2	0	0s	0	3°	27°
77	Tmp	196	2.663	13:31:55.8	13:32:14.4	0	19s	+19	40°	27°
78	Tmp	199	3.567	13:33:38.9	13:33:44.8	0	6s	+6	27°	27°
79	Tmp	200	4.453	13:35:00.1	13:35:02.4	0	2s	+2	16°	27°
80	Tmp	203	4.998	13:36:01.1	13:36:04.5	0	3s	+3	23°	26°

Num 89 Pen 0 PCZ 7 Total PP 514 Col. Final 26°





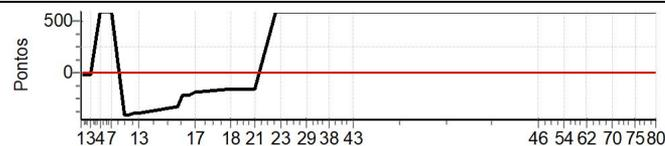
SALVADOR - BA - Mitsubishi MotorSports 2023

Performance Individual

PC	Tp	Trc	DistPC	Ideal	Passagem	Pen	Erro	Pontos	NoPC	AtePC
N u m	90	90 / Antonio Sergio Silva Dias / Idene Araujo Dias								
		Cat / NL / Largada		LIGHT / 90 / 10:00:00						
		Salvador-BA				L200 TRITON SPORT 4X4				
PC	Tp	Trc	DistPC	Ideal	Passagem	Pen	Erro	Pontos	NoPC	AtePC
1	Tmp	2	0.217	10:40:28.9	10:40:13.9	0	15s	-15	55°	68°
2	Tmp	5	0.963	10:42:02.2	10:41:50.1	0	12s	-12	45°	59°
3	Tmp	7	1.734	10:43:31.6	10:43:08.4	0	23s	-23	51°	56°
4	Tmp	12	2.764	10:46:10.8	--:--:--	0		+600	72°	68°
5	Tmp	14	3.244	10:47:20.3	--:--:--	0		+600	72°	68°
6	Tmp	16	3.966	10:49:05.0	--:--:--	0		+600	72°	69°
7	Tmp	18	4.281	10:49:53.5	--:--:--	0		+600	72°	69°
8	Tmp	21	0.235	10:53:43.1	10:46:55.9	0	6m47s	-407	67°	69°
9	Tmp	21	0.582	10:54:17.8	10:47:27.0	0	6m51s	-411	67°	69°
10	Tmp	25	1.107	10:55:12.7	10:48:21.5	0	6m51s	-411	67°	69°
11	Tmp	28	1.842	10:56:43.1	10:50:00.8	0	6m42s	-402	66°	69°
12	Tmp	30	2.073	10:57:14.6	10:50:37.5	0	6m37s	-397	66°	69°
13	Tmp	34	2.567	10:58:24.4	10:51:44.6	0	6m40s	-400	66°	69°
14	Tmp	38	0.156	11:10:23.0	11:04:54.3	0	5m29s	-329	67°	69°
15	Tmp	38	0.786	11:11:38.6	11:07:51.0	0	3m48s	-228	67°	69°
16	Tmp	41	1.717	11:13:39.1	11:09:55.6	0	3m44s	-224	66°	69°
17	Tmp	43	2.587	11:15:25.2	11:12:17.4	0	3m08s	-188	65°	69°
18	Tmp	45	0.304	11:26:32.8	11:23:47.2	0	2m46s	-166	63°	69°
19	Tmp	50	1.496	11:31:45.2	11:29:07.3	0	2m38s	-158	63°	68°
20	Tmp	52	1.919	11:33:15.3	11:30:38.2	0	2m37s	-157	63°	68°
21	Tmp	53	2.144	11:33:47.0	11:31:12.1	0	2m35s	-155	64°	68°
22	Tmp	57	0.541	11:40:20.1	--:--:--	0		+600	72°	68°
23	Tmp	59	1.174	11:41:39.3	--:--:--	0		+600	72°	68°
24	Tmp	65	2.453	11:44:53.2	--:--:--	0		+600	72°	69°
25	Tmp	66	2.685	11:45:31.0	--:--:--	0		+600	72°	69°
26	Tmp	69	3.056	11:46:37.6	--:--:--	0		+600	72°	69°
27	Tmp	71	3.495	11:48:06.8	--:--:--	0		+600	71°	69°
28	Tmp	73	3.987	11:49:23.3	--:--:--	0		+600	71°	69°
29	Tmp	74	4.168	11:49:45.1	--:--:--	0		+600	71°	69°
30	Tmp	77	4.548	11:50:58.7	--:--:--	0		+600	70°	69°
31	Tmp	79	4.708	11:51:18.9	--:--:--	0		+600	70°	69°
32	Tmp	81	4.896	11:51:56.4	--:--:--	0		+600	68°	69°
33	Tmp	83	5.053	11:52:29.0	--:--:--	0		+600	68°	69°
34	Tmp	83	5.190	11:52:49.5	--:--:--	0		+600	68°	69°
35	Tmp	84	5.702	11:54:15.1	--:--:--	0		+600	65°	69°
36	Tmp	85	5.858	11:54:43.8	--:--:--	0		+600	65°	69°
37	Tmp	88	6.144	11:55:36.7	--:--:--	0		+600	65°	69°
38	Tmp	91	6.398	11:56:25.0	--:--:--	0		+600	65°	69°
39	Tmp	93	7.064	11:57:46.1	--:--:--	0		+600	65°	69°
40	Tmp	96	7.692	11:59:19.5	--:--:--	0		+600	65°	69°
41	Tmp	103	8.434	12:01:19.7	--:--:--	0		+600	65°	70°
42	Tmp	111	9.126	12:03:54.3	--:--:--	0		+600	66°	70°
43	Tmp	112	9.264	12:04:13.9	--:--:--	0		+600	66°	70°
44	Tmp	118	0.839	12:58:52.0	--:--:--	0		+600	68°	71°
45	Tmp	120	1.694	13:00:29.9	--:--:--	0		+600	68°	71°
46	Tmp	122	1.963	13:01:02.9	--:--:--	0		+600	68°	71°
47	Tmp	128	2.652	13:03:35.2	--:--:--	0		+600	66°	71°
48	Tmp	129	2.965	13:04:09.5	--:--:--	0		+600	66°	71°
49	Tmp	132	3.477	13:05:12.5	--:--:--	0		+600	67°	71°
50	Tmp	134	3.736	13:05:43.8	--:--:--	0		+600	68°	71°
51	Tmp	136	3.965	13:06:17.3	--:--:--	0		+600	68°	71°
52	Tmp	137	4.163	13:06:44.9	--:--:--	0		+600	68°	71°

PC	Tp	Trc	DistPC	Ideal	Passagem	Pen	Erro	Pontos	NoPC	AtePC
53	Tmp	142	4.786	13:08:23.4	--:--:--	0		+600	68°	71°
54	Tmp	142	5.053	13:08:55.4	--:--:--	0		+600	68°	71°
55	Tmp	143	5.309	13:09:28.0	--:--:--	0		+600	68°	71°
56	Tmp	143	5.545	13:09:59.5	--:--:--	0		+600	68°	71°
57	Tmp	146	0.116	13:11:33.9	--:--:--	0		+600	67°	71°
58	Tmp	147	0.619	13:12:35.6	--:--:--	0		+600	67°	71°
59	Tmp	150	0.854	13:13:02.6	--:--:--	0		+600	67°	71°
60	Tmp	155	1.579	13:14:30.2	--:--:--	0		+600	67°	71°
61	Tmp	157	1.766	13:14:51.8	--:--:--	0		+600	67°	71°
62	Tmp	159	2.216	13:15:54.8	--:--:--	0		+600	67°	71°
63	Tmp	161	2.906	13:17:17.5	--:--:--	0		+600	67°	71°
64	Tmp	163	3.209	13:17:54.6	--:--:--	0		+600	67°	71°
65	Tmp	165	3.658	13:18:45.0	--:--:--	0		+600	67°	71°
66	Tmp	165	4.098	13:19:25.7	--:--:--	0		+600	67°	71°
67	Tmp	169	4.753	13:20:43.2	--:--:--	0		+600	67°	71°
68	Tmp	170	4.982	13:21:04.4	--:--:--	0		+600	67°	71°
69	Tmp	175	6.038	13:23:01.2	--:--:--	0		+600	67°	71°
70	Tmp	175	6.412	13:23:42.0	--:--:--	0		+600	67°	71°
71	Tmp	182	0.487	13:27:19.5	--:--:--	0		+600	67°	71°
72	Tmp	185	0.853	13:28:17.9	--:--:--	0		+600	67°	71°
73	Tmp	187	1.242	13:29:13.6	--:--:--	0		+600	67°	71°
74	Tmp	189	1.515	13:29:55.8	--:--:--	0		+600	67°	71°
75	Tmp	190	1.841	13:30:41.2	--:--:--	0		+600	67°	71°
76	Tmp	192	2.080	13:31:19.1	--:--:--	0		+600	67°	71°
77	Tmp	196	2.663	13:32:55.8	--:--:--	0		+600	67°	71°
78	Tmp	199	3.567	13:34:38.9	--:--:--	0		+600	67°	71°
79	Tmp	200	4.453	13:36:00.1	--:--:--	0		+600	67°	71°
80	Tmp	203	4.998	13:37:01.1	--:--:--	0		+600	67°	71°

Num 90 Pen 0 PCZ 0 Total PP 41883 Col. Final 71°





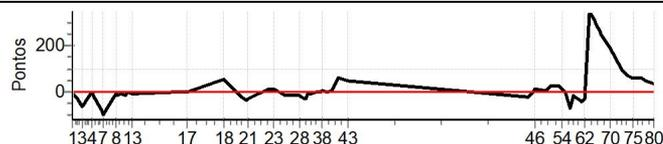
SALVADOR - BA - Mitsubishi MotorSports 2023

Performance Individual

PC	Tp	Trc	DistPC	Ideal	Passagem	Pen	Erro	Pontos	NoPC	AtePC
N u m	92	92 / Aldemar Daltro de Andrade / Audemario Daltro								
		Cat / NL / Largada		LIGHT / 92 / 10:02:00						
		Salvador-BA				L200 triton Sport HPE S				
PC	Tp	Trc	DistPC	Ideal	Passagem	Pen	Erro	Pontos	NoPC	AtePC
1	Tmp	2	0.217	10:42:28.9	10:42:25.2	0	4s	-4	25°	66°
2	Tmp	5	0.963	10:44:02.2	10:43:31.3	0	31s	-31	58°	61°
3	Tmp	7	1.734	10:45:31.6	10:44:28.1	0	1m04s	-64	61°	63°
4	Tmp	12	2.764	10:48:10.8	10:48:07.5	0	3s	-3	23°	57°
5	Tmp	14	3.244	10:49:20.3	10:48:50.3	0	30s	-30	41°	52°
6	Tmp	16	3.966	10:51:05.0	10:49:49.3	0	1m16s	-76	51°	49°
7	Tmp	18	4.281	10:51:53.5	10:50:16.4	0	1m37s	-97	55°	53°
8	Tmp	21	0.235	10:55:43.1	10:55:35.8	0	7s	-7	28°	52°
9	Tmp	21	0.582	10:56:17.8	10:56:01.1	0	17s	-17	42°	51°
10	Tmp	25	1.107	10:57:12.7	10:57:03.2	0	10s	-10	39°	51°
11	Tmp	28	1.842	10:58:43.1	10:58:31.5	0	12s	-12	40°	51°
12	Tmp	30	2.073	10:59:14.6	10:59:14.8	0	0s	0	5°	49°
13	Tmp	34	2.567	11:00:24.4	11:00:14.4	0	10s	-10	40°	49°
14	Tmp	38	0.156	11:12:23.0	11:12:23.2	0	0s	0	3°	48°
15	Tmp	38	0.786	11:13:38.6	11:13:37.2	0	1s	-1	11°	46°
16	Tmp	41	1.717	11:15:39.1	11:15:35.8	0	3s	-3	26°	46°
17	Tmp	43	2.587	11:17:25.2	11:17:23.4	0	2s	-2	19°	46°
18	Tmp	45	0.304	11:28:32.8	11:29:30.1	0	57s	+57	59°	45°
19	Tmp	50	1.496	11:33:45.2	11:33:24.6	0	21s	-21	47°	45°
20	Tmp	52	1.919	11:35:15.3	11:34:38.0	0	37s	-37	53°	45°
21	Tmp	53	2.144	11:35:47.0	11:35:16.0	0	31s	-31	51°	46°
22	Tmp	57	0.541	11:42:20.1	11:42:35.9	0	16s	+16	46°	46°
23	Tmp	59	1.174	11:43:39.3	11:43:51.6	0	12s	+12	38°	46°
24	Tmp	65	2.453	11:46:53.2	11:46:36.7	0	17s	-17	47°	46°
25	Tmp	66	2.685	11:47:31.0	11:47:14.2	0	17s	-17	50°	44°
26	Tmp	69	3.056	11:48:37.6	11:48:23.8	0	14s	-14	46°	44°
27	Tmp	71	3.495	11:50:06.8	11:49:54.0	0	13s	-13	41°	44°
28	Tmp	73	3.987	11:51:23.3	11:51:07.0	0	16s	-16	43°	44°
29	Tmp	74	4.168	11:51:45.1	11:51:24.0	0	21s	-21	45°	43°
30	Tmp	77	4.548	11:52:58.7	11:52:30.7	0	28s	-28	48°	42°
31	Tmp	79	4.708	11:53:18.9	11:52:52.4	0	27s	-27	48°	42°
32	Tmp	81	4.896	11:53:56.4	11:53:52.3	0	4s	-4	13°	41°
33	Tmp	83	5.053	11:54:29.0	11:54:18.8	0	10s	-10	23°	41°
34	Tmp	83	5.190	11:54:49.5	11:54:39.1	0	10s	-10	24°	41°
35	Tmp	84	5.702	11:56:15.1	11:56:14.2	0	1s	-1	8°	41°
36	Tmp	85	5.858	11:56:43.8	11:56:42.0	0	2s	-2	10°	39°
37	Tmp	88	6.144	11:57:36.7	11:57:38.9	0	2s	+2	13°	39°
38	Tmp	91	6.398	11:58:25.0	11:58:33.2	0	8s	+8	26°	39°
39	Tmp	93	7.064	11:59:46.1	11:59:44.3	0	2s	-2	21°	38°
40	Tmp	96	7.692	12:01:19.5	12:01:26.6	0	7s	+7	31°	37°
41	Tmp	103	8.434	12:03:19.7	12:04:18.7	0	59s	+59	44°	38°
42	Tmp	111	9.126	12:05:54.3	12:06:40.4	0	46s	+46	45°	38°
43	Tmp	112	9.264	12:06:13.9	12:06:59.1	0	45s	+45	45°	38°
44	Tmp	118	0.839	13:00:52.0	13:00:29.2	0	23s	-23	48°	38°
45	Tmp	120	1.694	13:02:29.9	13:02:27.4	0	3s	-3	20°	36°
46	Tmp	122	1.963	13:03:02.9	13:03:17.8	0	15s	+15	42°	36°
47	Tmp	128	2.652	13:05:35.2	13:05:38.6	0	3s	+3	13°	35°
48	Tmp	129	2.965	13:06:09.5	13:06:17.9	0	8s	+8	31°	35°
49	Tmp	132	3.477	13:07:12.5	13:07:35.9	0	23s	+23	41°	34°
50	Tmp	134	3.736	13:07:43.8	13:08:08.8	0	25s	+25	41°	33°
51	Tmp	136	3.965	13:08:17.3	13:08:47.1	0	30s	+30	44°	34°
52	Tmp	137	4.163	13:08:44.9	13:09:14.2	0	29s	+29	42°	33°

PC	Tp	Trc	DistPC	Ideal	Passagem	Pen	Erro	Pontos	NoPC	AtePC
53	Tmp	142	4.786	13:10:23.4	13:10:49.7	0	26s	+26	40°	32°
54	Tmp	142	5.053	13:10:55.4	13:11:11.7	0	16s	+16	36°	32°
55	Tmp	143	5.309	13:11:28.0	13:11:34.6	0	7s	+7	28°	32°
56	Tmp	143	5.545	13:11:59.5	13:11:58.7	0	1s	-1	7°	32°
57	Tmp	146	0.116	13:13:33.9	13:12:26.6	0	1m07s	-67	53°	32°
58	Tmp	147	0.619	13:14:35.6	13:14:20.9	0	15s	-15	45°	32°
59	Tmp	150	0.854	13:15:02.6	13:14:43.3	0	19s	-19	45°	32°
60	Tmp	155	1.579	13:16:30.2	13:15:55.6	0	35s	-35	50°	32°
61	Tmp	157	1.766	13:16:51.8	13:16:12.8	0	39s	-39	49°	32°
62	Tmp	159	2.216	13:17:54.8	13:17:26.4	0	28s	-28	48°	33°
63	Tmp	161	2.906	13:19:17.5	13:25:01.3	0	5m44s	[+344]	62°	33°
64	Tmp	163	3.209	13:19:54.6	13:25:21.6	0	5m27s	[+327]	62°	33°
65	Tmp	165	3.658	13:20:45.0	13:25:52.1	0	5m07s	[+307]	60°	33°
66	Tmp	165	4.098	13:21:25.7	13:26:17.5	0	4m52s	[+292]	60°	33°
67	Tmp	169	4.753	13:22:43.2	13:26:57.4	0	4m14s	[+254]	60°	33°
68	Tmp	170	4.982	13:23:04.4	13:27:12.8	0	4m08s	[+248]	60°	34°
69	Tmp	175	6.038	13:25:01.2	13:28:26.0	0	3m25s	[+205]	59°	35°
70	Tmp	175	6.412	13:25:42.0	13:28:48.0	0	3m06s	[+186]	59°	38°
71	Tmp	182	0.487	13:29:19.5	13:30:53.3	0	1m34s	+94	59°	38°
72	Tmp	185	0.853	13:30:17.9	13:31:36.9	0	1m19s	+79	57°	38°
73	Tmp	187	1.242	13:31:13.6	13:32:23.5	0	1m10s	+70	57°	38°
74	Tmp	189	1.515	13:31:55.8	13:32:57.2	0	1m01s	+61	57°	38°
75	Tmp	190	1.841	13:32:41.2	13:33:42.6	0	1m01s	+61	57°	38°
76	Tmp	192	2.080	13:33:19.1	13:34:18.3	0	59s	+59	56°	38°
77	Tmp	196	2.663	13:34:55.8	13:35:59.4	0	1m04s	+64	54°	38°
78	Tmp	199	3.567	13:36:38.9	13:37:30.2	0	51s	+51	49°	38°
79	Tmp	200	4.453	13:38:00.1	13:38:44.0	0	44s	+44	46°	39°
80	Tmp	203	4.998	13:39:01.1	13:39:35.6	0	35s	+35	46°	39°

Num 92 Pen 0 PCZ 2 Total PP 1920 Col. Final 39°





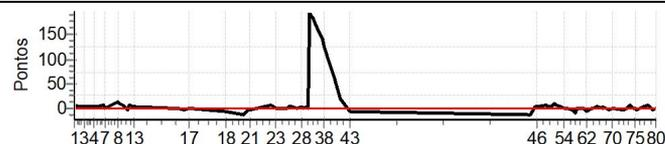
SALVADOR - BA - Mitsubishi MotorSports 2023

Performance Individual

PC	Tp	Trc	DistPC	Ideal	Passagem	Pen	Erro	Pontos	NoPC	AtePC
N u m	93	93 / Lucas Correia dos Santos / Lara Pereira Khoury								
		Cat / NL / Largada		LIGHT / 93 / 10:03:00						
		Salvador-BA				L200 TRITON SPORT HPE-S 2.4 D 4X				
PC	Tp	Trc	DistPC	Ideal	Passagem	Pen	Erro	Pontos	NoPC	AtePC
1	Tmp	2	0.217	10:43:28.9	10:43:35.8	0	7s	+7	36°	29°
2	Tmp	5	0.963	10:45:02.2	10:45:07.2	0	5s	+5	34°	37°
3	Tmp	7	1.734	10:46:31.6	10:46:34.5	0	3s	+3	26°	32°
4	Tmp	12	2.764	10:49:10.8	10:49:14.0	0	3s	+3	22°	29°
5	Tmp	14	3.244	10:50:20.3	10:50:24.9	0	5s	+5	22°	25°
6	Tmp	16	3.966	10:52:05.0	10:52:10.9	0	6s	+6	28°	25°
7	Tmp	18	4.281	10:52:53.5	10:52:55.3	0	2s	+2	16°	25°
8	Tmp	21	0.235	10:56:43.1	10:56:56.2	0	13s	+13	39°	24°
9	Tmp	21	0.582	10:57:17.8	10:57:29.2	0	11s	+11	39°	25°
10	Tmp	25	1.107	10:58:12.7	10:58:18.5	0	6s	+6	35°	25°
11	Tmp	28	1.842	10:59:43.1	10:59:41.6	0	2s	-2	22°	24°
12	Tmp	30	2.073	11:00:14.6	11:00:22.9	0	8s	+8	38°	25°
13	Tmp	34	2.567	11:01:24.4	11:01:27.1	0	3s	+3	26°	26°
14	Tmp	38	0.156	11:13:23.0	11:13:24.5	0	2s	+2	21°	23°
15	Tmp	38	0.786	11:14:38.6	11:14:41.0	0	2s	+2	18°	23°
16	Tmp	41	1.717	11:16:39.1	11:16:38.4	0	1s	-1	15°	23°
17	Tmp	43	2.587	11:18:25.2	11:18:26.7	0	2s	+2	18°	22°
18	Tmp	45	0.304	11:29:32.8	11:29:28.1	0	5s	-5	36°	23°
19	Tmp	50	1.496	11:34:45.2	11:34:33.0	0	12s	-12	41°	23°
20	Tmp	52	1.919	11:36:15.3	11:36:12.9	0	2s	-2	15°	22°
21	Tmp	53	2.144	11:36:47.0	11:36:44.0	0	3s	-3	21°	21°
22	Tmp	57	0.541	11:43:20.1	11:43:27.9	0	8s	+8	33°	22°
23	Tmp	59	1.174	11:44:39.3	11:44:39.0	0	0s	0	3°	22°
24	Tmp	65	2.453	11:47:53.2	11:47:54.3	0	1s	+1	8°	22°
25	Tmp	66	2.685	11:48:31.0	11:48:34.2	0	3s	+3	29°	22°
26	Tmp	69	3.056	11:49:37.6	11:49:40.4	0	3s	+3	23°	22°
27	Tmp	71	3.495	11:51:06.8	11:51:06.5	0	0s	0	4°	21°
28	Tmp	73	3.987	11:52:23.3	11:52:27.4	0	4s	+4	23°	21°
29	Tmp	74	4.168	11:52:45.1	11:52:45.2	0	0s	0	2°	20°
30	Tmp	77	4.548	11:53:58.7	11:54:01.6	0	3s	+3	20°	18°
31	Tmp	79	4.708	11:54:18.9	11:54:21.0	0	2s	+2	9°	19°
32	Tmp	81	4.896	11:54:56.4	11:58:13.5	0	3m17s	[+197]	60°	19°
33	Tmp	83	5.053	11:55:29.0	11:58:36.3	0	3m07s	[+187]	60°	19°
34	Tmp	83	5.190	11:55:49.5	11:58:54.9	0	3m05s	[+185]	60°	19°
35	Tmp	84	5.702	11:57:15.1	11:59:55.1	0	2m40s	[+160]	54°	19°
36	Tmp	85	5.858	11:57:43.8	12:00:17.8	0	2m34s	[+154]	53°	27°
37	Tmp	88	6.144	11:58:36.7	12:00:58.8	0	2m22s	[+142]	53°	32°
38	Tmp	91	6.398	11:59:25.0	12:01:29.6	0	2m05s	[+125]	52°	36°
39	Tmp	93	7.064	12:00:46.1	12:02:22.2	0	1m36s	[+96]	50°	39°
40	Tmp	96	7.692	12:02:19.5	12:03:25.7	0	1m06s	+66	48°	39°
41	Tmp	103	8.434	12:04:19.7	12:04:41.3	0	22s	+22	38°	36°
42	Tmp	111	9.126	12:06:54.3	12:06:48.8	0	6s	-6	20°	35°
43	Tmp	112	9.264	12:07:13.9	12:07:09.6	0	4s	-4	17°	34°
44	Tmp	118	0.839	13:01:52.0	13:01:41.2	0	11s	-11	38°	33°
45	Tmp	120	1.694	13:03:29.9	13:03:34.7	0	5s	+5	29°	33°
46	Tmp	122	1.963	13:04:02.9	13:04:05.7	0	3s	+3	21°	33°
47	Tmp	128	2.652	13:06:35.2	13:06:42.4	0	7s	+7	24°	33°
48	Tmp	129	2.965	13:07:09.5	13:07:12.9	0	3s	+3	19°	33°
49	Tmp	132	3.477	13:08:12.5	13:08:17.5	0	5s	+5	22°	32°
50	Tmp	134	3.736	13:08:43.8	13:08:51.0	0	7s	+7	27°	31°
51	Tmp	136	3.965	13:09:17.3	13:09:28.4	0	11s	+11	31°	28°
52	Tmp	137	4.163	13:09:44.9	13:09:51.6	0	7s	+7	24°	28°

PC	Tp	Trc	DistPC	Ideal	Passagem	Pen	Erro	Pontos	NoPC	AtePC
53	Tmp	142	4.786	13:11:23.4	13:11:27.3	0	4s	+4	19°	27°
54	Tmp	142	5.053	13:11:55.4	13:11:56.2	0	1s	+1	10°	27°
55	Tmp	143	5.309	13:12:28.0	13:12:28.7	0	1s	+1	8°	27°
56	Tmp	143	5.545	13:12:59.5	13:13:01.5	0	2s	+2	15°	27°
57	Tmp	146	0.116	13:14:33.9	13:14:31.4	0	3s	-3	15°	27°
58	Tmp	147	0.619	13:15:35.6	13:15:26.5	0	9s	-9	39°	27°
59	Tmp	150	0.854	13:16:02.6	13:16:03.0	0	0s	0	3°	27°
60	Tmp	155	1.579	13:17:30.2	13:17:32.1	0	2s	+2	15°	27°
61	Tmp	157	1.766	13:17:51.8	13:17:52.4	0	1s	+1	11°	23°
62	Tmp	159	2.216	13:18:54.8	13:18:50.1	0	5s	-5	31°	23°
63	Tmp	161	2.906	13:20:17.5	13:20:17.3	0	0s	0	7°	23°
64	Tmp	163	3.209	13:20:54.6	13:20:55.3	0	1s	+1	14°	23°
65	Tmp	165	3.658	13:21:45.0	13:21:48.3	0	3s	+3	20°	23°
66	Tmp	165	4.098	13:22:25.7	13:22:29.1	0	3s	+3	24°	23°
67	Tmp	169	4.753	13:23:43.2	13:23:45.2	0	2s	+2	23°	23°
68	Tmp	170	4.982	13:24:04.4	13:24:09.5	0	5s	+5	32°	23°
69	Tmp	175	6.038	13:26:01.2	13:25:59.4	0	2s	-2	24°	23°
70	Tmp	175	6.412	13:26:42.0	13:26:43.0	0	1s	+1	9°	23°
71	Tmp	182	0.487	13:30:19.5	13:30:18.6	0	1s	-1	3°	21°
72	Tmp	185	0.853	13:31:17.9	13:31:19.2	0	1s	+1	3°	21°
73	Tmp	187	1.242	13:32:13.6	13:32:21.2	0	8s	+8	35°	21°
74	Tmp	189	1.515	13:32:55.8	13:32:56.0	0	0s	0	4°	21°
75	Tmp	190	1.841	13:33:41.2	13:33:41.5	0	0s	0	3°	21°
76	Tmp	192	2.080	13:34:19.1	13:34:17.4	0	2s	-2	15°	21°
77	Tmp	196	2.663	13:35:55.8	13:36:00.6	0	5s	+5	20°	21°
78	Tmp	199	3.567	13:37:38.9	13:37:44.5	0	6s	+6	26°	20°
79	Tmp	200	4.453	13:39:00.1	13:38:58.6	0	2s	-2	15°	19°
80	Tmp	203	4.998	13:40:01.1	13:40:01.0	0	0s	0	3°	19°

Num	93	Pen	0	PCZ	8	Total PP	354	Col. Final	19°
-----	----	-----	---	-----	---	----------	-----	------------	-----





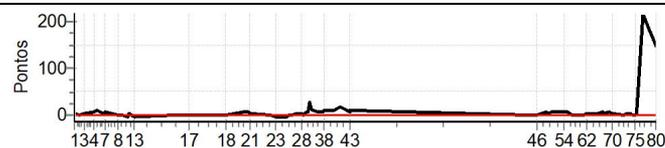
SALVADOR - BA - Mitsubishi MotorSports 2023

Performance Individual

PC	Tp	Trc	DistPC	Ideal	Passagem	Pen	Erro	Pontos	NoPC	AtePC
N u m	95	95 / Wellington Chaves da Silva / Kaic Oliveira Pinto Silva								
		Cat / NL / Largada		LIGHT / 95 / 10:05:00						
		Salvador-BA				L200 TRITON SPORT HPE-S 2.4 D AT				
PC	Tp	Trc	DistPC	Ideal	Passagem	Pen	Erro	Pontos	NoPC	AtePC
1	Tmp	2	0.217	10:45:28.9	10:45:35.1	0	6s	+6	31°	25°
2	Tmp	5	0.963	10:47:02.2	10:47:05.0	0	3s	+3	28°	27°
3	Tmp	7	1.734	10:48:31.6	10:48:35.9	0	4s	+4	30°	28°
4	Tmp	12	2.764	10:51:10.8	10:51:18.1	0	7s	+7	30°	31°
5	Tmp	14	3.244	10:52:20.3	10:52:31.2	0	11s	+11	33°	28°
6	Tmp	16	3.966	10:54:05.0	10:54:10.4	0	5s	+5	25°	27°
7	Tmp	18	4.281	10:54:53.5	10:55:01.1	0	8s	+8	30°	28°
8	Tmp	21	0.235	10:58:43.1	10:58:45.3	0	2s	+2	13°	26°
9	Tmp	21	0.582	10:59:17.8	10:59:18.0	0	0s	0	8°	22°
10	Tmp	25	1.107	11:00:12.7	11:00:14.4	0	2s	+2	21°	21°
11	Tmp	28	1.842	11:01:43.1	11:01:42.6	0	1s	-1	8°	20°
12	Tmp	30	2.073	11:02:14.6	11:02:20.9	0	6s	+6	33°	21°
13	Tmp	34	2.567	11:03:24.4	11:03:23.9	0	1s	-1	9°	20°
14	Tmp	38	0.156	11:15:23.0	11:15:22.6	0	0s	0	2°	19°
15	Tmp	38	0.786	11:16:38.6	11:16:40.0	0	1s	+1	10°	19°
16	Tmp	41	1.717	11:18:39.1	11:18:39.4	0	0s	0	7°	18°
17	Tmp	43	2.587	11:20:25.2	11:20:25.3	0	0s	0	4°	17°
18	Tmp	45	0.304	11:31:32.8	11:31:32.7	0	0s	0	2°	16°
19	Tmp	50	1.496	11:36:45.2	11:36:52.4	0	7s	+7	31°	15°
20	Tmp	52	1.919	11:38:15.3	11:38:23.6	0	8s	+8	29°	17°
21	Tmp	53	2.144	11:38:47.0	11:38:53.4	0	6s	+6	29°	17°
22	Tmp	57	0.541	11:45:20.1	11:45:20.8	0	1s	+1	15°	17°
23	Tmp	59	1.174	11:46:39.3	11:46:38.8	0	1s	-1	20°	17°
24	Tmp	65	2.453	11:49:53.2	11:49:51.6	0	2s	-2	14°	17°
25	Tmp	66	2.685	11:50:31.0	11:50:33.0	0	2s	+2	19°	17°
26	Tmp	69	3.056	11:51:37.6	11:51:39.6	0	2s	+2	14°	17°
27	Tmp	71	3.495	11:53:06.8	11:53:10.3	0	4s	+4	27°	17°
28	Tmp	73	3.987	11:54:23.3	11:54:28.7	0	5s	+5	26°	17°
29	Tmp	74	4.168	11:54:45.1	11:54:48.3	0	3s	+3	21°	17°
30	Tmp	77	4.548	11:55:58.7	11:56:05.9	0	7s	+7	32°	16°
31	Tmp	79	4.708	11:56:18.9	11:56:26.7	0	8s	+8	30°	17°
32	Tmp	81	4.896	11:56:56.4	11:57:25.0	0	29s	[+29]	33°	18°
33	Tmp	83	5.053	11:57:29.0	11:57:42.6	0	14s	[+14]	28°	18°
34	Tmp	83	5.190	11:57:49.5	11:58:02.7	0	13s	[+13]	27°	17°
35	Tmp	84	5.702	11:59:15.1	11:59:22.8	0	8s	+8	23°	17°
36	Tmp	85	5.858	11:59:43.8	11:59:52.4	0	9s	+9	25°	16°
37	Tmp	88	6.144	12:00:36.7	12:00:44.5	0	8s	+8	28°	16°
38	Tmp	91	6.398	12:01:25.0	12:01:36.7	0	12s	+12	31°	16°
39	Tmp	93	7.064	12:02:46.1	12:02:56.8	0	11s	+11	34°	16°
40	Tmp	96	7.692	12:04:19.5	12:04:30.9	0	11s	+11	34°	17°
41	Tmp	103	8.434	12:06:19.7	12:06:39.6	0	20s	[+20]	36°	19°
42	Tmp	111	9.126	12:08:54.3	12:09:03.7	0	9s	+9	23°	19°
43	Tmp	112	9.264	12:09:13.9	12:09:25.0	0	11s	+11	31°	19°
44	Tmp	118	0.839	13:03:52.0	13:03:55.3	0	3s	+3	18°	19°
45	Tmp	120	1.694	13:05:29.9	13:05:32.9	0	3s	+3	19°	17°
46	Tmp	122	1.963	13:06:02.9	13:06:05.6	0	3s	+3	20°	17°
47	Tmp	128	2.652	13:08:35.2	13:08:44.5	0	9s	+9	31°	17°
48	Tmp	129	2.965	13:09:09.5	13:09:15.6	0	6s	+6	24°	17°
49	Tmp	132	3.477	13:10:12.5	13:10:19.2	0	7s	+7	27°	18°
50	Tmp	134	3.736	13:10:43.8	13:10:52.5	0	9s	+9	32°	18°
51	Tmp	136	3.965	13:11:17.3	13:11:26.7	0	9s	+9	29°	18°
52	Tmp	137	4.163	13:11:44.9	13:11:53.3	0	8s	+8	26°	18°

PC	Tp	Trc	DistPC	Ideal	Passagem	Pen	Erro	Pontos	NoPC	AtePC
53	Tmp	142	4.786	13:13:23.4	13:13:32.5	0	9s	+9	33°	18°
54	Tmp	142	5.053	13:13:55.4	13:14:04.3	0	9s	+9	30°	18°
55	Tmp	143	5.309	13:14:28.0	13:14:37.0	0	9s	+9	29°	19°
56	Tmp	143	5.545	13:14:59.5	13:15:09.4	0	10s	+10	29°	19°
57	Tmp	146	0.116	13:16:33.9	13:16:35.6	0	2s	+2	9°	19°
58	Tmp	147	0.619	13:17:35.6	13:17:37.5	0	2s	+2	23°	18°
59	Tmp	150	0.854	13:18:02.6	13:18:05.4	0	3s	+3	25°	18°
60	Tmp	155	1.579	13:19:30.2	13:19:33.5	0	3s	+3	23°	18°
61	Tmp	157	1.766	13:19:51.8	13:19:55.2	0	3s	+3	24°	18°
62	Tmp	159	2.216	13:20:54.8	13:20:59.5	0	5s	+5	30°	18°
63	Tmp	161	2.906	13:22:17.5	13:22:22.4	0	5s	+5	34°	18°
64	Tmp	163	3.209	13:22:54.6	13:22:59.8	0	5s	+5	35°	18°
65	Tmp	165	3.658	13:23:45.0	13:23:50.8	0	6s	+6	34°	18°
66	Tmp	165	4.098	13:24:25.7	13:24:31.7	0	6s	+6	34°	18°
67	Tmp	169	4.753	13:25:43.2	13:25:51.2	0	8s	+8	42°	18°
68	Tmp	170	4.982	13:26:04.4	13:26:10.3	0	6s	+6	35°	18°
69	Tmp	175	6.038	13:28:01.2	13:28:08.2	0	7s	+7	38°	18°
70	Tmp	175	6.412	13:28:42.0	13:28:48.4	0	6s	+6	37°	18°
71	Tmp	182	0.487	13:32:19.5	13:32:21.8	0	2s	+2	9°	19°
72	Tmp	185	0.853	13:33:17.9	13:33:21.9	0	4s	+4	22°	19°
73	Tmp	187	1.242	13:34:13.6	13:34:17.1	0	4s	+4	18°	19°
74	Tmp	189	1.515	13:34:55.8	13:34:58.0	0	2s	+2	20°	19°
75	Tmp	190	1.841	13:35:41.2	13:35:43.0	0	2s	+2	15°	19°
76	Tmp	192	2.080	13:36:19.1	13:36:24.0	0	5s	+5	32°	20°
77	Tmp	196	2.663	13:37:55.8	13:41:33.8	0	3m38s	[+218]	60°	20°
78	Tmp	199	3.567	13:39:38.9	13:42:48.3	0	3m09s	[+189]	60°	19°
79	Tmp	200	4.453	13:41:00.1	13:43:46.5	0	2m46s	[+166]	59°	20°
80	Tmp	203	4.998	13:42:01.1	13:44:29.2	0	2m28s	[+148]	59°	20°

Num	95	Pen	0	PCZ	5	Total PP	372	Col. Final	20°
-----	----	-----	---	-----	---	----------	-----	------------	-----





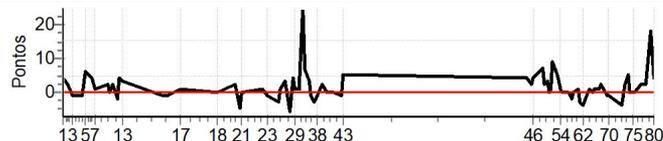
SALVADOR - BA - Mitsubishi MotorSports 2023

Performance Individual

PC	Tp	Trc	DistPC	Ideal	Passagem	Pen	Erro	Pontos	NoPC	AtePC
N u m	96	96 / Bruno Santos Lochetta Massoni / Alexandre José de Jesus								
		Cat / NL / Largada		LIGHT / 96 / 10:06:00						
		Salvador-BA			PAJERO SPORT HPE-S 2.4 DI-D 4X4					
PC	Tp	Trc	DistPC	Ideal	Passagem	Pen	Erro	Pontos	NoPC	AtePC
1	Tmp	2	0.217	10:46:28.9	10:46:33.1	0	4s	+4	24°	19°
2	Tmp	5	0.963	10:48:02.2	10:48:04.6	0	2s	+2	19°	23°
3	Tmp	7	1.734	10:49:31.6	10:49:30.2	0	1s	-1	11°	18°
4	Tmp	12	2.764	10:52:10.8	10:52:10.1	0	1s	-1	10°	14°
5	Tmp	14	3.244	10:53:20.3	10:53:26.3	0	6s	[+6]	24°	16°
6	Tmp	16	3.966	10:55:05.0	10:55:09.4	0	4s	+4	24°	18°
7	Tmp	18	4.281	10:55:53.5	10:55:54.8	0	1s	+1	8°	15°
8	Tmp	21	0.235	10:59:43.1	10:59:45.5	0	2s	+2	12°	15°
9	Tmp	21	0.582	11:00:17.8	11:00:17.9	0	0s	0	7°	13°
10	Tmp	25	1.107	11:01:12.7	11:01:15.1	0	2s	+2	20°	13°
11	Tmp	28	1.842	11:02:43.1	11:02:41.5	0	2s	-2	21°	14°
12	Tmp	30	2.073	11:03:14.6	11:03:19.0	0	4s	+4	28°	16°
13	Tmp	34	2.567	11:04:24.4	11:04:27.7	0	3s	+3	25°	17°
14	Tmp	38	0.156	11:16:23.0	11:16:22.0	0	1s	-1	9°	15°
15	Tmp	38	0.786	11:17:38.6	11:17:37.5	0	1s	-1	9°	14°
16	Tmp	41	1.717	11:19:39.1	11:19:39.1	0	0s	0	6°	12°
17	Tmp	43	2.587	11:21:25.2	11:21:26.4	0	1s	+1	8°	11°
18	Tmp	45	0.304	11:32:32.8	11:32:32.9	0	0s	0	1°	11°
19	Tmp	50	1.496	11:37:45.2	11:37:47.2	0	2s	+2	8°	10°
20	Tmp	52	1.919	11:39:15.3	11:39:10.8	0	5s	-5	24°	11°
21	Tmp	53	2.144	11:39:47.0	11:39:47.0	0	0s	0	2°	11°
22	Tmp	57	0.541	11:46:20.1	11:46:21.4	0	1s	+1	14°	10°
23	Tmp	59	1.174	11:47:39.3	11:47:38.2	0	1s	-1	19°	9°
24	Tmp	65	2.453	11:50:53.2	11:50:50.4	0	3s	-3	23°	10°
25	Tmp	66	2.685	11:51:31.0	11:51:32.0	0	1s	+1	9°	10°
26	Tmp	69	3.056	11:52:37.6	11:52:40.3	0	3s	+3	22°	11°
27	Tmp	71	3.495	11:54:06.8	11:54:01.2	0	6s	-6	34°	11°
28	Tmp	73	3.987	11:55:23.3	11:55:27.2	0	4s	+4	22°	12°
29	Tmp	74	4.168	11:55:45.1	11:55:46.1	0	1s	+1	10°	11°
30	Tmp	77	4.548	11:56:58.7	11:57:00.1	0	1s	+1	5°	11°
31	Tmp	79	4.708	11:57:18.9	11:57:23.2	0	4s	+4	18°	11°
32	Tmp	81	4.896	11:57:56.4	11:58:21.8	0	25s	[+25]	31°	11°
33	Tmp	83	5.053	11:58:29.0	11:58:40.2	0	11s	[+11]	26°	11°
34	Tmp	83	5.190	11:58:49.5	11:58:56.2	0	7s	[+7]	18°	11°
35	Tmp	84	5.702	12:00:15.1	12:00:18.3	0	3s	+3	13°	11°
36	Tmp	85	5.858	12:00:43.8	12:00:43.1	0	1s	-1	7°	11°
37	Tmp	88	6.144	12:01:36.7	12:01:33.5	0	3s	-3	19°	11°
38	Tmp	91	6.398	12:02:25.0	12:02:24.5	0	1s	-1	4°	10°
39	Tmp	93	7.064	12:03:46.1	12:03:48.5	0	2s	+2	20°	10°
40	Tmp	96	7.692	12:05:19.5	12:05:19.3	0	0s	0	4°	10°
41	Tmp	103	8.434	12:07:19.7	12:07:19.5	0	0s	0	4°	9°
42	Tmp	111	9.126	12:09:54.3	12:09:53.4	0	1s	-1	4°	8°
43	Tmp	112	9.264	12:10:13.9	12:10:18.7	0	5s	[+5]	21°	8°
44	Tmp	118	0.839	13:04:52.0	13:04:55.5	0	4s	+4	27°	8°
45	Tmp	120	1.694	13:06:29.9	13:06:31.9	0	2s	+2	15°	7°
46	Tmp	122	1.963	13:07:02.9	13:07:06.8	0	4s	+4	27°	8°
47	Tmp	128	2.652	13:09:35.2	13:09:42.5	0	7s	[+7]	23°	10°
48	Tmp	129	2.965	13:10:09.5	13:10:11.3	0	2s	+2	14°	10°
49	Tmp	132	3.477	13:11:12.5	13:11:15.7	0	3s	+3	17°	10°
50	Tmp	134	3.736	13:11:43.8	13:11:44.2	0	0s	0	1°	10°
51	Tmp	136	3.965	13:12:17.3	13:12:18.3	0	1s	+1	11°	10°
52	Tmp	137	4.163	13:12:44.9	13:12:54.1	0	9s	[+9]	27°	10°

PC	Tp	Trc	DistPC	Ideal	Passagem	Pen	Erro	Pontos	NoPC	AtePC
53	Tmp	142	4.786	13:14:23.4	13:14:28.2	0	5s	+5	22°	11°
54	Tmp	142	5.053	13:14:55.4	13:14:56.3	0	1s	+1	9°	11°
55	Tmp	143	5.309	13:15:28.0	13:15:28.4	0	0s	0	4°	11°
56	Tmp	143	5.545	13:15:59.5	13:15:59.8	0	0s	0	3°	11°
57	Tmp	146	0.116	13:17:33.9	13:17:34.2	0	0s	0	2°	7°
58	Tmp	147	0.619	13:18:35.6	13:18:33.5	0	2s	-2	22°	7°
59	Tmp	150	0.854	13:19:02.6	13:19:02.2	0	0s	0	2°	7°
60	Tmp	155	1.579	13:20:30.2	13:20:31.1	0	1s	+1	11°	7°
61	Tmp	157	1.766	13:20:51.8	13:20:49.3	0	3s	-3	23°	7°
62	Tmp	159	2.216	13:21:54.8	13:21:51.2	0	4s	-4	28°	8°
63	Tmp	161	2.906	13:23:17.5	13:23:17.3	0	0s	0	6°	8°
64	Tmp	163	3.209	13:23:54.6	13:23:55.3	0	1s	+1	13°	8°
65	Tmp	165	3.658	13:24:45.0	13:24:44.9	0	0s	0	4°	8°
66	Tmp	165	4.098	13:25:25.7	13:25:26.5	0	1s	+1	15°	8°
67	Tmp	169	4.753	13:26:43.2	13:26:44.2	0	1s	+1	12°	8°
68	Tmp	170	4.982	13:27:04.4	13:27:06.7	0	2s	+2	17°	8°
69	Tmp	175	6.038	13:29:01.2	13:29:00.6	0	1s	-1	10°	8°
70	Tmp	175	6.412	13:29:42.0	13:29:41.2	0	1s	-1	8°	8°
71	Tmp	182	0.487	13:33:19.5	13:33:15.9	0	4s	-4	22°	8°
72	Tmp	185	0.853	13:34:17.9	13:34:19.7	0	2s	+2	10°	8°
73	Tmp	187	1.242	13:35:13.6	13:35:18.8	0	5s	+5	25°	9°
74	Tmp	189	1.515	13:35:55.8	13:35:56.0	0	0s	0	3°	9°
75	Tmp	190	1.841	13:36:41.2	13:36:41.5	0	0s	0	2°	9°
76	Tmp	192	2.080	13:37:19.1	13:37:18.8	0	0s	0	2°	9°
77	Tmp	196	2.663	13:38:55.8	13:38:58.0	0	2s	+2	13°	9°
78	Tmp	199	3.567	13:40:38.9	13:40:41.2	0	2s	+2	8°	7°
79	Tmp	200	4.453	13:42:00.1	13:42:18.4	0	18s	[+18]	39°	9°
80	Tmp	203	4.998	13:43:01.1	13:43:05.0	0	4s	+4	28°	9°

Num	96	Pen	0	PCZ	16	Total PP	130	Col. Final	9°
-----	----	-----	---	-----	----	----------	-----	------------	----





SALVADOR - BA - Mitsubishi MotorSports 2023

Performance Individual

PC	Tp	Trc	DistPC	Ideal	Passagem	Pen	Erro	Pontos	NoPC	AtePC	PC	Tp	Trc	DistPC	Ideal	Passagem	Pen	Erro	Pontos	NoPC	AtePC					
N u m	98	98 / Thiago Bispo dos Santos / Thais Pereira Santos Bispo										53	Tmp	142	4.786	13:40:23.4	13:40:37.3	0	14s	+14	35°	53°				
		Cat / NL / Largada		LIGHT / 122 / 10:32:00								54	Tmp	142	5.053	13:40:55.4	13:41:12.7	0	17s	+17	37°	52°				
	49°	Salvador-BA				L200 TRITON 3.2 DIESEL A/T						55	Tmp	143	5.309	13:41:28.0	13:41:45.3	0	17s	+17	36°	50°				
PC	Tp	Trc	DistPC	Ideal	Passagem	Pen	Erro	Pontos	NoPC	AtePC	PC	Tp	Trc	DistPC	Ideal	Passagem	Pen	Erro	Pontos	NoPC	AtePC					
1	Tmp	2	0.217	11:12:28.9	11:12:49.2	0	20s	+20	58°	50°	56	Tmp	143	5.545	13:41:59.5	13:42:16.9	0	17s	+17	35°	50°					
2	Tmp	5	0.963	11:14:02.2	11:14:23.6	0	21s	+21	52°	50°	57	Tmp	146	0.116	13:43:33.9	13:43:20.6	0	13s	-13	38°	50°					
3	Tmp	7	1.734	11:15:31.6	11:15:59.9	0	28s	+28	52°	54°	58	Tmp	147	0.619	13:44:35.6	13:44:47.4	0	12s	+12	41°	50°					
4	Tmp	12	2.764	11:18:10.8	11:18:26.2	0	15s	+15	39°	51°	59	Tmp	150	0.854	13:45:02.6	13:45:22.3	0	20s	+20	46°	50°					
5	Tmp	14	3.244	11:19:20.3	11:20:03.3	0	43s	+43	45°	47°	60	Tmp	155	1.579	13:46:30.2	13:46:54.2	0	24s	+24	46°	49°					
6	Tmp	16	3.966	11:21:05.0	11:21:39.4	0	34s	+34	39°	45°	61	Tmp	157	1.766	13:46:51.8	13:47:15.5	0	24s	+24	47°	49°					
7	Tmp	18	4.281	11:21:53.5	11:22:16.6	0	23s	+23	36°	43°	62	Tmp	159	2.216	13:47:54.8	13:48:13.7	0	19s	+19	45°	49°					
8	Tmp	21	0.235	11:25:43.1	11:26:04.1	0	21s	+21	43°	40°	63	Tmp	161	2.906	13:49:17.5	13:49:33.9	0	16s	+16	44°	49°					
9	Tmp	21	0.582	11:26:17.8	11:26:52.2	0	34s	+34	46°	40°	64	Tmp	163	3.209	13:49:54.6	13:50:07.8	0	13s	+13	42°	49°					
10	Tmp	25	1.107	11:27:12.7	11:28:02.6	0	50s	+50	50°	42°	65	Tmp	165	3.658	13:50:45.0	13:51:00.3	0	15s	+15	43°	49°					
11	Tmp	28	1.842	11:28:43.1	11:29:44.3	0	1m01s	+61	53°	48°	66	Tmp	165	4.098	13:51:25.7	13:51:44.1	0	18s	+18	46°	49°					
12	Tmp	30	2.073	11:29:14.6	11:30:23.8	0	1m09s	[+69]	53°	48°	67	Tmp	169	4.753	13:52:43.2	13:52:58.3	0	15s	+15	47°	49°					
13	Tmp	34	2.567	11:30:24.4	11:31:30.5	0	1m06s	+66	53°	48°	68	Tmp	170	4.982	13:53:04.4	13:53:25.7	0	21s	+21	48°	49°					
14	Tmp	38	0.156	11:42:23.0	11:42:43.2	0	20s	+20	43°	49°	69	Tmp	175	6.038	13:55:01.2	13:55:17.5	0	16s	+16	46°	49°					
15	Tmp	38	0.786	11:43:38.6	11:44:01.9	0	23s	+23	48°	48°	70	Tmp	175	6.412	13:55:42.0	13:55:53.3	0	11s	+11	44°	49°					
16	Tmp	41	1.717	11:45:39.1	11:46:01.5	0	22s	+22	52°	47°	71	Tmp	182	0.487	13:59:19.5	13:59:24.6	0	5s	+5	26°	50°					
17	Tmp	43	2.587	11:47:25.2	11:48:04.6	0	39s	+39	54°	48°	72	Tmp	185	0.853	14:00:17.9	14:00:34.0	0	16s	+16	44°	50°					
18	Tmp	45	0.304	11:58:32.8	11:58:36.1	0	3s	+3	24°	48°	73	Tmp	187	1.242	14:01:13.6	14:01:34.8	0	21s	+21	49°	50°					
19	Tmp	50	1.496	12:03:45.2	12:03:52.5	0	7s	+7	30°	48°	74	Tmp	189	1.515	14:01:55.8	14:02:17.7	0	22s	+22	48°	50°					
20	Tmp	52	1.919	12:05:15.3	12:05:30.9	0	16s	+16	40°	48°	75	Tmp	190	1.841	14:02:41.2	14:03:05.6	0	24s	+24	48°	49°					
21	Tmp	53	2.144	12:05:47.0	12:06:26.8	0	40s	+40	53°	47°	76	Tmp	192	2.080	14:03:19.1	14:03:45.5	0	26s	+26	48°	49°					
22	Tmp	57	0.541	12:12:20.1	12:12:46.0	0	26s	+26	54°	48°	77	Tmp	196	2.663	14:04:55.8	14:05:27.2	0	31s	+31	44°	49°					
23	Tmp	59	1.174	12:13:39.3	12:14:15.1	0	36s	+36	53°	49°	78	Tmp	199	3.567	14:06:38.9	14:07:23.1	0	44s	+44	47°	49°					
24	Tmp	65	2.453	12:16:53.2	12:17:24.4	0	31s	+31	54°	48°	79	Tmp	200	4.453	14:08:00.1	14:08:48.4	0	48s	+48	47°	49°					
25	Tmp	66	2.685	12:17:31.0	12:17:57.0	0	26s	+26	54°	47°	80	Tmp	203	4.998	14:09:01.1	14:09:39.9	0	39s	+39	47°	49°					
26	Tmp	69	3.056	12:18:37.6	12:19:07.3	0	30s	+30	54°	47°	<table border="1" style="margin: auto;"> <tr> <td>Num</td><td>98</td><td>Pen</td><td>0</td><td>PCZ</td><td>0</td><td>Total PP</td><td>4587</td><td>Col. Final</td><td>49°</td> </tr> </table>						Num	98	Pen	0	PCZ	0	Total PP	4587	Col. Final	49°
Num	98	Pen	0	PCZ	0	Total PP	4587	Col. Final	49°																	
27	Tmp	71	3.495	12:20:06.8	12:20:34.4	0	28s	+28	48°	46°																
28	Tmp	73	3.987	12:21:23.3	12:21:41.2	0	18s	+18	45°	46°																
29	Tmp	74	4.168	12:21:45.1	12:22:03.5	0	18s	+18	43°	46°																
30	Tmp	77	4.548	12:22:58.7	12:23:23.7	0	25s	+25	46°	45°																
31	Tmp	79	4.708	12:23:18.9	12:23:45.0	0	26s	+26	47°	44°																
32	Tmp	81	4.896	12:23:56.4	12:24:15.5	0	19s	+19	27°	42°																
33	Tmp	83	5.053	12:24:29.0	12:24:39.7	0	11s	+11	25°	42°																
34	Tmp	83	5.190	12:24:49.5	12:25:00.2	0	11s	+11	25°	42°																
35	Tmp	84	5.702	12:26:15.1	12:28:48.1	0	2m33s	[+153]	53°	42°																
36	Tmp	85	5.858	12:26:43.8	12:29:10.8	0	2m27s	[+147]	52°	41°																
37	Tmp	88	6.144	12:27:36.7	12:30:03.5	0	2m27s	[+147]	55°	41°																
38	Tmp	91	6.398	12:28:25.0	12:30:37.4	0	2m12s	[+132]	55°	42°																
39	Tmp	93	7.064	12:29:46.1	12:31:43.2	0	1m57s	[+117]	54°	43°																
40	Tmp	96	7.692	12:31:19.5	12:32:59.6	0	1m40s	[+100]	54°	43°																
41	Tmp	103	8.434	12:33:19.7	12:34:35.1	0	1m15s	[+75]	51°	42°																
42	Tmp	111	9.126	12:35:54.3	12:36:19.4	0	25s	+25	39°	42°																
43	Tmp	112	9.264	12:36:13.9	12:36:42.2	0	28s	+28	39°	42°																
44	Tmp	118	0.839	13:30:52.0	13:00:48.8	0	30m03s	-600	66°	46°																
45	Tmp	120	1.694	13:32:29.9	13:02:34.6	0	29m55s	-600	66°	48°																
46	Tmp	122	1.963	13:33:02.9	13:06:09.0	0	26m54s	-600	66°	49°																
47	Tmp	128	2.652	13:35:35.2	13:09:58.2	0	25m37s	-600	64°	51°																
48	Tmp	129	2.965	13:36:09.5	13:10:40.0	0	25m30s	-600	64°	53°																
49	Tmp	132	3.477	13:37:12.5	13:37:23.9	0	11s	+11	35°	53°																
50	Tmp	134	3.736	13:37:43.8	13:38:03.0	0	19s	+19	37°	53°																
51	Tmp	136	3.965	13:38:17.3	13:38:34.6	0	17s	+17	36°	53°																
52	Tmp	137	4.163	13:38:44.9	13:39:03.3	0	18s	+18	37°	53°																





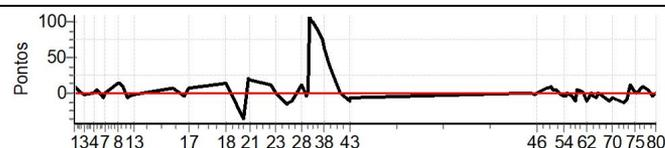
SALVADOR - BA - Mitsubishi MotorSports 2023

Performance Individual

PC	Tp	Trc	DistPC	Ideal	Passagem	Pen	Erro	Pontos	NoPC	AtePC
N u m	99	99 / Rafael Lapa Mattos / Camila B Soares								
		Cat / NL / Largada		LIGHT / 99 / 10:09:00						
		Salvador-BA				Pajero Sport				
PC	Tp	Trc	DistPC	Ideal	Passagem	Pen	Erro	Pontos	NoPC	AtePC
1	Tmp	2	0.217	10:49:28.9	10:49:38.8	0	10s	+10	49°	42°
2	Tmp	5	0.963	10:51:02.2	10:51:04.1	0	2s	+2	18°	24°
3	Tmp	7	1.734	10:52:31.6	10:52:30.5	0	1s	-1	10°	19°
4	Tmp	12	2.764	10:55:10.8	10:55:11.5	0	1s	+1	9°	16°
5	Tmp	14	3.244	10:56:20.3	10:56:26.5	0	6s	+6	23°	20°
6	Tmp	16	3.966	10:58:05.0	10:57:59.1	0	6s	-6	27°	23°
7	Tmp	18	4.281	10:58:53.5	10:58:53.2	0	0s	0	2°	20°
8	Tmp	21	0.235	11:02:43.1	11:02:58.0	0	15s	+15	41°	23°
9	Tmp	21	0.582	11:03:17.8	11:03:32.9	0	15s	+15	41°	24°
10	Tmp	25	1.107	11:04:12.7	11:04:22.7	0	10s	+10	38°	27°
11	Tmp	28	1.842	11:05:43.1	11:05:37.4	0	6s	-6	36°	25°
12	Tmp	30	2.073	11:06:14.6	11:06:10.4	0	4s	-4	27°	24°
13	Tmp	34	2.567	11:07:24.4	11:07:23.5	0	1s	-1	8°	24°
14	Tmp	38	0.156	11:19:23.0	11:19:29.6	0	7s	+7	30°	26°
15	Tmp	38	0.786	11:20:38.6	11:20:41.4	0	3s	+3	23°	26°
16	Tmp	41	1.717	11:22:39.1	11:22:36.1	0	3s	-3	25°	26°
17	Tmp	43	2.587	11:24:25.2	11:24:32.4	0	7s	+7	34°	26°
18	Tmp	45	0.304	11:35:32.8	11:35:47.0	0	14s	+14	44°	28°
19	Tmp	50	1.496	11:40:45.2	11:40:08.9	0	36s	-36	53°	29°
20	Tmp	52	1.919	11:42:15.3	11:42:35.1	0	20s	+20	45°	28°
21	Tmp	53	2.144	11:42:47.0	11:43:05.2	0	18s	+18	45°	31°
22	Tmp	57	0.541	11:49:20.1	11:49:33.5	0	13s	+13	41°	31°
23	Tmp	59	1.174	11:50:39.3	11:50:40.7	0	1s	+1	18°	31°
24	Tmp	65	2.453	11:53:53.2	11:53:37.3	0	16s	-16	46°	30°
25	Tmp	66	2.685	11:54:31.0	11:54:18.4	0	13s	-13	47°	30°
26	Tmp	69	3.056	11:55:37.6	11:55:27.4	0	10s	-10	44°	31°
27	Tmp	71	3.495	11:57:06.8	11:57:06.6	0	0s	0	3°	30°
28	Tmp	73	3.987	11:58:23.3	11:58:36.3	0	13s	+13	39°	30°
29	Tmp	74	4.168	11:58:45.1	11:58:53.5	0	8s	+8	32°	30°
30	Tmp	77	4.548	11:59:58.7	11:59:55.5	0	3s	-3	19°	28°
31	Tmp	79	4.708	12:00:18.9	12:00:21.6	0	3s	+3	14°	28°
32	Tmp	81	4.896	12:00:56.4	12:02:46.7	0	1m50s	[+110]	53°	27°
33	Tmp	83	5.053	12:01:29.0	12:03:09.4	0	1m40s	[+100]	51°	29°
34	Tmp	83	5.190	12:01:49.5	12:03:30.7	0	1m41s	[+101]	51°	29°
35	Tmp	84	5.702	12:03:15.1	12:04:44.3	0	1m29s	[+89]	45°	28°
36	Tmp	85	5.858	12:03:43.8	12:05:08.3	0	1m25s	[+85]	43°	31°
37	Tmp	88	6.144	12:04:36.7	12:05:52.1	0	1m15s	[+75]	44°	33°
38	Tmp	91	6.398	12:05:25.0	12:06:28.6	0	1m04s	[+64]	42°	32°
39	Tmp	93	7.064	12:06:46.1	12:07:27.1	0	41s	[+41]	38°	33°
40	Tmp	96	7.692	12:08:19.5	12:08:43.4	0	24s	+24	38°	33°
41	Tmp	103	8.434	12:10:19.7	12:10:19.4	0	0s	0	3°	31°
42	Tmp	111	9.126	12:12:54.3	12:12:43.0	0	11s	-11	26°	30°
43	Tmp	112	9.264	12:13:13.9	12:13:06.9	0	7s	-7	26°	30°
44	Tmp	118	0.839	13:07:52.0	13:07:51.6	0	0s	0	1°	30°
45	Tmp	120	1.694	13:09:29.9	13:09:29.1	0	1s	-1	4°	30°
46	Tmp	122	1.963	13:10:02.9	13:10:04.0	0	1s	+1	7°	29°
47	Tmp	128	2.652	13:12:35.2	13:12:43.0	0	8s	+8	28°	29°
48	Tmp	129	2.965	13:13:09.5	13:13:17.4	0	8s	+8	30°	29°
49	Tmp	132	3.477	13:14:12.5	13:14:21.7	0	9s	+9	33°	27°
50	Tmp	134	3.736	13:14:43.8	13:14:50.2	0	6s	+6	25°	27°
51	Tmp	136	3.965	13:15:17.3	13:15:22.4	0	5s	+5	21°	27°
52	Tmp	137	4.163	13:15:44.9	13:15:51.3	0	6s	+6	22°	27°

PC	Tp	Trc	DistPC	Ideal	Passagem	Pen	Erro	Pontos	NoPC	AtePC
53	Tmp	142	4.786	13:17:23.4	13:17:22.6	0	1s	-1	8°	26°
54	Tmp	142	5.053	13:17:55.4	13:17:52.1	0	3s	-3	20°	26°
55	Tmp	143	5.309	13:18:28.0	13:18:24.3	0	4s	-4	24°	26°
56	Tmp	143	5.545	13:18:59.5	13:19:00.3	0	1s	+1	6°	26°
57	Tmp	146	0.116	13:20:33.9	13:20:28.9	0	5s	-5	21°	26°
58	Tmp	147	0.619	13:21:35.6	13:21:23.2	0	12s	-12	42°	26°
59	Tmp	150	0.854	13:22:02.6	13:22:08.8	0	6s	+6	36°	26°
60	Tmp	155	1.579	13:23:30.2	13:23:33.6	0	3s	+3	22°	26°
61	Tmp	157	1.766	13:23:51.8	13:23:52.8	0	1s	+1	10°	26°
62	Tmp	159	2.216	13:24:54.8	13:24:43.5	0	11s	-11	41°	26°
63	Tmp	161	2.906	13:26:17.5	13:26:18.8	0	1s	+1	13°	26°
64	Tmp	163	3.209	13:26:54.6	13:26:51.1	0	4s	-4	34°	26°
65	Tmp	165	3.658	13:27:45.0	13:27:38.5	0	7s	-7	37°	26°
66	Tmp	165	4.098	13:28:25.7	13:28:26.1	0	0s	0	5°	26°
67	Tmp	169	4.753	13:29:43.2	13:29:40.6	0	3s	-3	27°	26°
68	Tmp	170	4.982	13:30:04.4	13:29:59.8	0	5s	-5	31°	26°
69	Tmp	175	6.038	13:32:01.2	13:31:50.3	0	11s	-11	41°	26°
70	Tmp	175	6.412	13:32:42.0	13:32:34.8	0	7s	-7	41°	25°
71	Tmp	182	0.487	13:36:19.5	13:36:05.7	0	14s	-14	41°	25°
72	Tmp	185	0.853	13:37:17.9	13:37:09.7	0	8s	-8	35°	26°
73	Tmp	187	1.242	13:38:13.6	13:38:24.9	0	11s	+11	43°	26°
74	Tmp	189	1.515	13:38:55.8	13:38:59.8	0	4s	+4	32°	26°
75	Tmp	190	1.841	13:39:41.2	13:39:44.0	0	3s	+3	25°	26°
76	Tmp	192	2.080	13:40:19.1	13:40:20.3	0	1s	+1	9°	26°
77	Tmp	196	2.663	13:41:55.8	13:42:05.7	0	10s	+10	30°	26°
78	Tmp	199	3.567	13:43:38.9	13:43:45.1	0	6s	+6	25°	26°
79	Tmp	200	4.453	13:45:00.1	13:44:57.4	0	3s	-3	24°	25°
80	Tmp	203	4.998	13:46:01.1	13:46:01.1	0	0s	0	2°	25°

Num	99	Pen	0	PCZ	6	Total PP	496	Col. Final	25°
-----	----	-----	---	-----	---	----------	-----	------------	-----





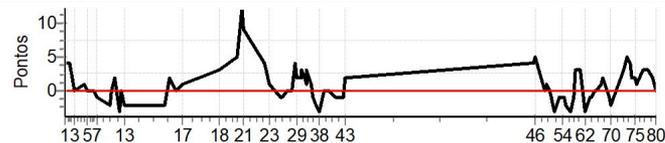
SALVADOR - BA - Mitsubishi MotorSports 2023

Performance Individual

PC	Tp	Trc	DistPC	Ideal	Passagem	Pen	Erro	Pontos	NoPC	AtePC
N u m	101	101 / Wellington Silva Melo / Eno Meireles Filho								
		Cat / NL / Largada		LIGHT / 101 / 10:11:00						
		Salvador-BA				TRITON SPORT HPE AT 2.4 DIESEL				
PC	Tp	Trc	DistPC	Ideal	Passagem	Pen	Erro	Pontos	NoPC	AtePC
1	Tmp	2	0.217	10:51:28.9	10:51:33.3	0	4s	[+4]	23°	18°
2	Tmp	5	0.963	10:53:02.2	10:53:06.6	0	4s	[+4]	30°	32°
3	Tmp	7	1.734	10:54:31.6	10:54:31.7	0	0s	0	4°	20°
4	Tmp	12	2.764	10:57:10.8	10:57:11.8	0	1s	+1	8°	17°
5	Tmp	14	3.244	10:58:20.3	10:58:20.6	0	0s	0	3°	12°
6	Tmp	16	3.966	11:00:05.0	11:00:05.0	0	0s	0	2°	7°
7	Tmp	18	4.281	11:00:53.5	11:00:53.0	0	1s	-1	7°	6°
8	Tmp	21	0.235	11:04:43.1	11:04:41.6	0	2s	-2	11°	7°
9	Tmp	21	0.582	11:05:17.8	11:05:17.8	0	0s	0	6°	5°
10	Tmp	25	1.107	11:06:12.7	11:06:15.0	0	2s	+2	19°	7°
11	Tmp	28	1.842	11:07:43.1	11:07:40.1	0	3s	-3	29°	7°
12	Tmp	30	2.073	11:08:14.6	11:08:15.0	0	0s	0	4°	7°
13	Tmp	34	2.567	11:09:24.4	11:09:22.4	0	2s	-2	19°	7°
14	Tmp	38	0.156	11:21:23.0	11:21:20.7	0	2s	-2	20°	7°
15	Tmp	38	0.786	11:22:38.6	11:22:40.5	0	2s	+2	17°	7°
16	Tmp	41	1.717	11:24:39.1	11:24:39.1	0	0s	0	5°	7°
17	Tmp	43	2.587	11:26:25.2	11:26:26.2	0	1s	+1	7°	7°
18	Tmp	45	0.304	11:37:32.8	11:37:35.6	0	3s	+3	28°	8°
19	Tmp	50	1.496	11:42:45.2	11:42:50.6	0	5s	[+12]	26°	8°
20	Tmp	52	1.919	11:44:15.3	11:44:27.3	0	12s	[+12]	36°	9°
21	Tmp	53	2.144	11:44:47.0	11:44:56.3	0	9s	[+9]	35°	10°
22	Tmp	57	0.541	11:51:20.1	11:51:24.1	0	4s	[+4]	27°	11°
23	Tmp	59	1.174	11:52:39.3	11:52:40.6	0	1s	+1	17°	11°
24	Tmp	65	2.453	11:55:53.2	11:55:51.9	0	1s	-1	7°	11°
25	Tmp	66	2.685	11:56:31.0	11:56:30.1	0	1s	-1	8°	11°
26	Tmp	69	3.056	11:57:37.6	11:57:38.0	0	0s	0	3°	10°
27	Tmp	71	3.495	11:59:06.8	11:59:06.9	0	0s	0	2°	8°
28	Tmp	73	3.987	12:00:23.3	12:00:27.3	0	4s	+4	21°	8°
29	Tmp	74	4.168	12:00:45.1	12:00:47.2	0	2s	+2	16°	8°
30	Tmp	77	4.548	12:01:58.7	12:02:01.1	0	2s	+2	11°	8°
31	Tmp	79	4.708	12:02:18.9	12:02:22.3	0	3s	+3	13°	8°
32	Tmp	81	4.896	12:02:56.4	12:02:58.4	0	2s	+2	9°	7°
33	Tmp	83	5.053	12:03:29.0	12:03:30.4	0	1s	+1	5°	7°
34	Tmp	83	5.190	12:03:49.5	12:03:52.6	0	3s	+3	14°	7°
35	Tmp	84	5.702	12:05:15.1	12:05:16.5	0	1s	+1	7°	7°
36	Tmp	85	5.858	12:05:43.8	12:05:42.5	0	1s	-1	6°	7°
37	Tmp	88	6.144	12:06:36.7	12:06:35.0	0	2s	-2	11°	7°
38	Tmp	91	6.398	12:07:25.0	12:07:22.1	0	3s	-3	16°	6°
39	Tmp	93	7.064	12:08:46.1	12:08:46.1	0	0s	0	4°	6°
40	Tmp	96	7.692	12:10:19.5	12:10:19.8	0	0s	0	2°	6°
41	Tmp	103	8.434	12:12:19.7	12:12:19.0	0	1s	-1	7°	6°
42	Tmp	111	9.126	12:14:54.3	12:14:53.3	0	1s	-1	3°	6°
43	Tmp	112	9.264	12:15:13.9	12:15:15.9	0	2s	+2	10°	6°
44	Tmp	118	0.839	13:09:52.0	13:09:55.6	0	4s	+4	25°	6°
45	Tmp	120	1.694	13:11:29.9	13:11:33.9	0	4s	+4	24°	6°
46	Tmp	122	1.963	13:12:02.9	13:12:07.5	0	5s	[+5]	29°	6°
47	Tmp	128	2.652	13:14:35.2	13:14:34.8	0	0s	0	2°	6°
48	Tmp	129	2.965	13:15:09.5	13:15:10.3	0	1s	+1	8°	6°
49	Tmp	132	3.477	13:16:12.5	13:16:12.2	0	0s	0	2°	6°
50	Tmp	134	3.736	13:16:43.8	13:16:43.2	0	1s	-1	5°	6°
51	Tmp	136	3.965	13:17:17.3	13:17:15.8	0	2s	-2	16°	5°
52	Tmp	137	4.163	13:17:44.9	13:17:41.5	0	3s	-3	12°	5°

PC	Tp	Trc	DistPC	Ideal	Passagem	Pen	Erro	Pontos	NoPC	AtePC
53	Tmp	142	4.786	13:19:23.4	13:19:22.4	0	1s	-1	7°	5°
54	Tmp	142	5.053	13:19:55.4	13:19:54.8	0	1s	-1	8°	5°
55	Tmp	143	5.309	13:20:28.0	13:20:26.9	0	1s	-1	7°	5°
56	Tmp	143	5.545	13:20:59.5	13:20:57.3	0	2s	-2	14°	5°
57	Tmp	146	0.116	13:22:33.9	13:22:31.1	0	3s	-3	14°	5°
58	Tmp	147	0.619	13:23:35.6	13:23:35.0	0	1s	-1	10°	5°
59	Tmp	150	0.854	13:24:02.6	13:24:05.5	0	3s	+3	23°	5°
60	Tmp	155	1.579	13:25:30.2	13:25:33.5	0	3s	+3	20°	5°
61	Tmp	157	1.766	13:25:51.8	13:25:52.9	0	1s	+1	8°	5°
62	Tmp	159	2.216	13:26:54.8	13:26:51.5	0	3s	-3	21°	5°
63	Tmp	161	2.906	13:28:17.5	13:28:16.3	0	1s	-1	12°	5°
64	Tmp	163	3.209	13:28:54.6	13:28:53.7	0	1s	-1	11°	5°
65	Tmp	165	3.658	13:29:45.0	13:29:45.4	0	0s	0	3°	5°
66	Tmp	165	4.098	13:30:25.7	13:30:26.1	0	0s	0	4°	5°
67	Tmp	169	4.753	13:31:43.2	13:31:44.0	0	1s	+1	11°	5°
68	Tmp	170	4.982	13:32:04.4	13:32:06.3	0	2s	+2	16°	5°
69	Tmp	175	6.038	13:34:01.2	13:34:00.5	0	1s	-1	8°	5°
70	Tmp	175	6.412	13:34:42.0	13:34:40.0	0	2s	-2	17°	5°
71	Tmp	182	0.487	13:38:19.5	13:38:22.6	0	3s	+3	13°	5°
72	Tmp	185	0.853	13:39:17.9	13:39:23.3	0	5s	[+5]	27°	5°
73	Tmp	187	1.242	13:40:13.6	13:40:18.0	0	4s	+4	17°	5°
74	Tmp	189	1.515	13:40:55.8	13:40:57.9	0	2s	+2	19°	5°
75	Tmp	190	1.841	13:41:41.2	13:41:42.7	0	2s	+2	14°	5°
76	Tmp	192	2.080	13:42:19.1	13:42:20.3	0	1s	+1	8°	5°
77	Tmp	196	2.663	13:43:55.8	13:43:58.5	0	3s	+3	15°	5°
78	Tmp	199	3.567	13:45:38.9	13:45:41.8	0	3s	+3	12°	5°
79	Tmp	200	4.453	13:47:00.1	13:47:02.1	0	2s	+2	14°	5°
80	Tmp	203	4.998	13:48:01.1	13:48:00.9	0	0s	0	1°	5°

Num	101	Pen	0	PCZ	15	Total PP	112	Col. Final	5°
-----	-----	-----	---	-----	----	----------	-----	------------	----





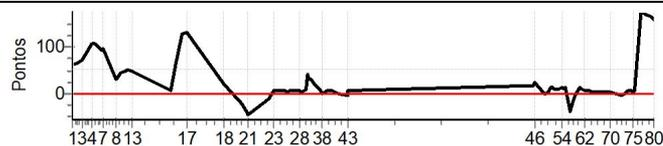
SALVADOR - BA - Mitsubishi MotorSports 2023

Performance Individual

PC	Tp	Trc	DistPC	Ideal	Passagem	Pen	Erro	Pontos	NoPC	AtePC
N u m	102	102 / Antonio Barreto da Silva / Marco Antonio								
		Cat / NL / Largada		LIGHT / 102 / 10:12:00						
		Salvador-BA				L200 TRITON SPORT 4X4				
PC	Tp	Trc	DistPC	Ideal	Passagem	Pen	Erro	Pontos	NoPC	AtePC
1	Tmp	2	0.217	10:52:28.9	10:53:30.5	0	1m02s	+62	67°	57°
2	Tmp	5	0.963	10:54:02.2	10:55:06.7	0	1m05s	+65	63°	67°
3	Tmp	7	1.734	10:55:31.6	10:56:42.8	0	1m11s	+71	63°	65°
4	Tmp	12	2.764	10:58:10.8	10:59:57.3	0	1m47s	[+107]	59°	62°
5	Tmp	14	3.244	10:59:20.3	11:01:07.9	0	1m48s	[+108]	58°	62°
6	Tmp	16	3.966	11:01:05.0	11:02:37.6	0	1m33s	+93	55°	61°
7	Tmp	18	4.281	11:01:53.5	11:03:31.0	0	1m38s	+98	56°	60°
8	Tmp	21	0.235	11:05:43.1	11:06:13.1	0	30s	+30	45°	59°
9	Tmp	21	0.582	11:06:17.8	11:06:52.2	0	34s	+34	47°	57°
10	Tmp	25	1.107	11:07:12.7	11:07:56.1	0	43s	+43	47°	56°
11	Tmp	28	1.842	11:08:43.1	11:09:29.0	0	46s	+46	49°	55°
12	Tmp	30	2.073	11:09:14.6	11:10:04.2	0	50s	+50	51°	54°
13	Tmp	34	2.567	11:10:24.4	11:11:11.3	0	47s	+47	51°	54°
14	Tmp	38	0.156	11:22:23.0	11:22:30.0	0	7s	+7	29°	53°
15	Tmp	38	0.786	11:23:38.6	11:24:40.0	0	1m01s	+61	57°	53°
16	Tmp	41	1.717	11:25:39.1	11:27:48.0	0	2m09s	[+129]	63°	54°
17	Tmp	43	2.587	11:27:25.2	11:29:35.0	0	2m10s	[+130]	61°	55°
18	Tmp	45	0.304	11:38:32.8	11:38:50.9	0	18s	+18	50°	54°
19	Tmp	50	1.496	11:43:45.2	11:43:24.5	0	21s	-21	46°	54°
20	Tmp	52	1.919	11:45:15.3	11:44:36.2	0	39s	-39	54°	54°
21	Tmp	53	2.144	11:45:47.0	11:44:59.6	0	47s	-47	57°	54°
22	Tmp	57	0.541	11:52:20.1	11:52:09.0	0	11s	-11	39°	54°
23	Tmp	59	1.174	11:53:39.3	11:53:43.8	0	5s	+5	34°	54°
24	Tmp	65	2.453	11:56:53.2	11:56:58.1	0	5s	+5	31°	53°
25	Tmp	66	2.685	11:57:31.0	11:57:33.4	0	2s	+2	18°	51°
26	Tmp	69	3.056	11:58:37.6	11:58:41.4	0	4s	+4	28°	50°
27	Tmp	71	3.495	12:00:06.8	12:00:10.8	0	4s	+4	26°	50°
28	Tmp	73	3.987	12:01:23.3	12:01:27.7	0	4s	+4	20°	50°
29	Tmp	74	4.168	12:01:45.1	12:01:48.3	0	3s	+3	20°	50°
30	Tmp	77	4.548	12:02:58.7	12:03:05.0	0	6s	+6	28°	50°
31	Tmp	79	4.708	12:03:18.9	12:03:27.5	0	9s	+9	32°	50°
32	Tmp	81	4.896	12:03:56.4	12:04:36.8	0	40s	+40	38°	48°
33	Tmp	83	5.053	12:04:29.0	12:04:58.4	0	29s	+29	35°	48°
34	Tmp	83	5.190	12:04:49.5	12:05:18.0	0	29s	+29	37°	47°
35	Tmp	84	5.702	12:06:15.1	12:06:30.2	0	15s	+15	28°	46°
36	Tmp	85	5.858	12:06:43.8	12:06:56.8	0	13s	+13	26°	43°
37	Tmp	88	6.144	12:07:36.7	12:07:43.3	0	7s	+7	25°	43°
38	Tmp	91	6.398	12:08:25.0	12:08:22.9	0	2s	-2	15°	43°
39	Tmp	93	7.064	12:09:46.1	12:09:52.5	0	6s	+6	31°	41°
40	Tmp	96	7.692	12:11:19.5	12:11:25.0	0	6s	+6	28°	41°
41	Tmp	103	8.434	12:13:19.7	12:13:18.3	0	1s	-1	6°	41°
42	Tmp	111	9.126	12:15:54.3	12:15:49.2	0	5s	-5	18°	41°
43	Tmp	112	9.264	12:16:13.9	12:16:20.0	0	6s	+6	23°	40°
44	Tmp	118	0.839	13:10:52.0	13:11:07.0	0	15s	+15	44°	41°
45	Tmp	120	1.694	13:12:29.9	13:12:46.1	0	16s	+16	43°	41°
46	Tmp	122	1.963	13:13:02.9	13:13:25.9	0	23s	+23	45°	40°
47	Tmp	128	2.652	13:15:35.2	13:15:34.9	0	0s	0	1°	40°
48	Tmp	129	2.965	13:16:09.5	13:16:06.5	0	3s	-3	18°	38°
49	Tmp	132	3.477	13:17:12.5	13:17:19.9	0	7s	+7	26°	39°
50	Tmp	134	3.736	13:17:43.8	13:17:56.3	0	13s	+13	35°	37°
51	Tmp	136	3.965	13:18:17.3	13:18:29.6	0	12s	+12	33°	37°
52	Tmp	137	4.163	13:18:44.9	13:18:54.8	0	10s	+10	29°	37°

PC	Tp	Trc	DistPC	Ideal	Passagem	Pen	Erro	Pontos	NoPC	AtePC
53	Tmp	142	4.786	13:20:23.4	13:20:32.5	0	9s	+9	32°	34°
54	Tmp	142	5.053	13:20:55.4	13:21:05.9	0	11s	+11	32°	33°
55	Tmp	143	5.309	13:21:28.0	13:21:38.3	0	10s	+10	31°	33°
56	Tmp	143	5.545	13:21:59.5	13:22:10.4	0	11s	+11	30°	33°
57	Tmp	146	0.116	13:23:33.9	13:22:54.1	0	40s	-40	43°	33°
58	Tmp	147	0.619	13:24:35.6	13:24:22.0	0	14s	-14	43°	33°
59	Tmp	150	0.854	13:25:02.6	13:24:56.8	0	6s	-6	35°	33°
60	Tmp	155	1.579	13:26:30.2	13:26:41.6	0	11s	+11	39°	33°
61	Tmp	157	1.766	13:26:51.8	13:27:00.9	0	9s	+9	37°	33°
62	Tmp	159	2.216	13:27:54.8	13:28:02.0	0	7s	+7	37°	32°
63	Tmp	161	2.906	13:29:17.5	13:29:22.0	0	5s	+5	33°	32°
64	Tmp	163	3.209	13:29:54.6	13:29:58.0	0	3s	+3	30°	32°
65	Tmp	165	3.658	13:30:45.0	13:30:46.6	0	2s	+2	16°	32°
66	Tmp	165	4.098	13:31:25.7	13:31:29.0	0	3s	+3	23°	32°
67	Tmp	169	4.753	13:32:43.2	13:32:44.5	0	1s	+1	10°	32°
68	Tmp	170	4.982	13:33:04.4	13:33:06.8	0	2s	+2	15°	32°
69	Tmp	175	6.038	13:35:01.2	13:35:02.1	0	1s	+1	7°	32°
70	Tmp	175	6.412	13:35:42.0	13:35:43.2	0	1s	+1	7°	32°
71	Tmp	182	0.487	13:39:19.5	13:39:14.8	0	5s	-5	27°	32°
72	Tmp	185	0.853	13:40:17.9	13:40:18.3	0	0s	0	1°	32°
73	Tmp	187	1.242	13:41:13.6	13:41:19.5	0	6s	+6	30°	32°
74	Tmp	189	1.515	13:41:55.8	13:42:00.9	0	5s	+5	37°	32°
75	Tmp	190	1.841	13:42:41.2	13:42:44.0	0	3s	+3	24°	32°
76	Tmp	192	2.080	13:43:19.1	13:43:24.3	0	5s	+5	31°	32°
77	Tmp	196	2.663	13:44:55.8	13:47:53.2	0	2m57s	[+177]	59°	32°
78	Tmp	199	3.567	13:46:38.9	13:49:28.5	0	2m50s	[+170]	59°	32°
79	Tmp	200	4.453	13:48:00.1	13:50:47.3	0	2m47s	[+167]	60°	32°
80	Tmp	203	4.998	13:49:01.1	13:51:41.7	0	2m41s	[+161]	60°	33°

Num	102	Pen	0	PCZ	2	Total PP	1313	Col. Final	33°
-----	-----	-----	---	-----	---	----------	------	------------	-----





SALVADOR - BA - Mitsubishi MotorSports 2023

Performance Individual

PC	Tp	Trc	DistPC	Ideal	Passagem	Pen	Erro	Pontos	NoPC	AtePC	PC	Tp	Trc	DistPC	Ideal	Passagem	Pen	Erro	Pontos	NoPC	AtePC										
N u m	103	103 / Valdir Moreira Junior / Emanuela do Nascimento																													
		Cat / NL / Largada		LIGHT / 103 / 10:13:00																											
		Salvador-BA									Triton Sport HPEs																				
PC	Tp	Trc	DistPC	Ideal	Passagem	Pen	Erro	Pontos	NoPC	AtePC	PC	Tp	Trc	DistPC	Ideal	Passagem	Pen	Erro	Pontos	NoPC	AtePC										
1	Tmp	2	0.217	10:53:28.9	10:53:34.3	0	5s	+5	28 °	22 °	53	Tmp	142	4.786	13:21:23.4	13:21:29.3	0	6s	+6	24 °	39 °										
2	Tmp	5	0.963	10:55:02.2	10:55:08.6	0	6s	+6	37 °	36 °	54	Tmp	142	5.053	13:21:55.4	13:21:59.8	0	4s	+4	24 °	38 °										
3	Tmp	7	1.734	10:56:31.6	10:56:45.0	0	13s	+13	43 °	36 °	55	Tmp	143	5.309	13:22:28.0	13:22:32.3	0	4s	+4	23 °	37 °										
4	Tmp	12	2.764	10:59:10.8	10:59:14.2	0	3s	+3	21 °	33 °	56	Tmp	143	5.545	13:22:59.5	13:23:05.3	0	6s	+6	25 °	36 °										
5	Tmp	14	3.244	11:00:20.3	11:00:32.9	0	13s	+13	34 °	33 °	57	Tmp	146	0.116	13:24:33.9	13:23:39.5	0	54s	-54	48 °	36 °										
6	Tmp	16	3.966	11:02:05.0	11:02:24.4	0	19s	+19	35 °	33 °	58	Tmp	147	0.619	13:25:35.6	13:25:12.1	0	24s	-24	47 °	36 °										
7	Tmp	18	4.281	11:02:53.5	11:03:27.7	0	34s	+34	39 °	32 °	59	Tmp	150	0.854	13:26:02.6	13:26:01.3	0	1s	-1	12 °	36 °										
8	Tmp	21	0.235	11:06:43.1	11:06:49.2	0	6s	+6	27 °	31 °	60	Tmp	155	1.579	13:27:30.2	13:27:35.0	0	5s	+5	30 °	36 °										
9	Tmp	21	0.582	11:07:17.8	11:07:17.5	0	0s	0	5 °	29 °	61	Tmp	157	1.766	13:27:51.8	13:27:54.6	0	3s	+3	22 °	36 °										
10	Tmp	25	1.107	11:08:12.7	11:08:11.8	0	1s	-1	13 °	28 °	62	Tmp	159	2.216	13:28:54.8	13:29:01.1	0	6s	+6	36 °	36 °										
11	Tmp	28	1.842	11:09:43.1	11:09:45.5	0	2s	+2	20 °	29 °	63	Tmp	161	2.906	13:30:17.5	13:30:19.5	0	2s	+2	22 °	36 °										
12	Tmp	30	2.073	11:10:14.6	11:10:21.6	0	7s	+7	35 °	30 °	64	Tmp	163	3.209	13:30:54.6	13:31:00.9	0	6s	+6	37 °	36 °										
13	Tmp	34	2.567	11:11:24.4	11:11:28.6	0	4s	+4	31 °	30 °	65	Tmp	165	3.658	13:31:45.0	13:31:50.4	0	5s	+5	28 °	36 °										
14	Tmp	38	0.156	11:23:23.0	11:23:31.4	0	8s	+8	33 °	29 °	66	Tmp	165	4.098	13:32:25.7	13:32:22.2	0	4s	-4	28 °	36 °										
15	Tmp	38	0.786	11:24:38.6	11:24:49.4	0	11s	+11	41 °	29 °	67	Tmp	169	4.753	13:33:43.2	13:33:44.1	0	1s	+1	9 °	36 °										
16	Tmp	41	1.717	11:26:39.1	11:26:54.2	0	15s	+15	46 °	30 °	68	Tmp	170	4.982	13:34:04.4	13:34:07.8	0	3s	+3	23 °	36 °										
17	Tmp	43	2.587	11:28:25.2	11:28:42.1	0	17s	+17	46 °	30 °	69	Tmp	175	6.038	13:36:01.2	13:36:07.5	0	6s	+6	35 °	36 °										
18	Tmp	45	0.304	11:39:32.8	11:39:31.3	0	2s	-2	20 °	30 °	70	Tmp	175	6.412	13:36:42.0	13:36:38.9	0	3s	-3	28 °	35 °										
19	Tmp	50	1.496	11:44:45.2	11:44:37.1	0	8s	-8	34 °	30 °	71	Tmp	182	0.487	13:40:19.5	13:39:52.5	0	27s	-27	47 °	35 °										
20	Tmp	52	1.919	11:46:15.3	11:45:57.5	0	18s	-18	42 °	30 °	72	Tmp	185	0.853	13:41:17.9	13:41:20.0	0	2s	+2	8 °	34 °										
21	Tmp	53	2.144	11:46:47.0	11:46:28.8	0	18s	-18	44 °	33 °	73	Tmp	187	1.242	13:42:13.6	13:42:13.7	0	0s	0	2 °	34 °										
22	Tmp	57	0.541	11:53:20.1	11:53:27.4	0	7s	+7	32 °	32 °	74	Tmp	189	1.515	13:42:55.8	13:42:55.8	0	0s	0	2 °	34 °										
23	Tmp	59	1.174	11:54:39.3	11:54:40.7	0	1s	+1	16 °	32 °	75	Tmp	190	1.841	13:43:41.2	13:43:37.1	0	4s	-4	31 °	34 °										
24	Tmp	65	2.453	11:57:53.2	11:57:35.1	0	18s	-18	48 °	32 °	76	Tmp	192	2.080	13:44:19.1	13:44:13.6	0	6s	-6	36 °	34 °										
25	Tmp	66	2.685	11:58:31.0	11:58:07.1	0	24s	-24	53 °	34 °	77	Tmp	196	2.663	13:45:55.8	13:45:57.4	0	2s	+2	11 °	34 °										
26	Tmp	69	3.056	11:59:37.6	11:59:10.1	0	28s	-28	53 °	36 °	78	Tmp	199	3.567	13:47:38.9	13:47:47.8	0	9s	+9	31 °	34 °										
27	Tmp	71	3.495	12:01:06.8	12:00:34.3	0	33s	-33	51 °	37 °	79	Tmp	200	4.453	13:49:00.1	13:49:02.2	0	2s	+2	13 °	34 °										
28	Tmp	73	3.987	12:02:23.3	12:03:57.0	0	1m34s	[+94]	58 °	38 °	80	Tmp	203	4.998	13:50:01.1	13:50:09.3	0	8s	+8	38 °	34 °										
29	Tmp	74	4.168	12:02:45.1	12:04:10.4	0	1m25s	[+85]	57 °	38 °	<table border="1"> <tr> <td>Num</td><td>103</td><td>Pen</td><td>0</td><td>PCZ</td><td>4</td><td>Total PP</td><td>1368</td><td>Col. Final</td><td>34°</td> </tr> </table>											Num	103	Pen	0	PCZ	4	Total PP	1368	Col. Final	34°
Num	103	Pen	0	PCZ	4	Total PP	1368	Col. Final	34°																						
30	Tmp	77	4.548	12:03:58.7	12:05:02.5	0	1m04s	[+64]	57 °	36 °																					
31	Tmp	79	4.708	12:04:18.9	12:05:21.7	0	1m03s	[+63]	54 °	37 °																					
32	Tmp	81	4.896	12:04:56.4	12:05:58.8	0	1m02s	[+62]	45 °	37 °																					
33	Tmp	83	5.053	12:05:29.0	12:06:31.8	0	1m03s	[+63]	45 °	39 °																					
34	Tmp	83	5.190	12:05:49.5	12:06:52.2	0	1m03s	[+63]	45 °	40 °																					
35	Tmp	84	5.702	12:07:15.1	12:08:21.5	0	1m06s	[+66]	40 °	40 °																					
36	Tmp	85	5.858	12:07:43.8	--:--:--	0	--:--:--	+600	64 °	46 °																					
37	Tmp	88	6.144	12:08:36.7	12:09:16.5	0	40s	+40	37 °	46 °																					
38	Tmp	91	6.398	12:09:25.0	12:09:49.3	0	24s	+24	37 °	44 °																					
39	Tmp	93	7.064	12:10:46.1	12:10:50.5	0	4s	+4	29 °	44 °																					
40	Tmp	96	7.692	12:12:19.5	12:12:11.8	0	8s	-8	32 °	44 °																					
41	Tmp	103	8.434	12:14:19.7	12:13:59.8	0	20s	-20	35 °	44 °																					
42	Tmp	111	9.126	12:16:54.3	12:16:05.5	0	49s	-49	48 °	43 °																					
43	Tmp	112	9.264	12:17:13.9	12:16:34.2	0	40s	-40	44 °	43 °																					
44	Tmp	118	0.839	13:11:52.0	13:11:42.9	0	9s	-9	36 °	42 °																					
45	Tmp	120	1.694	13:13:29.9	13:13:39.3	0	9s	+9	40 °	42 °																					
46	Tmp	122	1.963	13:14:02.9	13:14:14.6	0	12s	+12	38 °	42 °																					
47	Tmp	128	2.652	13:16:35.2	13:16:27.7	0	8s	-8	27 °	42 °																					
48	Tmp	129	2.965	13:17:09.5	13:17:09.2	0	0s	0	2 °	42 °																					
49	Tmp	132	3.477	13:18:12.5	13:18:25.8	0	13s	+13	36 °	40 °																					
50	Tmp	134	3.736	13:18:43.8	13:18:49.5	0	6s	+6	24 °	40 °																					
51	Tmp	136	3.965	13:19:17.3	13:19:16.6	0	1s	-1	10 °	40 °																					
52	Tmp	137	4.163	13:19:44.9	13:19:45.7	0	1s	+1	3 °	40 °																					





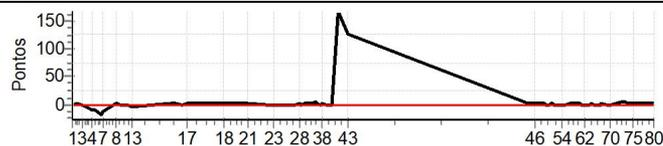
SALVADOR - BA - Mitsubishi MotorSports 2023

Performance Individual

PC	Tp	Trc	DistPC	Ideal	Passagem	Pen	Erro	Pontos	NoPC	AtePC
N u m	104	104 / Leilanne de Mattos Mello / Leopoldo Gurjão Machado								
		Cat / NL / Largada		LIGHT / 104 / 10:14:00						
		Salvador-BA				Pajero GLS-B				
PC	Tp	Trc	DistPC	Ideal	Passagem	Pen	Erro	Pontos	NoPC	AtePC
1	Tmp	2	0.217	10:54:28.9	10:54:28.1	0	1s	-1	7°	62°
2	Tmp	5	0.963	10:56:02.2	10:56:03.5	0	1s	+1	11°	11°
3	Tmp	7	1.734	10:57:31.6	10:57:32.0	0	0s	0	3°	4°
4	Tmp	12	2.764	11:00:10.8	11:00:03.2	0	8s	-8	32°	25°
5	Tmp	14	3.244	11:01:20.3	11:01:11.6	0	9s	-9	28°	26°
6	Tmp	16	3.966	11:03:05.0	11:02:46.7	0	18s	-18	34°	30°
7	Tmp	18	4.281	11:03:53.5	11:03:41.9	0	12s	-12	35°	31°
8	Tmp	21	0.235	11:07:43.1	11:07:43.8	0	1s	+1	6°	28°
9	Tmp	21	0.582	11:08:17.8	11:08:18.4	0	1s	+1	16°	27°
10	Tmp	25	1.107	11:09:12.7	11:09:13.1	0	0s	0	2°	26°
11	Tmp	28	1.842	11:10:43.1	11:10:43.1	0	0s	0	1°	28°
12	Tmp	30	2.073	11:11:14.6	11:11:14.1	0	1s	-1	9°	27°
13	Tmp	34	2.567	11:12:24.4	11:12:21.3	0	3s	-3	24°	27°
14	Tmp	38	0.156	11:24:23.0	11:24:24.2	0	1s	+1	8°	24°
15	Tmp	38	0.786	11:25:38.6	11:25:39.6	0	1s	+1	8°	24°
16	Tmp	41	1.717	11:27:39.1	11:27:39.3	0	0s	0	4°	21°
17	Tmp	43	2.587	11:29:25.2	11:29:28.6	0	3s	[+3]	24°	21°
18	Tmp	45	0.304	11:40:32.8	11:40:36.2	0	3s	[+3]	27°	21°
19	Tmp	50	1.496	11:45:45.2	11:45:48.5	0	3s	+3	15°	18°
20	Tmp	52	1.919	11:47:15.3	11:47:16.1	0	1s	+1	7°	18°
21	Tmp	53	2.144	11:47:47.0	11:47:50.1	0	3s	+3	20°	20°
22	Tmp	57	0.541	11:54:20.1	11:54:20.2	0	0s	0	2°	19°
23	Tmp	59	1.174	11:55:39.3	11:55:38.5	0	1s	-1	15°	18°
24	Tmp	65	2.453	11:58:53.2	11:58:52.2	0	1s	-1	6°	18°
25	Tmp	66	2.685	11:59:31.0	11:59:31.1	0	0s	0	2°	18°
26	Tmp	69	3.056	12:00:37.6	12:00:37.4	0	0s	0	2°	18°
27	Tmp	71	3.495	12:02:06.8	12:02:06.2	0	1s	-1	7°	18°
28	Tmp	73	3.987	12:03:23.3	12:03:26.2	0	3s	+3	15°	16°
29	Tmp	74	4.168	12:03:45.1	12:03:44.7	0	0s	0	1°	14°
30	Tmp	77	4.548	12:04:58.7	12:05:00.8	0	2s	+2	10°	14°
31	Tmp	79	4.708	12:05:18.9	12:05:20.0	0	1s	+1	5°	15°
32	Tmp	81	4.896	12:05:56.4	12:05:57.3	0	1s	+1	4°	14°
33	Tmp	83	5.053	12:06:29.0	12:06:30.2	0	1s	+1	4°	13°
34	Tmp	83	5.190	12:06:49.5	12:06:50.7	0	1s	+1	5°	13°
35	Tmp	84	5.702	12:08:15.1	12:08:19.4	0	4s	[+4]	16°	14°
36	Tmp	85	5.858	12:08:43.8	12:08:45.2	0	1s	+1	5°	14°
37	Tmp	88	6.144	12:09:36.7	12:09:34.4	0	2s	-2	10°	13°
38	Tmp	91	6.398	12:10:25.0	12:10:26.6	0	2s	+2	14°	12°
39	Tmp	93	7.064	12:11:46.1	12:11:46.5	0	0s	0	3°	12°
40	Tmp	96	7.692	12:13:19.5	12:13:18.8	0	1s	-1	12°	11°
41	Tmp	103	8.434	12:15:19.7	12:18:06.1	0	2m46s	[+166]	57°	12°
42	Tmp	111	9.126	12:17:54.3	12:19:59.3	0	2m05s	[+125]	56°	12°
43	Tmp	112	9.264	12:18:13.9	12:20:20.3	0	2m06s	[+126]	56°	12°
44	Tmp	118	0.839	13:12:52.0	13:12:55.3	0	3s	+3	17°	12°
45	Tmp	120	1.694	13:14:29.9	13:14:32.0	0	2s	+2	14°	12°
46	Tmp	122	1.963	13:15:02.9	13:15:04.2	0	1s	+1	6°	12°
47	Tmp	128	2.652	13:17:35.2	13:17:37.6	0	2s	+2	6°	11°
48	Tmp	129	2.965	13:18:09.5	13:18:09.7	0	0s	0	1°	11°
49	Tmp	132	3.477	13:19:12.5	13:19:12.1	0	0s	0	1°	11°
50	Tmp	134	3.736	13:19:43.8	13:19:44.4	0	1s	+1	4°	11°
51	Tmp	136	3.965	13:20:17.3	13:20:18.1	0	1s	+1	9°	11°
52	Tmp	137	4.163	13:20:44.9	13:20:42.9	0	2s	-2	7°	11°

PC	Tp	Trc	DistPC	Ideal	Passagem	Pen	Erro	Pontos	NoPC	AtePC
53	Tmp	142	4.786	13:22:23.4	13:22:21.8	0	2s	-2	10°	10°
54	Tmp	142	5.053	13:22:55.4	13:22:54.6	0	1s	-1	7°	10°
55	Tmp	143	5.309	13:23:28.0	13:23:28.4	0	0s	0	2°	10°
56	Tmp	143	5.545	13:23:59.5	13:23:59.6	0	0s	0	2°	9°
57	Tmp	146	0.116	13:25:33.9	13:25:37.2	0	3s	+3	13°	9°
58	Tmp	147	0.619	13:26:35.6	13:26:37.0	0	1s	+1	9°	8°
59	Tmp	150	0.854	13:27:02.6	13:27:03.7	0	1s	+1	11°	8°
60	Tmp	155	1.579	13:28:30.2	13:28:31.4	0	1s	+1	10°	8°
61	Tmp	157	1.766	13:28:51.8	13:28:52.2	0	0s	0	2°	8°
62	Tmp	159	2.216	13:29:54.8	13:29:54.5	0	0s	0	3°	7°
63	Tmp	161	2.906	13:31:17.5	13:31:17.9	0	0s	0	4°	7°
64	Tmp	163	3.209	13:31:54.6	13:31:55.6	0	1s	+1	10°	7°
65	Tmp	165	3.658	13:32:45.0	13:32:45.4	0	0s	0	2°	7°
66	Tmp	165	4.098	13:33:25.7	13:33:26.0	0	0s	0	3°	7°
67	Tmp	169	4.753	13:34:43.2	13:34:43.4	0	0s	0	3°	7°
68	Tmp	170	4.982	13:35:04.4	13:35:05.4	0	1s	+1	7°	7°
69	Tmp	175	6.038	13:37:01.2	13:37:01.5	0	0s	0	3°	7°
70	Tmp	175	6.412	13:37:42.0	13:37:41.6	0	0s	0	2°	7°
71	Tmp	182	0.487	13:41:19.5	13:41:23.6	0	4s	[+4]	20°	7°
72	Tmp	185	0.853	13:42:17.9	13:42:21.7	0	4s	[+4]	21°	7°
73	Tmp	187	1.242	13:43:13.6	13:43:16.5	0	3s	+3	11°	7°
74	Tmp	189	1.515	13:43:55.8	13:43:58.9	0	3s	+3	24°	7°
75	Tmp	190	1.841	13:44:41.2	13:44:43.6	0	2s	+2	13°	7°
76	Tmp	192	2.080	13:45:19.1	13:45:22.3	0	3s	+3	20°	8°
77	Tmp	196	2.663	13:46:55.8	13:46:57.4	0	2s	+2	10°	8°
78	Tmp	199	3.567	13:48:38.9	13:48:42.1	0	3s	+3	11°	8°
79	Tmp	200	4.453	13:50:00.1	13:50:01.3	0	1s	+1	7°	7°
80	Tmp	203	4.998	13:51:01.1	13:51:01.8	0	1s	+1	9°	7°

Num	104	Pen	0	PCZ	21	Total PP	123	Col. Final	7°
-----	-----	-----	---	-----	----	----------	-----	------------	----





SALVADOR - BA - Mitsubishi MotorSports 2023

Performance Individual

PC	Tp	Trc	DistPC	Ideal	Passagem	Pen	Erro	Pontos	NoPC	AtePC
N u m	105	105 / Danilo Gurjao Machado / Ana Beatriz Vilar Lessa								
		Cat / NL / Largada		LIGHT / 105 / 10:15:00						
		Salvador-BA				PAJERO HPE 3.2 D 3P 4X4 AT S				
PC	Tp	Trc	DistPC	Ideal	Passagem	Pen	Erro	Pontos	NoPC	AtePC
1	Tmp	2	0.217	10:55:28.9	10:55:29.3	0	0s	0	1°	1°
2	Tmp	5	0.963	10:57:02.2	10:57:02.4	0	0s	0	2°	1°
3	Tmp	7	1.734	10:58:31.6	10:58:31.9	0	0s	0	2°	1°
4	Tmp	12	2.764	11:01:10.8	11:01:08.8	0	2s	-2	17°	4°
5	Tmp	14	3.244	11:02:20.3	11:02:18.2	0	2s	-2	14°	7°
6	Tmp	16	3.966	11:04:05.0	11:04:00.6	0	4s	-4	23°	11°
7	Tmp	18	4.281	11:04:53.5	11:04:50.8	0	3s	-3	19°	14°
8	Tmp	21	0.235	11:08:43.1	11:08:44.3	0	1s	+1	5°	10°
9	Tmp	21	0.582	11:09:17.8	11:09:18.7	0	1s	+1	15°	9°
10	Tmp	25	1.107	11:10:12.7	11:10:15.1	0	2s	+2	18°	9°
11	Tmp	28	1.842	11:11:43.1	11:11:44.0	0	1s	+1	7°	9°
12	Tmp	30	2.073	11:12:14.6	11:12:15.7	0	1s	+1	8°	9°
13	Tmp	34	2.567	11:13:24.4	11:13:25.2	0	1s	+1	7°	9°
14	Tmp	38	0.156	11:25:23.0	11:25:24.1	0	1s	+1	7°	9°
15	Tmp	38	0.786	11:26:38.6	11:26:39.2	0	1s	+1	7°	8°
16	Tmp	41	1.717	11:28:39.1	11:28:39.5	0	0s	0	3°	8°
17	Tmp	43	2.587	11:30:25.2	11:30:25.6	0	0s	0	3°	8°
18	Tmp	45	0.304	11:41:32.8	11:41:34.6	0	2s	+2	19°	7°
19	Tmp	50	1.496	11:46:45.2	11:46:45.4	0	0s	0	1°	7°
20	Tmp	52	1.919	11:48:15.3	11:48:15.2	0	0s	0	2°	5°
21	Tmp	53	2.144	11:48:47.0	11:48:46.8	0	0s	0	1°	5°
22	Tmp	57	0.541	11:55:20.1	11:55:20.3	0	0s	0	1°	4°
23	Tmp	59	1.174	11:56:39.3	11:56:39.4	0	0s	0	1°	4°
24	Tmp	65	2.453	11:59:53.2	11:59:52.6	0	1s	-1	5°	3°
25	Tmp	66	2.685	12:00:31.0	12:00:31.0	0	0s	0	1°	2°
26	Tmp	69	3.056	12:01:37.6	12:01:36.3	0	1s	-1	8°	2°
27	Tmp	71	3.495	12:03:06.8	12:03:09.5	0	3s	[+3]	20°	2°
28	Tmp	73	3.987	12:04:23.3	12:04:24.4	0	1s	+1	4°	2°
29	Tmp	74	4.168	12:04:45.1	12:04:44.1	0	1s	-1	8°	2°
30	Tmp	77	4.548	12:05:58.7	12:06:00.2	0	2s	+2	9°	2°
31	Tmp	79	4.708	12:06:18.9	12:06:17.5	0	1s	-1	4°	2°
32	Tmp	81	4.896	12:06:56.4	12:06:56.6	0	0s	0	1°	2°
33	Tmp	83	5.053	12:07:29.0	12:07:29.8	0	1s	+1	3°	2°
34	Tmp	83	5.190	12:07:49.5	12:07:49.5	0	0s	0	1°	1°
35	Tmp	84	5.702	12:09:15.1	12:09:14.9	0	0s	0	1°	1°
36	Tmp	85	5.858	12:09:43.8	12:09:42.7	0	1s	-1	4°	1°
37	Tmp	88	6.144	12:10:36.7	12:10:36.3	0	0s	0	1°	1°
38	Tmp	91	6.398	12:11:25.0	12:11:24.7	0	0s	0	2°	1°
39	Tmp	93	7.064	12:12:46.1	12:12:45.5	0	1s	-1	10°	1°
40	Tmp	96	7.692	12:14:19.5	12:14:19.6	0	0s	0	1°	1°
41	Tmp	103	8.434	12:16:19.7	12:16:19.6	0	0s	0	1°	1°
42	Tmp	111	9.126	12:18:54.3	12:18:54.7	0	0s	0	1°	1°
43	Tmp	112	9.264	12:19:13.9	12:19:14.7	0	1s	+1	3°	1°
44	Tmp	118	0.839	13:13:52.0	13:13:53.3	0	1s	+1	5°	1°
45	Tmp	120	1.694	13:15:29.9	13:15:30.7	0	1s	+1	3°	1°
46	Tmp	122	1.963	13:16:02.9	13:16:03.6	0	1s	+1	5°	1°
47	Tmp	128	2.652	13:18:35.2	13:18:38.1	0	3s	+3	12°	1°
48	Tmp	129	2.965	13:19:09.5	13:19:11.9	0	2s	+2	13°	1°
49	Tmp	132	3.477	13:20:12.5	13:20:14.6	0	2s	+2	11°	1°
50	Tmp	134	3.736	13:20:43.8	13:20:44.9	0	1s	+1	3°	1°
51	Tmp	136	3.965	13:21:17.3	13:21:18.6	0	1s	+1	8°	1°
52	Tmp	137	4.163	13:21:44.9	13:21:47.8	0	3s	+3	11°	1°

PC	Tp	Trc	DistPC	Ideal	Passagem	Pen	Erro	Pontos	NoPC	AtePC
53	Tmp	142	4.786	13:23:23.4	13:23:23.6	0	0s	0	2°	1°
54	Tmp	142	5.053	13:23:55.4	13:23:56.1	0	1s	+1	6°	1°
55	Tmp	143	5.309	13:24:28.0	13:24:28.2	0	0s	0	1°	1°
56	Tmp	143	5.545	13:24:59.5	13:24:59.5	0	0s	0	1°	1°
57	Tmp	146	0.116	13:26:33.9	13:26:34.7	0	1s	+1	5°	1°
58	Tmp	147	0.619	13:27:35.6	13:27:36.9	0	1s	+1	8°	1°
59	Tmp	150	0.854	13:28:02.6	13:28:03.0	0	0s	0	1°	1°
60	Tmp	155	1.579	13:29:30.2	13:29:30.5	0	0s	0	3°	1°
61	Tmp	157	1.766	13:29:51.8	13:29:52.4	0	1s	+1	7°	1°
62	Tmp	159	2.216	13:30:54.8	13:30:54.8	0	0s	0	2°	1°
63	Tmp	161	2.906	13:32:17.5	13:32:17.2	0	0s	0	3°	1°
64	Tmp	163	3.209	13:32:54.6	13:32:56.0	0	1s	+1	9°	1°
65	Tmp	165	3.658	13:33:45.0	13:33:45.2	0	0s	0	1°	1°
66	Tmp	165	4.098	13:34:25.7	13:34:25.7	0	0s	0	2°	1°
67	Tmp	169	4.753	13:35:43.2	13:35:43.3	0	0s	0	2°	1°
68	Tmp	170	4.982	13:36:04.4	13:36:04.2	0	0s	0	2°	1°
69	Tmp	175	6.038	13:38:01.2	13:37:59.6	0	2s	-2	23°	1°
70	Tmp	175	6.412	13:38:42.0	13:38:40.3	0	2s	-2	16°	1°
71	Tmp	182	0.487	13:42:19.5	13:42:19.9	0	0s	0	1°	1°
72	Tmp	185	0.853	13:43:17.9	13:43:42.2	0	24s	[+24]	48°	1°
73	Tmp	187	1.242	13:44:13.6	13:44:41.0	0	27s	[+27]	50°	1°
74	Tmp	189	1.515	13:44:55.8	13:45:14.9	0	19s	[+19]	47°	1°
75	Tmp	190	1.841	13:45:41.2	13:45:43.2	0	2s	+2	12°	1°
76	Tmp	192	2.080	13:46:19.1	13:46:23.2	0	4s	[+4]	28°	1°
77	Tmp	196	2.663	13:47:55.8	13:47:56.7	0	1s	+1	4°	1°
78	Tmp	199	3.567	13:49:38.9	13:50:11.1	0	32s	[+32]	40°	1°
79	Tmp	200	4.453	13:51:00.1	13:51:40.8	0	41s	[+41]	45°	1°
80	Tmp	203	4.998	13:52:01.1	13:52:22.2	0	21s	[+21]	42°	1°

Num	105	Pen	0	PCZ	31	Total PP	60	Col. Final	1°
-----	-----	-----	---	-----	----	----------	----	------------	----





SALVADOR - BA - Mitsubishi MotorSports 2023

Performance Individual

PC	Tp	Trc	DistPC	Ideal	Passagem	Pen	Erro	Pontos	NoPC	AtePC	PC	Tp	Trc	DistPC	Ideal	Passagem	Pen	Erro	Pontos	NoPC	AtePC			
N	106	106 / Ulisses Souza Araujo / Daniele Nascimento dos Santos										53	Tmp	142	4.786	13:24:23.4	13:17:29.9	0	6m54s	-414	65°	70°		
u		Cat / NL / Largada		LIGHT / 106 / 10:16:00										54	Tmp	142	5.053	13:24:55.4	13:17:57.7	0	6m58s	-418	65°	70°
m	70°	Salvador-BA					L200 TRITON HPE					55	Tmp	143	5.309	13:25:28.0	13:18:30.0	0	6m58s	-418	64°	70°		
PC	Tp	Trc	DistPC	Ideal	Passagem	Pen	Erro	Pontos	NoPC	AtePC	PC	Tp	Trc	DistPC	Ideal	Passagem	Pen	Erro	Pontos	NoPC	AtePC			
1	Tmp	2	0.217	10:56:28.9	--:--:--	0		+600	71°	71°	56	Tmp	143	5.545	13:25:59.5	13:19:08.8	0	6m51s	-411	64°	70°			
2	Tmp	5	0.963	10:58:02.2	--:--:--	0		+600	71°	71°	57	Tmp	146	0.116	13:27:33.9	13:20:53.1	0	6m41s	-401	63°	70°			
3	Tmp	7	1.734	10:59:31.6	--:--:--	0		+600	71°	71°	58	Tmp	147	0.619	13:28:35.6	13:21:28.6	0	7m07s	-427	64°	70°			
4	Tmp	12	2.764	11:02:10.8	--:--:--	0		+600	70°	71°	59	Tmp	150	0.854	13:29:02.6	13:22:26.1	0	6m37s	-397	63°	70°			
5	Tmp	14	3.244	11:03:20.3	--:--:--	0		+600	70°	71°	60	Tmp	155	1.579	13:30:30.2	13:23:41.4	0	6m49s	-409	64°	70°			
6	Tmp	16	3.966	11:05:05.0	--:--:--	0		+600	70°	71°	61	Tmp	157	1.766	13:30:51.8	13:23:59.6	0	6m52s	-412	64°	70°			
7	Tmp	18	4.281	11:05:53.5	--:--:--	0		+600	70°	71°	62	Tmp	159	2.216	13:31:54.8	13:24:50.0	0	7m05s	-425	64°	70°			
8	Tmp	21	0.235	11:09:43.1	--:--:--	0		+600	71°	71°	63	Tmp	161	2.906	13:33:17.5	13:26:25.3	0	6m52s	-412	64°	70°			
9	Tmp	21	0.582	11:10:17.8	--:--:--	0		+600	71°	71°	64	Tmp	163	3.209	13:33:54.6	13:26:56.0	0	6m59s	-419	64°	70°			
10	Tmp	25	1.107	11:11:12.7	--:--:--	0		+600	71°	71°	65	Tmp	165	3.658	13:34:45.0	13:27:44.1	0	7m01s	-421	63°	70°			
11	Tmp	28	1.842	11:12:43.1	--:--:--	0		+600	70°	71°	66	Tmp	165	4.098	13:35:25.7	13:28:30.9	0	6m55s	-415	63°	70°			
12	Tmp	30	2.073	11:13:14.6	--:--:--	0		+600	70°	71°	67	Tmp	169	4.753	13:36:43.2	13:29:49.5	0	6m54s	-414	63°	70°			
13	Tmp	34	2.567	11:14:24.4	--:--:--	0		+600	70°	71°	68	Tmp	170	4.982	13:37:04.4	13:30:07.9	0	6m57s	-417	63°	70°			
14	Tmp	38	0.156	11:26:23.0	--:--:--	0		+600	72°	72°	69	Tmp	175	6.038	13:39:01.2	13:31:54.5	0	7m07s	-427	64°	70°			
15	Tmp	38	0.786	11:27:38.6	--:--:--	0		+600	72°	72°	70	Tmp	175	6.412	13:39:42.0	13:32:37.9	0	7m04s	-424	64°	70°			
16	Tmp	41	1.717	11:29:39.1	--:--:--	0		+600	72°	72°	71	Tmp	182	0.487	13:43:19.5	13:36:16.2	0	7m03s	-423	64°	70°			
17	Tmp	43	2.587	11:31:25.2	--:--:--	0		+600	72°	72°	72	Tmp	185	0.853	13:44:17.9	13:37:20.0	0	6m58s	-418	64°	70°			
18	Tmp	45	0.304	11:42:32.8	--:--:--	0		+600	72°	72°	73	Tmp	187	1.242	13:45:13.6	13:38:30.6	0	6m43s	-403	64°	70°			
19	Tmp	50	1.496	11:47:45.2	--:--:--	0		+600	72°	72°	74	Tmp	189	1.515	13:45:55.8	13:39:11.9	0	6m44s	-404	64°	70°			
20	Tmp	52	1.919	11:49:15.3	--:--:--	0		+600	72°	72°	75	Tmp	190	1.841	13:46:41.2	13:39:50.9	0	6m50s	-410	64°	70°			
21	Tmp	53	2.144	11:49:47.0	--:--:--	0		+600	72°	72°	76	Tmp	192	2.080	13:47:19.1	13:40:31.4	0	6m48s	-408	64°	70°			
22	Tmp	57	0.541	11:56:20.1	11:51:37.3	0	4m43s	-283	66°	72°	77	Tmp	196	2.663	13:48:55.8	13:42:11.2	0	6m45s	-405	64°	70°			
23	Tmp	59	1.174	11:57:39.3	11:52:52.8	0	4m47s	-287	65°	72°	78	Tmp	199	3.567	13:50:38.9	13:43:52.5	0	6m46s	-406	63°	70°			
24	Tmp	65	2.453	12:00:53.2	11:56:03.1	0	4m50s	-290	64°	72°	79	Tmp	200	4.453	13:52:00.1	13:45:02.4	0	6m58s	-418	63°	70°			
25	Tmp	66	2.685	12:01:31.0	11:56:43.8	0	4m47s	-287	64°	72°	80	Tmp	203	4.998	13:53:01.1	13:46:05.4	0	6m56s	-416	63°	70°			
26	Tmp	69	3.056	12:02:37.6	11:57:55.1	0	4m43s	-283	63°	71°	Num 106 Pen 0 PCZ 0 Total PP 35020 Col. Final 70°													
27	Tmp	71	3.495	12:04:06.8	11:59:18.1	0	4m49s	-289	61°	71°														
28	Tmp	73	3.987	12:05:23.3	12:00:34.8	0	4m49s	-289	61°	71°														
29	Tmp	74	4.168	12:05:45.1	12:00:51.2	0	4m54s	-294	62°	71°														
30	Tmp	77	4.548	12:06:58.7	12:02:03.6	0	4m55s	-295	62°	71°														
31	Tmp	79	4.708	12:07:18.9	12:02:25.4	0	4m54s	-294	62°	71°														
32	Tmp	81	4.896	12:07:56.4	12:03:22.3	0	4m34s	-274	61°	71°														
33	Tmp	83	5.053	12:08:29.0	12:03:45.6	0	4m43s	-283	61°	71°														
34	Tmp	83	5.190	12:08:49.5	12:04:03.2	0	4m46s	-286	61°	71°														
35	Tmp	84	5.702	12:10:15.1	12:05:20.5	0	4m55s	-295	58°	71°														
36	Tmp	85	5.858	12:10:43.8	12:05:47.7	0	4m56s	-296	58°	71°														
37	Tmp	88	6.144	12:11:36.7	12:06:38.5	0	4m58s	-298	59°	71°														
38	Tmp	91	6.398	12:12:25.0	12:07:26.5	0	4m59s	-299	58°	71°														
39	Tmp	93	7.064	12:13:46.1	12:08:49.9	0	4m56s	-296	58°	71°														
40	Tmp	96	7.692	12:15:19.5	12:10:21.1	0	4m58s	-298	59°	71°														
41	Tmp	103	8.434	12:17:19.7	12:12:24.2	0	4m56s	-296	59°	69°														
42	Tmp	111	9.126	12:19:54.3	12:14:59.4	0	4m55s	-295	59°	69°														
43	Tmp	112	9.264	12:20:13.9	12:15:27.6	0	4m46s	-286	59°	69°														
44	Tmp	118	0.839	13:14:52.0	13:05:30.7	0	9m21s	-561	65°	69°														
45	Tmp	120	1.694	13:16:29.9	13:07:06.7	0	9m23s	-563	65°	70°														
46	Tmp	122	1.963	13:17:02.9	13:07:34.3	0	9m29s	-569	65°	70°														
47	Tmp	128	2.652	13:19:35.2	13:10:13.4	0	9m22s	-562	63°	70°														
48	Tmp	129	2.965	13:20:09.5	13:10:51.7	0	9m18s	-558	63°	70°														
49	Tmp	132	3.477	13:21:12.5	13:14:25.8	0	6m47s	-407	63°	70°														
50	Tmp	134	3.736	13:21:43.8	13:14:56.4	0	6m47s	-407	64°	70°														
51	Tmp	136	3.965	13:22:17.3	13:15:30.2	0	6m47s	-407	65°	70°														
52	Tmp	137	4.163	13:22:44.9	13:16:03.5	0	6m41s	-401	65°	70°														





SALVADOR - BA - Mitsubishi MotorSports 2023

Performance Individual

PC	Tp	Trc	DistPC	Ideal	Passagem	Pen	Erro	Pontos	NoPC	AtePC
N u m	107	107 / Elinaldo Ferreira / Caique Almeida Santana								
		Cat / NL / Largada		LIGHT / 107 / 10:17:00						
		Lauro de Freitas-ba				PAJERO SPORT FLEX				
PC	Tp	Trc	DistPC	Ideal	Passagem	Pen	Erro	Pontos	NoPC	AtePC
1	Tmp	2	0.217	10:57:28.9	11:11:58.3	0	14m29s	[+600]	70°	60°
2	Tmp	5	0.963	10:59:02.2	11:23:12.4	0	24m10s	[+600]	70°	70°
3	Tmp	7	1.734	11:00:31.6	11:24:33.7	0	24m02s	[+600]	70°	70°
4	Tmp	12	2.764	11:03:10.8	--:--:--	0		+600	69°	70°
5	Tmp	14	3.244	11:04:20.3	--:--:--	0		+600	69°	70°
6	Tmp	16	3.966	11:06:05.0	--:--:--	0		+600	69°	70°
7	Tmp	18	4.281	11:06:53.5	--:--:--	0		+600	69°	70°
8	Tmp	21	0.235	11:10:43.1	11:28:20.3	0	17m37s	[+600]	70°	70°
9	Tmp	21	0.582	11:11:17.8	11:28:57.1	0	17m39s	[+600]	70°	70°
10	Tmp	25	1.107	11:12:12.7	11:29:50.0	0	17m37s	[+600]	70°	70°
11	Tmp	28	1.842	11:13:43.1	11:31:09.9	0	17m27s	[+600]	69°	70°
12	Tmp	30	2.073	11:14:14.6	11:31:41.6	0	17m27s	[+600]	69°	70°
13	Tmp	34	2.567	11:15:24.4	11:32:28.8	0	17m04s	+600	69°	70°
14	Tmp	38	0.156	11:27:23.0	11:42:46.6	0	15m24s	+600	71°	70°
15	Tmp	38	0.786	11:28:38.6	11:44:03.8	0	15m25s	+600	71°	71°
16	Tmp	41	1.717	11:30:39.1	11:46:05.0	0	15m26s	+600	71°	71°
17	Tmp	43	2.587	11:32:25.2	11:48:10.2	0	15m45s	+600	71°	71°
18	Tmp	45	0.304	11:43:32.8	--:--:--	0		+600	71°	71°
19	Tmp	50	1.496	11:48:45.2	--:--:--	0		+600	71°	71°
20	Tmp	52	1.919	11:50:15.3	--:--:--	0		+600	71°	71°
21	Tmp	53	2.144	11:50:47.0	--:--:--	0		+600	71°	71°
22	Tmp	57	0.541	11:57:20.1	--:--:--	0		+600	71°	71°
23	Tmp	59	1.174	11:58:39.3	--:--:--	0		+600	71°	71°
24	Tmp	65	2.453	12:01:53.2	--:--:--	0		+600	71°	71°
25	Tmp	66	2.685	12:02:31.0	--:--:--	0		+600	71°	71°
26	Tmp	69	3.056	12:03:37.6	--:--:--	0		+600	71°	72°
27	Tmp	71	3.495	12:05:06.8	--:--:--	0		+600	70°	72°
28	Tmp	73	3.987	12:06:23.3	--:--:--	0		+600	70°	72°
29	Tmp	74	4.168	12:06:45.1	--:--:--	0		+600	70°	72°
30	Tmp	77	4.548	12:07:58.7	--:--:--	0		+600	69°	72°
31	Tmp	79	4.708	12:08:18.9	--:--:--	0		+600	69°	72°
32	Tmp	81	4.896	12:08:56.4	--:--:--	0		+600	67°	72°
33	Tmp	83	5.053	12:09:29.0	--:--:--	0		+600	67°	72°
34	Tmp	83	5.190	12:09:49.5	--:--:--	0		+600	67°	72°
35	Tmp	84	5.702	12:11:15.1	--:--:--	0		+600	64°	72°
36	Tmp	85	5.858	12:11:43.8	--:--:--	0		+600	63°	72°
37	Tmp	88	6.144	12:12:36.7	--:--:--	0		+600	64°	72°
38	Tmp	91	6.398	12:13:25.0	--:--:--	0		+600	64°	72°
39	Tmp	93	7.064	12:14:46.1	--:--:--	0		+600	64°	72°
40	Tmp	96	7.692	12:16:19.5	--:--:--	0		+600	64°	72°
41	Tmp	103	8.434	12:18:19.7	--:--:--	0		+600	64°	72°
42	Tmp	111	9.126	12:20:54.3	--:--:--	0		+600	65°	72°
43	Tmp	112	9.264	12:21:13.9	--:--:--	0		+600	65°	72°
44	Tmp	118	0.839	13:15:52.0	12:05:36.0	0	01h10m	-600	67°	72°
45	Tmp	120	1.694	13:17:29.9	12:08:17.8	0	01h09m	-600	67°	72°
46	Tmp	122	1.963	13:18:02.9	12:08:51.6	0	01h09m	-600	67°	72°
47	Tmp	128	2.652	13:20:35.2	12:12:08.3	0	01h08m	-600	65°	72°
48	Tmp	129	2.965	13:21:09.5	12:12:34.6	0	01h08m	-600	65°	72°
49	Tmp	132	3.477	13:22:12.5	12:17:10.8	0	01h05m	-600	66°	72°
50	Tmp	134	3.736	13:22:43.8	12:17:42.3	0	01h05m	-600	67°	72°
51	Tmp	136	3.965	13:23:17.3	12:18:10.9	0	01h05m	-600	67°	72°
52	Tmp	137	4.163	13:23:44.9	12:18:35.6	0	01h05m	-600	67°	72°

PC	Tp	Trc	DistPC	Ideal	Passagem	Pen	Erro	Pontos	NoPC	AtePC
53	Tmp	142	4.786	13:25:23.4	12:20:17.6	0	01h05m	-600	67°	72°
54	Tmp	142	5.053	13:25:55.4	12:20:51.9	0	01h05m	-600	67°	72°
55	Tmp	143	5.309	13:26:28.0	12:21:24.9	0	01h05m	-600	67°	72°
56	Tmp	143	5.545	13:26:59.5	12:21:53.0	0	01h05m	-600	67°	72°
57	Tmp	146	0.116	13:28:33.9	12:22:33.0	0	01h06m	-600	66°	72°
58	Tmp	147	0.619	13:29:35.6	12:24:41.7	0	01h04m	-600	66°	72°
59	Tmp	150	0.854	13:30:02.6	12:25:07.0	0	01h04m	-600	66°	72°
60	Tmp	155	1.579	13:31:30.2	12:26:38.6	0	01h04m	-600	66°	72°
61	Tmp	157	1.766	13:31:51.8	12:26:57.9	0	01h04m	-600	66°	72°
62	Tmp	159	2.216	13:32:54.8	12:27:57.7	0	01h04m	-600	66°	72°
63	Tmp	161	2.906	13:34:17.5	12:29:22.3	0	01h04m	-600	66°	72°
64	Tmp	163	3.209	13:34:54.6	12:30:00.0	0	01h04m	-600	66°	72°
65	Tmp	165	3.658	13:35:45.0	12:30:54.1	0	01h04m	-600	66°	72°
66	Tmp	165	4.098	13:36:25.7	12:31:31.7	0	01h04m	-600	66°	72°
67	Tmp	169	4.753	13:37:43.2	12:32:51.2	0	01h04m	-600	66°	72°
68	Tmp	170	4.982	13:38:04.4	12:33:12.4	0	01h04m	-600	66°	72°
69	Tmp	175	6.038	13:40:01.2	12:35:06.5	0	01h04m	-600	66°	72°
70	Tmp	175	6.412	13:40:42.0	12:35:45.9	0	01h04m	-600	66°	72°
71	Tmp	182	0.487	13:44:19.5	12:39:36.7	0	01h04m	-600	66°	72°
72	Tmp	185	0.853	13:45:17.9	12:40:25.2	0	01h04m	-600	66°	72°
73	Tmp	187	1.242	13:46:13.6	12:41:20.9	0	01h04m	-600	66°	72°
74	Tmp	189	1.515	13:46:55.8	12:42:01.8	0	01h04m	-600	66°	72°
75	Tmp	190	1.841	13:47:41.2	12:42:47.4	0	01h04m	-600	66°	72°
76	Tmp	192	2.080	13:48:19.1	12:43:26.5	0	01h04m	-600	66°	72°
77	Tmp	196	2.663	13:49:55.8	12:45:04.6	0	01h04m	-600	66°	72°
78	Tmp	199	3.567	13:51:38.9	12:47:04.4	0	01h04m	-600	66°	72°
79	Tmp	200	4.453	13:53:00.1	12:48:16.1	0	01h04m	-600	66°	72°
80	Tmp	203	4.998	13:54:01.1	12:49:07.0	0	01h04m	-600	66°	72°

Num	107	Pen	0	PCZ	0	Total PP	43200	Col. Final	NC
-----	-----	-----	---	-----	---	----------	-------	------------	----





SALVADOR - BA - Mitsubishi MotorSports 2023

Performance Individual

PC	Tp	Trc	DistPC	Ideal	Passagem	Pen	Erro	Pontos	NoPC	AtePC	PC	Tp	Trc	DistPC	Ideal	Passagem	Pen	Erro	Pontos	NoPC	AtePC	
N	u	108	108 / Francisco Barretto Chaves / Gustavo Oliveira																			
			Cat / NL / Largada		LIGHT / 120 / 10:30:00																	
			m		54°		Salvador-BA									PAJERO DAKAR 3.2L D A/T						
PC	Tp	Trc	DistPC	Ideal	Passagem	Pen	Erro	Pontos	NoPC	AtePC	PC	Tp	Trc	DistPC	Ideal	Passagem	Pen	Erro	Pontos	NoPC	AtePC	
1	Tmp	2	0.217	11:10:28.9	11:10:32.0	0	3s	+3	15°	12°	53	Tmp	142	4.786	13:38:23.4	13:40:44.8	0	2m21s	+141	57°	35°	
2	Tmp	5	0.963	11:12:02.2	11:12:07.8	0	6s	+6	36°	28°	54	Tmp	142	5.053	13:38:55.4	13:41:16.8	0	2m21s	+141	57°	35°	
3	Tmp	7	1.734	11:13:31.6	11:13:19.1	0	13s	-13	42°	41°	55	Tmp	143	5.309	13:39:28.0	13:41:49.3	0	2m21s	+141	57°	35°	
4	Tmp	12	2.764	11:16:10.8	11:15:44.1	0	27s	-27	42°	47°	56	Tmp	143	5.545	13:39:59.5	13:42:21.1	0	2m22s	+142	57°	37°	
5	Tmp	14	3.244	11:17:20.3	11:16:55.0	0	25s	-25	39°	43°	57	Tmp	146	0.116	13:41:33.9	13:43:15.8	0	1m42s	+102	56°	38°	
6	Tmp	16	3.966	11:19:05.0	11:18:42.7	0	22s	-22	36°	40°	58	Tmp	147	0.619	13:42:35.6	13:44:01.6	0	1m26s	+86	55°	39°	
7	Tmp	18	4.281	11:19:53.5	11:19:27.8	0	26s	-26	38°	39°	59	Tmp	150	0.854	13:43:02.6	13:44:23.4	0	1m21s	+81	55°	39°	
8	Tmp	21	0.235	11:23:43.1	11:23:25.8	0	17s	-17	42°	37°	60	Tmp	155	1.579	13:44:30.2	13:45:33.2	0	1m03s	+63	54°	39°	
9	Tmp	21	0.582	11:24:17.8	11:23:59.5	0	18s	-18	43°	38°	61	Tmp	157	1.766	13:44:51.8	13:45:50.9	0	59s	+59	54°	39°	
10	Tmp	25	1.107	11:25:12.7	11:25:08.6	0	4s	-4	30°	37°	62	Tmp	159	2.216	13:45:54.8	13:46:35.3	0	41s	+41	50°	39°	
11	Tmp	28	1.842	11:26:43.1	11:26:29.9	0	13s	-13	42°	39°	63	Tmp	161	2.906	13:47:17.5	13:47:37.0	0	20s	+20	46°	39°	
12	Tmp	30	2.073	11:27:14.6	11:27:10.9	0	4s	-4	26°	38°	64	Tmp	163	3.209	13:47:54.6	13:47:58.5	0	4s	+4	32°	39°	
13	Tmp	34	2.567	11:28:24.4	11:28:20.1	0	4s	-4	30°	37°	65	Tmp	165	3.658	13:48:45.0	14:06:17.7	0	17m33s	[+600]	65°	39°	
14	Tmp	38	0.156	11:40:23.0	11:40:26.7	0	4s	+4	27°	36°	66	Tmp	165	4.098	13:49:25.7	14:06:53.2	0	17m28s	[+600]	65°	40°	
15	Tmp	38	0.786	11:41:38.6	11:41:52.5	0	14s	+14	45°	36°	67	Tmp	169	4.753	13:50:43.2	14:07:45.9	0	17m03s	[+600]	65°	40°	
16	Tmp	41	1.717	11:43:39.1	11:43:37.0	0	2s	-2	20°	36°	68	Tmp	170	4.982	13:51:04.4	14:08:04.1	0	17m00s	[+600]	65°	41°	
17	Tmp	43	2.587	11:45:25.2	11:45:26.1	0	1s	+1	6°	36°	69	Tmp	175	6.038	13:53:01.2	14:09:52.3	0	16m51s	[+600]	65°	43°	
18	Tmp	45	0.304	11:56:32.8	11:56:36.2	0	3s	+3	25°	36°	70	Tmp	175	6.412	13:53:42.0	14:10:19.0	0	16m37s	[+600]	65°	43°	
19	Tmp	50	1.496	12:01:45.2	12:01:44.6	0	1s	-1	5°	36°	71	Tmp	182	0.487	13:57:19.5	14:12:10.8	0	14m51s	[+600]	65°	44°	
20	Tmp	52	1.919	12:03:15.3	12:03:15.3	0	0s	0	1°	35°	72	Tmp	185	0.853	13:58:17.9	14:13:07.9	0	14m50s	[+600]	65°	45°	
21	Tmp	53	2.144	12:03:47.0	12:03:44.2	0	3s	-3	18°	35°	73	Tmp	187	1.242	13:59:13.6	14:13:54.9	0	14m41s	+600	65°	46°	
22	Tmp	57	0.541	12:10:20.1	12:10:22.2	0	2s	+2	22°	35°	74	Tmp	189	1.515	13:59:55.8	14:14:27.3	0	14m32s	+600	65°	49°	
23	Tmp	59	1.174	12:11:39.3	12:11:36.7	0	3s	-3	27°	35°	75	Tmp	190	1.841	14:00:41.2	14:15:00.2	0	14m19s	+600	65°	50°	
24	Tmp	65	2.453	12:14:53.2	12:14:46.8	0	6s	-6	37°	35°	76	Tmp	192	2.080	14:01:19.1	14:15:28.2	0	14m09s	+600	65°	52°	
25	Tmp	66	2.685	12:15:31.0	12:15:28.3	0	3s	-3	26°	35°	77	Tmp	196	2.663	14:02:55.8	14:17:58.6	0	15m03s	+600	65°	52°	
26	Tmp	69	3.056	12:16:37.6	12:16:32.5	0	5s	-5	31°	34°	78	Tmp	199	3.567	14:04:38.9	14:19:29.7	0	14m51s	+600	65°	54°	
27	Tmp	71	3.495	12:18:06.8	12:18:02.3	0	5s	-5	29°	33°	79	Tmp	200	4.453	14:06:00.1	14:20:46.6	0	14m47s	+600	65°	54°	
28	Tmp	73	3.987	12:19:23.3	12:19:28.3	0	5s	+5	24°	32°	80	Tmp	203	4.998	14:07:01.1	14:21:43.8	0	14m43s	+600	65°	54°	
29	Tmp	74	4.168	12:19:45.1	12:19:49.0	0	4s	+4	27°	32°	Num 108 Pen 0 PCZ 4 Total PP 7751 Col. Final 54°											
30	Tmp	77	4.548	12:20:58.7	12:20:58.6	0	0s	0	1°	29°												
31	Tmp	79	4.708	12:21:18.9	12:21:21.2	0	2s	+2	8°	32°												
32	Tmp	81	4.896	12:21:56.4	12:22:21.3	0	25s	+25	30°	30°												
33	Tmp	83	5.053	12:22:29.0	12:22:43.5	0	15s	+15	29°	27°												
34	Tmp	83	5.190	12:22:49.5	12:23:10.8	0	21s	+21	29°	26°												
35	Tmp	84	5.702	12:24:15.1	12:24:28.4	0	13s	+13	26°	26°												
36	Tmp	85	5.858	12:24:43.8	12:25:00.2	0	16s	+16	29°	25°												
37	Tmp	88	6.144	12:25:36.7	12:25:53.0	0	16s	+16	33°	25°												
38	Tmp	91	6.398	12:26:25.0	12:26:24.6	0	0s	0	1°	22°												
39	Tmp	93	7.064	12:27:46.1	12:27:46.1	0	0s	0	1°	22°												
40	Tmp	96	7.692	12:29:19.5	12:29:18.3	0	1s	-1	10°	22°												
41	Tmp	103	8.434	12:31:19.7	12:31:15.6	0	4s	-4	23°	22°												
42	Tmp	111	9.126	12:33:54.3	12:33:34.6	0	20s	-20	37°	23°												
43	Tmp	112	9.264	12:34:13.9	12:33:58.0	0	16s	-16	35°	23°												
44	Tmp	118	0.839	13:28:52.0	13:32:36.9	0	3m45s	+225	61°	23°												
45	Tmp	120	1.694	13:30:29.9	13:33:57.0	0	3m27s	+207	60°	23°												
46	Tmp	122	1.963	13:31:02.9	13:34:26.2	0	3m23s	+203	60°	23°												
47	Tmp	128	2.652	13:33:35.2	13:36:15.5	0	2m40s	+160	56°	23°												
48	Tmp	129	2.965	13:34:09.5	13:36:46.2	0	2m37s	+157	56°	25°												
49	Tmp	132	3.477	13:35:12.5	13:37:40.8	0	2m28s	+148	59°	29°												
50	Tmp	134	3.736	13:35:43.8	13:38:10.5	0	2m27s	+147	59°	32°												
51	Tmp	136	3.965	13:36:17.3	13:38:42.1	0	2m25s	+145	58°	32°												
52	Tmp	137	4.163	13:36:44.9	13:39:11.3	0	2m26s	+146	58°	34°												





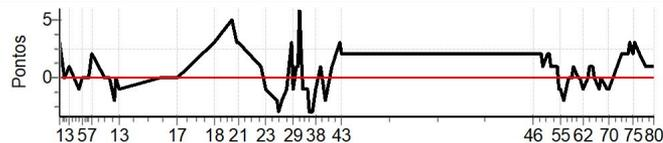
SALVADOR - BA - Mitsubishi MotorSports 2023

Performance Individual

PC	Tp	Trc	DistPC	Ideal	Passagem	Pen	Erro	Pontos	NoPC	AtePC
N u m	109	109 / Donald de Souza Santos / Thaisa Fonseca Rego Santos								
		Cat / NL / Largada		LIGHT / 118 / 10:28:00						
		Aracaju-SE				PAJERO TR4 4X4				
PC	Tp	Trc	DistPC	Ideal	Passagem	Pen	Erro	Pontos	NoPC	AtePC
1	Tmp	2	0.217	11:08:28.9	11:08:32.1	0	3s	[+3]	16°	13°
2	Tmp	5	0.963	11:10:02.2	11:10:02.6	0	0s	0	1°	6°
3	Tmp	7	1.734	11:11:31.6	11:11:33.0	0	1s	+1	9°	8°
4	Tmp	12	2.764	11:14:10.8	11:14:09.4	0	1s	-1	6°	7°
5	Tmp	14	3.244	11:15:20.3	11:15:20.7	0	0s	0	1°	5°
6	Tmp	16	3.966	11:17:05.0	11:17:05.4	0	0s	0	1°	5°
7	Tmp	18	4.281	11:17:53.5	11:17:55.0	0	2s	+2	15°	5°
8	Tmp	21	0.235	11:21:43.1	11:21:42.8	0	0s	0	1°	3°
9	Tmp	21	0.582	11:22:17.8	11:22:18.1	0	0s	0	1°	3°
10	Tmp	25	1.107	11:23:12.7	11:23:12.7	0	0s	0	1°	1°
11	Tmp	28	1.842	11:24:43.1	11:24:40.9	0	2s	-2	17°	2°
12	Tmp	30	2.073	11:25:14.6	11:25:14.8	0	0s	0	1°	2°
13	Tmp	34	2.567	11:26:24.4	11:26:23.3	0	1s	-1	5°	2°
14	Tmp	38	0.156	11:38:23.0	11:38:22.7	0	0s	0	1°	2°
15	Tmp	38	0.786	11:39:38.6	11:39:38.7	0	0s	0	1°	1°
16	Tmp	41	1.717	11:41:39.1	11:41:39.5	0	0s	0	1°	1°
17	Tmp	43	2.587	11:43:25.2	11:43:25.6	0	0s	0	1°	1°
18	Tmp	45	0.304	11:54:32.8	11:54:35.6	0	3s	[+3]	26°	1°
19	Tmp	50	1.496	11:59:45.2	11:59:50.5	0	5s	[+5]	25°	1°
20	Tmp	52	1.919	12:01:15.3	12:01:18.2	0	3s	[+3]	20°	1°
21	Tmp	53	2.144	12:01:47.0	12:01:50.1	0	3s	[+3]	19°	1°
22	Tmp	57	0.541	12:08:20.1	12:08:20.9	0	1s	+1	12°	2°
23	Tmp	59	1.174	12:09:39.3	12:09:38.5	0	1s	-1	13°	2°
24	Tmp	65	2.453	12:12:53.2	12:12:51.6	0	2s	-2	13°	2°
25	Tmp	66	2.685	12:13:31.0	12:13:27.6	0	3s	-3	27°	3°
26	Tmp	69	3.056	12:14:37.6	12:14:35.6	0	2s	-2	13°	3°
27	Tmp	71	3.495	12:16:06.8	12:16:05.5	0	1s	-1	6°	3°
28	Tmp	73	3.987	12:17:23.3	12:17:26.1	0	3s	[+3]	14°	3°
29	Tmp	74	4.168	12:17:45.1	12:17:44.1	0	1s	-1	6°	3°
30	Tmp	77	4.548	12:18:58.7	12:18:59.5	0	1s	+1	4°	3°
31	Tmp	79	4.708	12:19:18.9	12:19:19.9	0	1s	+1	3°	3°
32	Tmp	81	4.896	12:19:56.4	12:20:02.2	0	6s	[+6]	14°	3°
33	Tmp	83	5.053	12:20:29.0	12:20:30.6	0	2s	+2	7°	3°
34	Tmp	83	5.190	12:20:49.5	12:20:49.0	0	1s	-1	4°	3°
35	Tmp	84	5.702	12:22:15.1	12:22:14.4	0	1s	-1	6°	4°
36	Tmp	85	5.858	12:22:43.8	12:22:40.5	0	3s	-3	16°	4°
37	Tmp	88	6.144	12:23:36.7	12:23:33.5	0	3s	-3	17°	4°
38	Tmp	91	6.398	12:24:25.0	12:24:23.7	0	1s	-1	3°	4°
39	Tmp	93	7.064	12:25:46.1	12:25:46.8	0	1s	+1	8°	4°
40	Tmp	96	7.692	12:27:19.5	12:27:17.2	0	2s	-2	17°	4°
41	Tmp	103	8.434	12:29:19.7	12:29:20.6	0	1s	+1	5°	4°
42	Tmp	111	9.126	12:31:54.3	12:31:57.5	0	3s	[+3]	13°	5°
43	Tmp	112	9.264	12:32:13.9	12:32:16.0	0	2s	+2	9°	5°
44	Tmp	118	0.839	13:26:52.0	13:26:54.3	0	2s	+2	10°	5°
45	Tmp	120	1.694	13:28:29.9	13:28:32.3	0	2s	+2	12°	5°
46	Tmp	122	1.963	13:29:02.9	13:29:05.0	0	2s	+2	13°	5°
47	Tmp	128	2.652	13:31:35.2	13:31:37.1	0	2s	+2	4°	5°
48	Tmp	129	2.965	13:32:09.5	13:32:10.7	0	1s	+1	6°	4°
49	Tmp	132	3.477	13:33:12.5	13:33:14.5	0	2s	+2	8°	4°
50	Tmp	134	3.736	13:33:43.8	13:33:45.6	0	2s	+2	11°	4°
51	Tmp	136	3.965	13:34:17.3	13:34:18.2	0	1s	+1	6°	4°
52	Tmp	137	4.163	13:34:44.9	13:34:46.2	0	1s	+1	2°	4°

PC	Tp	Trc	DistPC	Ideal	Passagem	Pen	Erro	Pontos	NoPC	AtePC
53	Tmp	142	4.786	13:36:23.4	13:36:24.6	0	1s	+1	6°	4°
54	Tmp	142	5.053	13:36:55.4	13:36:54.9	0	1s	-1	4°	4°
55	Tmp	143	5.309	13:37:28.0	13:37:27.3	0	1s	-1	6°	4°
56	Tmp	143	5.545	13:37:59.5	13:37:57.9	0	2s	-2	12°	4°
57	Tmp	146	0.116	13:39:33.9	13:39:34.2	0	0s	0	1°	3°
58	Tmp	147	0.619	13:40:35.6	13:40:35.8	0	0s	0	1°	3°
59	Tmp	150	0.854	13:41:02.6	13:41:03.4	0	1s	+1	10°	3°
60	Tmp	155	1.579	13:42:30.2	13:42:30.5	0	0s	0	1°	3°
61	Tmp	157	1.766	13:42:51.8	13:42:52.0	0	0s	0	1°	3°
62	Tmp	159	2.216	13:43:54.8	13:43:53.8	0	1s	-1	7°	3°
63	Tmp	161	2.906	13:45:17.5	13:45:17.6	0	0s	0	1°	3°
64	Tmp	163	3.209	13:45:54.6	13:45:55.2	0	1s	+1	8°	3°
65	Tmp	165	3.658	13:46:45.0	13:46:46.1	0	1s	+1	7°	4°
66	Tmp	165	4.098	13:47:25.7	13:47:26.1	0	0s	0	1°	4°
67	Tmp	169	4.753	13:48:43.2	13:48:42.7	0	1s	-1	7°	4°
68	Tmp	170	4.982	13:49:04.4	13:49:04.6	0	0s	0	1°	4°
69	Tmp	175	6.038	13:51:01.2	13:51:00.2	0	1s	-1	6°	4°
70	Tmp	175	6.412	13:51:42.0	13:51:40.9	0	1s	-1	6°	4°
71	Tmp	182	0.487	13:55:19.5	13:55:21.8	0	2s	+2	8°	4°
72	Tmp	185	0.853	13:56:17.9	13:56:19.9	0	2s	+2	6°	4°
73	Tmp	187	1.242	13:57:13.6	13:57:15.9	0	2s	+2	7°	4°
74	Tmp	189	1.515	13:57:55.8	13:57:58.8	0	3s	+3	23°	4°
75	Tmp	190	1.841	13:58:41.2	13:58:43.4	0	2s	+2	11°	4°
76	Tmp	192	2.080	13:59:19.1	13:59:22.2	0	3s	+3	19°	4°
77	Tmp	196	2.663	14:00:55.8	14:00:58.1	0	2s	+2	9°	4°
78	Tmp	199	3.567	14:02:38.9	14:02:40.2	0	1s	+1	5°	4°
79	Tmp	200	4.453	14:04:00.1	14:04:01.5	0	1s	+1	6°	4°
80	Tmp	203	4.998	14:05:01.1	14:05:02.0	0	1s	+1	7°	4°

Num	109	Pen	0	PCZ	18	Total PP	83	Col. Final	4°
-----	-----	-----	---	-----	----	----------	----	------------	----



Lourival Roldan
Diretor de Prova

Marcos Aurélio Perdigão
Comissário Desportivo CBA

